

# TOWN OF CORTLANDT PLANNING BOARD

Steven Kessler Chairperson

Thomas A. Bianchi *Vice-Chairperson* 

David Douglas Nora Hildinger Kevin Kobasa Peter McKinley Jeff Rothfeder Town Hall, 1 Heady Street Cortlandt Manor, NY 10567 Main #: 914-734-1080 Fax #: 914-788-0294

Planning Staff email: chrisk@townofcortlandt.com

Town Supervisor Richard H. Becker, MD

Town Board

James F. Creighton Cristin Jacoby Robert Mayes Joyce C. White

You are invited to a Zoom webinar.

When: Apr 2, 2024 06:30 PM Eastern Time (US and Canada)

Topic: 2024 April 2 Planning Board Meeting

Please click the link below to join the webinar:

https://us02web.zoom.us/j/86798450180?pwd=cG5xM1ppcXJOdGNDU3JTUUh4RDhkZz09

Passcode: 687425 Or One tap mobile:

+16469313860,86798450180#, \*687425# US +19292056099,86798450180#, \*687425# US (New York)

Or Telephone:

Dial (for higher quality, dial a number based on your current location):

+1 646 931 3860 US +1 929 205 6099 US (New York) Webinar ID: 867 9845 0180

Passcode: 687425

WORK SESSION......APRIL 2, 2024 6:00 PM

1. Discuss April 2, 2024 Regular Planning Board Meeting Agenda.

- 1. PLEDGE TO THE FLAG
- 2. ROLL CALL
- 3. CHANGES TO THE AGENDA BY MAJORITY VOTE
- 4. ADOPTION OF THE MINUTES OF THE MEETING OF MARCH 5, 2024
- 5. <u>CORRESPONDENCE</u>

- PB 16-99 a. Letter dated February 7, 2024 from John Bevegna, P.G. transmitting the <u>Hollowbrook</u> Golf Club 2023 Annual Monitoring Report.
  - **b**. Transmittal from Planning Department of the proposed <u>Indian Brook Overlay Zone</u>.

# 6. <u>OLD BUSINESS</u>

Application of <u>Heike Schneider on behalf of 3120 Lexington, LLC</u> for Amended Site Plan approval and a Wetland Permit for proposed exterior storage racks and a concrete pad at the existing Ace Hardware Store located at 3120 Lexington Avenue. Drawings latest revised March 13, 2024 (see prior PB 2018-5)

# 7. <u>NEW BUSINESS</u>

PB 2024-1 a

a. Application of <u>KPB Properties LLC</u> for Site Development Plan approval and a referral from the Town Board of a Petition for a Zoning Text Amendment for a proposed 4-story, 75,000 sq. ft. self-storage facility located at 3 Locust Avenue. Drawings dated March 22, 2024.

# 8. <u>ADJOURNMENT</u>

Next Regular Meeting; TUESDAY, MAY 7, 2024 at 6:30 PM Agenda information is also available at www.townofcortlandt.com

# TOWN OF CORTLANDT PLANNING AND ZONING BOARDS

PLANNING BOARD MEETING

Town Hall

1 Heady Street

Cortlandt Manor, NY 10567

March 5, 2024

6:30 p.m. - 6:34 p.m.

March 5, 2024

# MEMBERS PRESENT:

Steven Kessler, Chairperson

Thomas A. Bianchi, Vice-Chairperson

David Douglas, Member

Nora Hildinger, Member

Kevin Kobasa, Member

Peter McKinley, Member

Jeff Rothfeder, Member

## ALSO PRESENT:

Chris Kehoe, AICP, Director of Planning
Michael Cunningham, Deputy Town Attorney
Joseph Fusillo, P.E., Planning Board Engineer

1	January 9, 2024
2	(The board meeting commenced at 6:30 p.m.)
3	MR. STEVEN KESSLER: All right, welcome
4	to the planning board meeting for March 5th,
5	please rise for the pledge.
6	MULTIPLE: I pledge allegiance to the
7	flag of the United States of America and to the
8	Republic for which it stands, one nation under
9	God, indivisible, with liberty and justice for
10	all.
11	MR. KESSLER: Thank you, Chris, roll
12	please.
13	MR. CHRIS KEHOE: Mr. Kabasa?
14	MR. KEVIN KABASA: Present.
15	MR. KEHOE: Ms. Hildinger?
16	MS. NORA HILDINGER: Present.
17	MR. KEHOE: Mr. Rothfeder?
18	MR. JEFFREY ROTHFEDER: Here.
19	MR. KEHOE: Mr. Kessler?
20	MR. KESSLER: Here.
21	MR. KEHOE: Mr. Bianchi?
22	MR. THOMAS BIANCHI: Here.
23	MR. KEHOE: Mr. Douglas?
24	MR. DAVID DOUGLAS: Here.
	Π

	Para
1	Page 4 January 9, 2024
2	MR. KEHOE: And Mr. McKinley is present
3	on Zoom.
4	MR. KESSLER: Thank you. There are no
5	changes to the agenda this evening. Can I please
6	have a motion to adopt the minutes of the meeting
7	from our February 6th meeting?
8	MR. BIANCHI: So moved.
9	MR. KABASA Second.
10	MR. KESSLER: Thank you. On the
11	question, all in favor?
12	MULTIPLE: Aye.
13	MR. KESSLER: Opposed? All right, the
14	first item tonight is an item under
15	correspondence, is a letter dated February 27,
16	2024, from James Annicchiarico, let's try that
17	again.
18	MR. KEHOE: Annicchiarico.
19	MR. KESSLER: Annicchiarico.
20	MR. KEHOE: Annicchiarico.
21	MR. KESSLER: Oh, Annicchiarico, I
22	wasn't even close. Requesting the I should
23	have practiced. Requesting the first six month
24	time extension for preliminary plat approval for
	ii

1	January 9, 2024
2	the Pomona Development Subdivision located on the
3	south side of Revolutionary Road south of Eton
4	Lane. Ms. Hildinger?
5	MS. HILDINGER: I make a motion to
6	approve Resolution 3-24.
7	MR. KESSLER: Second, please?
8	MR. ROTHFEDER: Second.
9	MR. KESSLER: And on the question? All
10	in favor?
11	MULTIPLE: Aye.
12	MR. KESSLER: Opposed? Thank you. Next
13	item under correspondence is a letter dated
14	February 7, 2024, from John Bevegna, transmitting
15	the Hollowbrook Golf Club 2023 Annual Monitoring
16	Report. So we received the report. Just for the
17	record, there will be a subsequent meeting taking
18	place between the consultant, Hollowbrook and
19	staff once they can get their their own
20	consultants together. So with that, what do you
21	got, Mr. Kobasa?
22	MR. KOBASA: I'd like to make a motion
23	to receive and file the Hollowbrook Golf Club
24	2023 Annual Monitoring Report.

January 9, 2024

2.3

MR. KESSLER: Second, please.

MR. BIANCHI: Second.

MR. KESSLER: And on the question?

MR. KEHOE: So just for the record, I think, as the chairman mentioned, I just want it to be clear, that the staff will have a meeting and then we will bring it back for further discussion in front of the planning board with hopefully the applicant and the consultants in the audience.

MR. KESSLER: Right. And the further discussion regards the future types of monitoring that may or may not take place at Hollowbrook, changes to the monitoring protocols if you will. So we're on the question, all in favor?

MULTIPLE: Aye.

MR. KESSLER: Opposed? Final item, old business, it's the Ryan Main, for site development plan approval and a residential reuse special permit for a steep slope, wetland and tree removal permits for an additional 13 rental units at Meadowbrook Commons on the Boulevard, formerly known as Pondview, located on Route 6,

1	January 9, 2024
2	west of Regina Avenue, latest drawings revised
3	November 6, 2023. I guess a month and a half ago,
4	we had a site visit there, it's back on the
5	agenda, but since that site visit, we have not
6	received any additional detailed plans as it
7	relates to tree surveys, landscaping, and final
8	design of the drainage system. Is that about
9	right?
10	MR. KEHOE: Yeah, and wetlands.
11	MR. KESSLER: And wetlands as well. So
12	we will refer this back to staff and await and
13	it'll come back on the agenda once we do receive
14	those additional pieces of information and get
15	that ready for a public hearing if they meet with
16	staff's approval. So with that, Mr. Douglas?
17	MR. DOUGLAS: I make a motion that we
18	refer case number 2023-1 back to staff and
19	consider the additional materials.
20	MR. KESSLER: Second, please?
21	MR. ROTHFEDER: Second.
22	MR. KESSLER: And on the question? All
23	in favor?
24	MULTIPLE: Aye.

# CERTIFICATE OF ACCURACY

I, Ryan Manaloto, certify that the foregoing transcript of the board meeting of the Town of Cortlandt on March 5, 2024 was prepared using the required transcription equipment and is a true and accurate record of the proceedings.

Certified By

Phlot

Date: March 19, 2024

GENEVAWORLDWIDE, INC

228 Park Ave S - PMB 27669

New York, NY 10003



February 7, 2024

Via E-mail: MichaelP@townofcortlandt.com

Mr. Michael Preziosi, P.E. Director, Department of Technical Services Town of Cortlandt One Heady Street Cortlandt Manor, NY 10567

> RE: Hollow Brook Golf Club 2023 Annual Monitoring Report

Dear Mr. Preziosi:

In accordance with the Hollow Brook Golf Club (HBGC) Water Quality Monitoring Program, WSP is submitting the following 2023 Annual Monitoring Report. The monitoring program is completed in accordance with the May 2002 Environmental Management Plan (EMP).

The monitoring program includes groundwater, surface-water and storm water sampling. Groundwater and surface water samples are collected twice per year in the summer and fall as per the June 2009 resolution by the Town of Cortlandt Planning Board (Resolution No. 23-09). Storm water samples are collected once per year from surface water location DS-1 in the Hollow Brook. Course samples are analyzed for inorganic and organic compounds (pesticides). The EMP requires that all compounds applied to the course in the previous 12 months be analyzed.

In February 2014, HBGC requested a modification to the sampling program. The request was made in consideration of the monitoring results up to that time and the absence of detections above applicable standards or guidance levels. On behalf of the Town, LBG (now WSP) reviewed the request and recommended the following modifications (outlined in a March 30, 2016 letter) 1) eliminate surface water sampling at locations US-1 and SW-4; 2) eliminate groundwater sampling at Monitor Well GW-2; 3) discontinue analyses for volatile organic compounds, polycyclic aromatic compounds and metals. The Town approved these modifications which became the standard sampling protocol moving forward.

In April 2020, HBGC requested additional modification to the sampling protocol in consideration of business impacts related to the COVID-19 pandemic. WSP reviewed this request on behalf of the Town and in an email dated April 27, 2020, from the Town to HBGC, the following temporary modifications were approved: 1) eliminate groundwater sampling at Monitor Wells GW-3 and GW-4; 2) eliminate surface water sampling at locations SW-3, SW-5 and SW-6 and, 3) eliminate the storm water sampling event. The approval was based on the absence of any detections above applicable standards or guidance levels over past years at these locations.

At the request of HBGC, and in agreement with the Town, this protocol was continued through the 2022 season. At the end of 2022 the course requested the reductions be made permanent. At a meeting on January 11, 2023 between the Town and HBGC, it was agreed to continue with a reduced program with some modifications. Specifically one additional monitor well, GW-4, and the storm water sampling event were to be added back into the program. The storm event trigger criteria was not decided upon at

WSP USA 500 Summit Lake Drive, Suite 450 Valhalla, NY 10595



the meeting and was to be determined prior to the beginning of the season. However, this did not occur and consequently a storm event was not completed for 2023.

## 1.0 SAMPLE DATES, LOCATIONS AND METHODOLOGIES

The 2023 sampling events for groundwater and surface-water were completed on August 29<sup>th</sup> and November 15<sup>th</sup>. During both events, samples collected from surface-water station DS-1 and groundwater sampling locations GW-1R and GW-4 were analyzed for inorganic and pesticide parameters. A Site Plan showing sample locations is included as Figure 1.

The samples were analyzed for the parameters listed in the EMP and included all pesticides that have been applied to the course in the previous 12 months. The inorganic parameters were analyzed by York Analytical Laboratories (York) of Stratford, Connecticut. The pesticide compounds were analyzed by Columbia Food Laboratories (Columbia) of Portland, Oregon. A complete list of pesticides included in the lab analyses can be found at the back of the lab reports in the Appendices.

The analytical results for inorganics and pesticides are compared to the New York State Surface Water and Groundwater Standards per 6 NYCRR Part 703 or, alternative Response Thresholds per the EMP (Table 5-5). Additionally, pesticides are evaluated for toxicological significance by comparison to 50% of compound specific EPA HALs (Health Advisory Levels) for human health effects and 10% of LC50s (Lethal Concentration 50%) for the protection of aquatic life in surface water.

#### 2.0 SAMPLING RESULTS

The 2023 sampling results for groundwater and surface water are discussed below and presented on Table 1. Historical results are included in previous Annual Monitoring Reports. The laboratory analytical reports are included in Appendix I and II. All pesticides used on the course are registered for use in New York State and were reviewed for use at Hollow Brook by the Town's consulting agronomist, Dr. Martin Petrovic.

# 2.1 Summer Event: August 29, 2023

#### 2.1.1 Groundwater

The results of laboratory analysis show one pesticide detection in the groundwater sample collected from GW-1R (Table 1); flutolanil at 0.80 ug/l [micrograms per liter]). As shown on Table 1 under the Standard, Guidance or Response Threshold column, 50% of the HAL for flutolanil is 1,500 ug/l. The detected concentration of flutolanil was well below the applicable, human health-based Response Threshold and as a result no further action was taken.

All other parameters were either not detected or were below the applicable Standards, Guidance or Response Thresholds.

## 2.1.2 Surface Water

As shown on Table 1, there were no pesticide detections in the downstream surface water sample location DS-1 in the Hollow Brook. All other parameters were either not detected or met applicable standards, guidance or Response Threshold criteria (Table 1).



# 2.2 Fall Event: November 15, 2023

## 2.2.1 **Groundwater**

Pesticides, including flutolanil which was detected in the August sample from well GW-1R, were not detected in any of the November groundwater samples. All other parameters were either not detected or met applicable Standards, Guidance or Response Threshold criteria (Table 1).

## 2.2.2 Surface Water

As shown on Table 1, there were no pesticide detections in the downstream Hollow Brook surface water sample DS-1. All other parameters were either not detected or met applicable Standards, Guidance or Response Threshold criteria.

#### 3.0 DISCUSSION AND RESPONSES

The management response to detections in groundwater or surface-water samples is described in the EMP. If certain pesticides (specifically listed in the EMP) are detected twice in the same year, the indicated response is to suspend their use. However, based on historical data and because new pesticides are not specifically addressed in the EMP, the Town and HBGC have agreed that pesticides that are repeatedly detected in groundwater samples could continue to be used on the course under the following conditions:

- The pesticide detection is below the toxicologically significant criteria. For groundwater this is 50 percent of the respective EPA HALs.
- The pesticide is not detected in the Hollow Brook; and,
- Use of the pesticide would be restricted to spot applications until it is no longer detectable.

Flutolanil was detected in a groundwater sample collected from GW-1R during the August event. The detected concentration (0.80 ug/l) was well below 50% the respective HAL, which is a human health-based toxicological criteria, and there were no pesticide detections in the Hollow Brook (Table 1). Flutolanil was not detected in any of the November samples. Based on the above protocols, no further action is needed at this time relative to flutolanil.

Chlorantraniliprole was detected in samples in previous years but was not detected in any samples during 2023. In accordance with the original 2011 approval for the use of Chlorantraniliprole by the Town's consulting agronomist, Dr. Martin Petrovic, this product is only to be used as a "last resort" after other products have failed to control the associated problem. There have not been any detections of Chlorantraniliprole in groundwater since 2019, indicating the above practice is effective at minimizing migration of this product from the application sites.

Criteria for triggering a storm sampling event need to be determined prior to the beginning of the 2024 season.



Kind regards, WSP USA

John Benvegna, P.G. Vice President

cc: Chris Kehoe, AICP, T/Cortlandt David Rambo, C/Peekskill Water Dept. Greg Coughlin, Hollow Brook Eugene Peterson, Hollow Brook

 $f: \label{lowbrook} f: \$ 



**TABLE** 

## TABLE 1

# HOLLOW BROOK GOLF CLUB TOWN OF CORTLANDT, NEW YORK

# **2023 Operational Monitoring Results**

Parameters				Groundwa	iter			Surface Water		
		Aug. 29		Nov. 15		Standard,	Aug. 29	Nov. 15	Standard,	
Inorganics	Units	GW-1R	GW-4	GW-1R	GW-4	Guidance or Response Threshold	DS-1	DS-1	Guidance or Response Threshold	
TDS	mg/l	292	278	220	247	NA	273	152	500*	
Chloride	mg/l	42.7	49.4	26.5	58.2	250*	81.2	57.1	250*	
Nitrate	mg/l	< 0.05	1.18	< 0.05	0.940	5.0** / 10*	0.609	0.420	10*	
Nitrite	mg/l	< 0.05	< 0.05	< 0.05	< 0.05	1.0*	< 0.05	< 0.05	1.0*	
Ammonia	mg/l	0.893	0.07	1.12	0.351	2.0*	< 0.05	< 0.05	2.0*	
Phosphorous	mg/l	2.4	7.7	2.3	2.5	ST/SD**	< 0.05	< 0.05	ST/SD**	
Pesticides (detected) 1/										
Flutolanil	ug/l	0.80	< 0.5	< 0.5	< 0.5	1,500^	< 0.5	< 0.5	250^^	

 $<sup>^{1\</sup>prime}$  See laboratory reports in the Appendix for full pesticide analyte list.

mS/cm = milliseimans per centimeter; mg/l = milligrams per liter; ug/l = micrograms per liter.

NA - Not Applicable

< 0.05 - Indicates compound was not detected above the noted laboratory detection limit

ST/SD - Statistically significant trend or two standard deviations above baseline mean, whichever is lower.

Exceeds Standard, Guidence or Response Threshold.

<sup>\*</sup>New York State Water Quality Standard or Guidence per 6 NYCRR Part 703

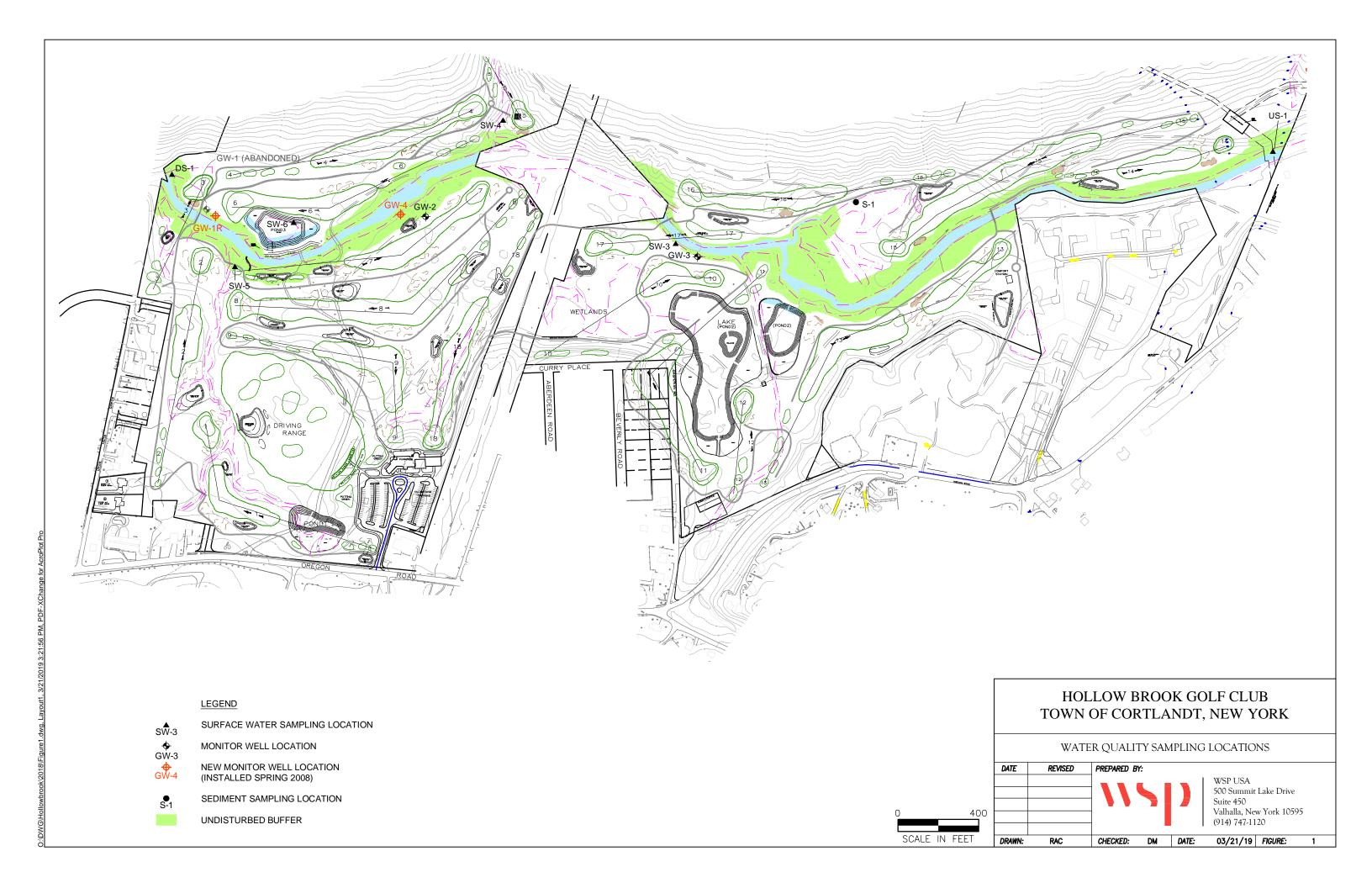
<sup>\*\*</sup>Response Threshold as per Section 5.7.6 of the Management Plan.

 $<sup>^{\</sup>circ}$  = 50% of the USEPA Human Health Advisory Level (HAL). The HAL is the toxicologically significant level in the absence of a State standard.

<sup>^^ = 10%</sup> of the LC50 (Leathal Concentration 50%) for protection of aquatic life. This value is applied to DS-1 if it is lower then the corresponding HAL.



**FIGURE** 





# APPENDIX I Laboratory Reports – August 2023





**Report Number:** 23-010423/D001.R000

**Report Date:** 09/12/2023

**Purchase Order:** 

**Received:** 08/31/23 10:23 AM

Project Name: Hollowbrook Golf

Club (HBGC)

**Cover Letter** 

WSP USA 500 Summit Lake Drive, Suite 450 Valhalla New York 10595 United States of America (USA)

Dear John Benvegna,

Enclosed please find Columbia Laboratories analytical report for samples received as order number 23-010423 on 08/31/2023 at 10:23. Should you have any questions about this report or any other matter, please do not hesitate to contact us. We are here to help you.

Thank you for allowing Columbia Laboratories to be of service to you, we appreciate your business.

Sincerely,

Derrick Tanner General Manager





**Report Number:** 23-010423/D001.R000

**Report Date:** 09/12/2023

**Purchase Order:** 

**Received:** 08/31/23 10:23 AM

Project Name: Hollowbrook Golf

Club (HBGC)

Customer: WSP USA

500 Summit Lake Drive, Suite 450

Valhalla New York 10595 United States of America (USA)

Sample ID: DS-1
Sample Matrix: Water

**Laboratory ID:** 23-010423-0001-00

Evidence of Cooling: Yes
Temp: 6.4 °C
Relinquished by: UPS

# Sample Results

	Pesticides							
Multi-Residue Pesticide Profile	Multi-Residue Pesticide Profile							
Analyte	Result	Units	Analyzed	Method	Notes			
Multi-Residue Pesticide Profile	< LOQ for all analytes	μg/L	09/11/23	AOAC 2007.01 & EN 15662 (mod)				





**Report Number:** 23-010423/D001.R000

**Report Date:** 09/12/2023

**Purchase Order:** 

**Received:** 08/31/23 10:23 AM

Project Name: Hollowbrook Golf

Club (HBGC)

Customer: WSP USA

500 Summit Lake Drive, Suite 450

Valhalla New York 10595 United States of America (USA)

Sample ID: GW-1R Sample Matrix: Water

**Laboratory ID:** 23-010423-0002-00

Evidence of Cooling:YesTemp:6.4 °CRelinquished by:UPS

# Sample Results

#### **Pesticides**

#### Multi-Residue Pesticide Profile

All compounds on the attached sheet were found to be <LOQ except those listed

 Analyte
 Result
 Units
 LOQ
 Analyzed
 Method
 Notes

 Flutolanil
 0.800
 μg/L
 0.500
 09/12/23
 AOAC 2007.01 & EN 15662 (mod)





**Report Number:** 23-010423/D001.R000

**Report Date:** 09/12/2023

**Purchase Order:** 

**Received:** 08/31/23 10:23 AM

Project Name: Hollowbrook Golf

Club (HBGC)

Customer: WSP USA

500 Summit Lake Drive, Suite 450

Valhalla New York 10595

United States of America (USA)

Sample ID: GW-4
Sample Matrix: Water

**Laboratory ID:** 23-010423-0003-00

Evidence of Cooling: Yes

Temp: 6.4 °C

Relinquished by: UPS

## Sample Results

Pesticides Pesticides							
Multi-Residue Pesticide Profile	Multi-Residue Pesticide Profile						
Analyte	Result	Units	Analyzed	Method	Notes		
Multi-Residue Pesticide Profile	< LOQ for all analytes	μg/L	09/11/23	AOAC 2007.01 & EN 15662 (mod)			

#### **Abbreviations**

**Limit(s) of Quantitation (LOQ):** The minimum levels, concentrations, or quantities of a target variable (e.g., target analyte) that can be reported with a specified degree of confidence.

#### Units of Measure

 $\mu$ g/L = Micrograms per liter = parts per billion (ppb)

Approved Signatory

Derrick Tanner General Manager





**Report Number:** 23-010423/D001.R000

**Report Date:** 09/12/2023

**Purchase Order:** 

**Received:** 08/31/23 10:23 AM

Project Name: Hollowbrook Golf

Club (HBGC)



# P2220 Multi-Residue Pesticide Profile WSP Water

Analyte	LOQ (µg/L)
1, NAA	1.00
2,4,5-T	1.00
2,4,5-TP	1.00
2,4-D	0.50
2,4-DB	1.00
2,4-DP (Dichlorprop)	1.00
Abamectin (Avermectin)	1.00
<u> </u>	2.00
Acephate	
Acequinocyl	1.00
Acetamiprid	1.00
Acetochlor	2.00
Acifluorfen	1.00
Acrinathrin	1.00
Alachlor	2.00
Aldicarb	1.00
Aldicarb sulfone (Aldoxycarb)	1.00
Aldicarb-sulfoxide	1.00
Aldrin	1.00
Ametoctradin	1.00
Ametryn	1.00
Aminocyclopyrachlor	1.00
Anilazine	3.00
Aspon	1.00
Asulam	1.00
Atrazine	1.00
Atrazine-desethyl	1.00
Azinphos-ethyl	1.00
Azinphos-methyl	1.00
Azoxystrobin	1.00
Benalaxyl	1.00
Bendiocarb	1.00
Benfluralin	1.00
Benoxacor	1.00
Bensulide	1.00
	1.00
Bentazon	
Benzovindiflupyr	1.00
BHC alpha isomer	1.00
BHC beta isomer	1.00
BHC delta isomer	1.00
Bifenazate	1.00
Bifenox	1.00
Bifenthrin	1.00
Binapacryl	4.00
Bioresmethrin	1.00
Bitertanol	2.00
Boscalid	0.50
Broflanilide	1.00
Bromacil	2.00
Bromophos-methyl	1.00
Bromophos-ethyl	2.00
Bromopropylate	1.00
Bromoxynil	1.00
Bromuconazole	1.00

Analyte	LOQ (µg/L)
Buprofezin	1.00
Butachlor	1.00
Butoxycarb	1.00
Butralin	2.00
Butylate	1.00
Cadusafos	1.00
Captafol	10.00
Captan	2.00
Carbaryl	0.50
Carbendazim	1.00
Carbofuran	1.00
Carbofuran, 3-hydroxy	1.00
Carbophenothion	1.00
Carbophenothion methyl	1.00
Carboxin	1.00
Carfentrazone-ethyl	1.00
Chlorantraniliprole	0.50
Chlordane, cis-	1.00
Chlordane, trans-	1.00
Chlordimeform	1.00
Chlorfenapyr	2.00
Chlorfenson (Ovex)	1.00
Chlorfenvinphos	1.00
Chlorimuron-ethyl	1.00
Chlornitrofen (CNP)	2.00
Chlorobenzilate	1.00
Chloroneb	1.00
Chlorothalonil	0.50
Chlorpropham (CIPC)	1.00
Chlorpyrifos (ethyl)	1.00
Chlorpyrifos-methyl	1.00
Chlorsulfuron	1.00
Chlorthal-dimethyl (Dacthal)	1.00
Chlorthion	2.00
Chlorthiophos	1.00
Clethodim	1.00
Clethodim sulfone	1.00
Clethodim sulfoxide	1.00
Clofentezine	1.00
Clomazone	1.00
Clopyralid	1.00
Clothianidin	1.00
Coumaphos	1.00
Crotoxyphos	1.00
Cyanazine	1.00
Cyanofenphos	1.00
Cyanophos	4.00
Cyantraniliprole	1.00
Cyazofamid	1.00
	1.00
Cycloate	-
Cycloxydim	1.00
Cyfluthrin	3.00
Cyhalothrin, lambda	0.50
Cymoxanil	1.00

Analyte	LOQ (µg/L)
Cypermethrin	1.00
Cyprodinil	1.00
Cyromazine	1.00
DCPMU	1.00
DDD, o,p'-	1.00
DDD, p,p'-	1.00
DDE, o,p'-	1.00
DDE, p,p'-	1.00
DDT, o,p'-	1.00
DDT, p,p'-	1.00
DEF (Tribufos)	1.00
Deltamethrin	1.00
Demeton-S	2.00
Demeton-S methyl-sulfone	2.00
Demeton-s-methyl	2.00
	1.00
Desmedipham Diallate	1.00
Diazinon	1.00
Diazoxon	1.00
Dicamba (Banvel)	0.50
Dichlobenil	1.00
Dichlofenthion	1.00
Dichlofluanid	1.00
Dichlorobenzamide	1.00
Dichlorvos	1.00
Diclobutrazol	1.00
Diclofop (acid)	1.00
Diclofop-methyl	1.00
Dicloran	4.00
Dicofol, p,p'-/o,p'-	2.00
Dicrotophos	1.00
Dieldrin	1.00
Diethofencarb	1.00
Diethyltoluamide (DEET)	1.00
Difenoconazole	1.00
Diflubenzuron	1.00
Diflufenzopyr	1.00
Dimethenamid	1.00
Dimethoate	1.00
Dimethomorph	1.00
Diniconazole	1.00
Dinocap	1.00
Dinoseb (Dinitro)	1.00
Dinotefuran	1.00
Dioxathion	1.00
Diphenamid	1.00
Diphenylamine (DPA)	1.00
Disulfoton	2.00
Disulfoton sulfone	1.00
Disulfoton sulfoxide	1.00
Dithianon	1.00
Dithiopyr	0.50
Diuron	1.00

LOQ= Limit of Quantitation μg/L= microgram per Liter (ppb)

Page 1 of 3

Updated: 07.19.2023





**Report Number:** 23-010423/D001.R000

**Report Date:** 09/12/2023

**Purchase Order:** 

**Received:** 08/31/23 10:23 AM

Project Name: Hollowbrook Golf

Club (HBGC)



# P2220 Multi-Residue Pesticide Profile WSP Water

Analyte	LOQ (µg/L)
Edifenphos	1.00
Endosulfan (α isomer)	2.00
Endosulfan (β isomer)	2.00
Endosulfan sulfate	1.00
Endrin	2.00
Endrin aldehyde	2.00
EPN .	1.00
EPTC	1.00
Esfenvalerate/Fenvalerate	2.00
Etaconazole	
Ethaboxam	1.00
	1.00
Ethalfluralin	1.00
Ethiofencarb	1.00
Ethion	1.00
Ethirimol	1.00
Ethofumesate	1.00
Ethoprophos	1.00
Ethoxyquin	1.00
Etofenprox	1.00
Etoxazole	1.00
Etridiazole	1.00
Etrimfos	1.00
Famoxadone	1.00
Famphur	1.00
Fenamidone	1.00
Fenamiphos	1.00
Fenamiphos Sulfone	1.00
Fenamiphos Sulfoxide	1.00
Fenarimol	1.00
Fenazaquin	1.00
Fenbuconazole	1.00
Fenbutatin oxide	1.00
Fenchlorphos	1.00
Fenhexamid	1.00
Fenitrothion	1.00
Fenobucarb (Baycarb)	1.00
Fenoxaprop-P-Ethyl	0.50
Fenoxycarb	1.00
Fenpropathrin	1.00
Fenpyroximate	1.00
Fenson	2.00
Fensulfothion	1.00
Fenthion	1.00
Fenuron Fipronil	1.00
·	
Flonicamid	1.00
Fluazifop	1.00
Fluazinam	0.50
Fluchloralin	1.00
Flucythrinate	3.00
Fludioxonil	0.50
Flufenacet	1.00
Flumioxazin	1.00
Fluometuron	1.00

Analyte	LOQ (µg/L)
Fluopicolide	1.00
Fluopyram	0.50
Fluoxastrobin	0.50
Flupyradifurone	1.00
Fluprimidol	0.50
Fluridone	1.00
Fluroxypyr (free acid)	1.00
Flusilazol	1.00
Fluthiacet Methyl	1.00
Flutolanil	0.50
Flutriafol	1.00
Fluvalinate -tau	1.00
Fluxapyroxad	0.50
Folpet	2.00
Fomesafen	1.00
Fonofos	1.00
Foramsulfuron	1.00
Forchlorfenuron	1.00
Formetanate	1.00
Furathiocarb	1.00
Halosulfuron-methyl	1.00
Haloxyfop (free acid)	1.00
Heptachlor	1.00
Heptachlor epoxide	1.00
Hexachlorobenzene (HCB)	1.00
Hexaconazole	1.00
Hexazinone (Velpar)	1.00
Hexythiazox	1.00
Hydroprene	1.00
Imazalil	1.00
Imazamox	1.00
Imazapic	1.00
Imazapyr	1.00
Imazaquin	1.00
Imazethapyr	1.00
Imidacloprid	1.00
Imidoxone (Phosmet-Oxon)	1.00
Indaziflam	1.00
Indoxacarb	1.00
Iprobenfos	1.00
Iprodione	0.50
Isazophos	1.00
Isobenzan	1.00
Isocarbophos	1.00
Isodrin	1.00
Isofenphos	1.00
Isofenphos-methyl	1.00
Isofenphos-OA	1.00
Isoprocarb	1.00
Isopropalin	1.00
Isoprothiolane	1.00
Isoproturon	1.00
Isoxaben	1.00
Isoxaflutole	1.00

Analyte	LOQ (µg/L)
Kresoxim-methyl	1.00
Lactofen	2.00
Lenacil	1.00
Lindane	1.00
Linuron	1.00
Malaoxon (Malathion-o-analog)	1.00
Malathion	1.00
Mandipropamid	1.00
MCPA	1.00
МСРВ	1.00
MCPP (Mecoprop)	1.00
Mecarbam	1.00
Mefentrifluconazole	0.50
Mepanipyrim	1.00
Mesosulfuron Methyl	1.00
Mesotrione	1.00
Metalaxyl/Mefenoxam	0.50
Metconazole	0.50
Methacrifos	1.00
Methamidophos	1.00
Methidathion	1.00
Methiocarb	1.00
Methiocarb sulfone	1.00
Methiocarb sulfoxide	1.00
Methomyl	1.00
Methoxychlor	1.00
Methoxyfenozide	1.00
Metobromuron	1.00
Metolachlor	1.00
Metolcarb	1.00
Metrafenone	1.00
Metribuzin	1.00
Metsulfuron-methyl	1.00
Mevinphos	1.00
Mexacarbate	1.00
MGK-264	1.00
Mirex	1.00
Molinate	1.00
Monocrotophos	1.00
Monolinuron	1.00
Myclobutanil	0.50
Naled	1.00
Napropamide	1.00
Neburon	1.00
Nicosulfuron	1.00
Nitrapyrin Nitrofen	2.00
	2.00
Norflurazon	1.00
Novaluron	1.00
Nuarimol	2.00
Omethoate	1.00
O-Phenylphenol	1.00
Oryzalin	1.00
Oxadiazon	1.00

LOQ= Limit of Quantitation μg/L= microgram per Liter (ppb)

Page 2 of 3

Updated: 07.19.2023





**Report Number:** 23-010423/D001.R000

**Report Date:** 09/12/2023

**Purchase Order:** 

**Received:** 08/31/23 10:23 AM

Project Name: Hollowbrook Golf

Club (HBGC)



# P2220 Multi-Residue Pesticide Profile WSP Water

Analyte	LOQ
Analyte	(µg/L)
Oxadixyl	1.00
Oxamyl	1.00
Oxamyl-oxime	1.00
Oxathiapiprolin	1.00
Oxychlordane	1.00
Oxydemeton-Methyl	1.00
Oxyfluorfen	1.00
Oxythioquinox	1.00
Paclobutrazol	1.00
Paraoxon-ethyl	1.00
Paraoxon-methyl	1.00
Parathion-ethyl	1.00
Parathion-methyl	3.00
PCP (Pentachlorophenol)	1.00
Penconazole	1.00
Pendimethalin	1.00
Penflufen	1.00
Pentachloroaniline (PCA)	1.00
Pentachloroanisole	1.00
Pentachlorobenzene (PCB)	1.00
Pentachlorothioanisole (PCTA)	3.00
Penthiopyrad	1.00
Permethrin	1.00
Perthane	
	1.00
Phenmedipham	1.00
Phenothrin	1.00
Phenthoate	1.00
Phorate	1.00
Phorate OA	1.00
Phorate Sulfone	1.00
Phorate Sulfoxide	1.00
Phosalone	1.00
Phosmet	1.00
Phosphamidon	1.00
Phoxim	1.00
Phthalimide	2.00
Picloram	1.00
Pinoxaden	1.00
Piperonyl Butoxide	1.00
Pirimicarb	1.00
Pirimiphos-Ethyl	1.00
Pirimiphos-Methyl	1.00
Pirimisulfuron-Methyl	1.00
Prallethrin	1.00
Prochloraz	1.00
Procymidone	1.00
Prodiamine	0.50
Profenofos	1.00
Profluralin	1.00
Promecarb	1.00
Prometon	1.00
Prometryne	1.00
Pronamide (Propyzamide)	1.00
Propachlor	1.00

Analyte	LOQ
	(μg/L)
Propamocarb	1.00
Propanil	1.00
Propargite	1.00
Propazine	1.00
Propetamphos	1.00
Propham	1.00
Propiconazole	0.50
Propoxur	1.00
Propoxycarbazone sodium	1.00
Prosulfuron	1.00
Prothioconazole	1.00
Prothiofos	1.00
Pydiflumetofen	0.50
Pymetrozine	1.00
Pyraclostrobin	0.50
Pyraflufen-ethyl	1.00
Pyrazophos	1.00
Pyrethrins	1.00
Pyridaben	1.00
Pyridate	1.00
	_
Pyrifluquinazon	1.00
Pyrimethanil	1.00
Pyriproxifen	1.00
Pyroxasulfone	1.00
Pyroxsulam	1.00
Quinalphos	1.00
Quinclorac	1.00
Quinoxyfen	1.00
Quintozene(PCNB)	1.00
Quizalofop (free acid)	1.00
Resmethrin	1.00
Rimsulfuron	1.00
Rotenone	1.00
S-421	1.00
Saflufenacil	1.00
Sebuthylazine	1.00
Sedaxane	1.00
Sethoxydim	1.00
Simazine	1.00
Simetryn	1.00
Spinetoram	1.00
Spinosad (α, β isomers)	1.00
Spirodiclofen	1.00
Spiromesifen	1.00
Spirotetramat	1.00
Spirotetramat-enol	1.00
Spiroxamine	1.00
Sulfallate	1.00
Sulfentrazone	3.00
Sulfometuron-methyl	1.00
Sulfosulfuron	1.00
Sulfotep	1.00
Sulfoxaflor	1.00
Sulprofos	1.00

Analyte	LOQ (µg/L)
Tebuconazole	0.50
Tebufenozide	1.00
Tebuthiuron	1.00
Tecnazene	1.00
Tefluthrin	1.00
Tembotrione	1.00
Terbacil	4.00
Terbufos	1.00
Terbufos sulfone	1.00
Terbufos sulfoxide	1.00
Terbuthylazine	1.00
Terbutryn	1.00
Tertrachlorvinphos	1.00
Tetraconazole	1.00
Tetradifon	1.00
Tetramethrin	1.00
Tetrasul	1.00
Thiabendazole	1.00
Thiabendazole, 5-hydroxy	1.00
Thiacloprid	1.00
Thiamethoxam	1.00
Thifensulfuron-methyl	1.00
Thiobencarb (benthiocarb)	1.00
Thiodicarb	1.00
Thiometon	2.00
Thionazin	1.00
Thiophanate-methyl	1.00
Tolclofos-methyl	1.00
Tolfenpyrad	1.00
Tolylfluanid	1.00
Topramezone	1.00
Tralkoxydim	1.00
Triadimefon	0.50
Triadimenol	0.50
Tri-allate	1.00
Triasulfuron	1.00
	1.00
Triazophos	
Tribenuron-methyl Trichlorfon	1.00
	2.00
Triclopyr	
Trifloxystrobin	0.50
Trifloxysulfuron -sodium	1.00
Triflumizole	1.00
Trifluralin	1.00
Triflusulfuron-methyl	
Triforin	1.00
Trinexapac (acid)	1.00
Trinexapac Ethyl	0.50
Triticonazole	1.00
Vinclozolin	0.50
Zoxamide	1.00
Isofetamid	1.00
Mandestrobin	1.00
Pyrifluquinazon	1.00

LOQ= Limit of Quantitation μg/L= microgram per Liter (ppb)

Page 3 of 3

Updated: 07.19.2023





**Report Number:** 23-010423/D001.R000

**Report Date:** 09/12/2023

**Purchase Order:** 

23-010423

Received: 08/31/23 10:23 AM

Hollowbrook Golf **Project Name:** 

Club (HBGC)



# **Environmental Chain of Cust**

Revision: 3.01 Document Control: ( Revised: 02/20/2020 Effective: 02/2



WSP - Hollow Brook

	Please infe	orm us if you l	(now or	suspect	that any						is.	
Company: WSP USA  Contact: John Benvegna  Address: 500 Summit Lake Drive, Ste. 450  Valhalla, New York 10595  Email: john.benvegna@wsp.com  Phone: (914 ) 694-5711 Fax: ()			*		Analysis	Request	ed		Proj P Custoi □ Rep	PO Number:  ect Number:  oject Name: Hollowbrook Golf Club (HBGC)  n Reporting: low LOQ's (< or equal to 0.5 ppb if possilent to State:  -around time: \( \setminus \) Standard \( \setminus \) Rush \( \setminus \) Priority Rush \( \setminus \)		
Billing (If different): Eugene Peterson @ HBGC			Preservative code: Verification of type used †			d+	*Ask for availability Sampled by:					
Lab ID	Field / Sample ID		/Time			1610				Matrix #1	Comments	
	DS-1	8/29/2	1420	X	1 (.1						*Custom low LOQ's (< or equal to 0.5 ppb if	
	GW-1R		1350								possible)	
GW-4	GW-4	1	1530	1							*Add additional compounds req'd -please ask Renate ******PLEASE INVOICE******:	
											Hollowbrook Golf Club Attn: Eugene Peterson 1060 Oregon Road	
											Cortlandt Manor, New York	
								2			Eugenep@golfhollowbrook.com	
											******Report to: John Benvegna, WSP-USA	
ere Bio	Relinquished By:	Date	Time		Received By:		i j	Date Tim			Lab Use Only:	
Relinquished By:  Mul K Q1 Ma 8		8/30/23	1400	gu	mu		8.	31.23		Shipped Via: UPS or □ Client drop off  Evidence of cooling: tives   □ No - Temp (°C): U U  Sample in good condition: Dyes   □ No		
										☐ Cash	CC     Net:	

† Preservative Codes; (If no preservative leave blank) HCL = "CL"; H2SO4 = "HS"; NHO3 = "N3"; NaOH = "NH"; ZnAc = "ZN"

## Matrix Code: Drinking water (DW); Ground or Well Water (GW); Storm Water (SW); Waste Water (WW); Waste (W); Solid (S)

Samples submitted to CL with testing requirements constitute an agreement for services in accordance with the current terms of service associated with this COC. By signing "Relinquished by" you are agreeing to these terms

12423 NE Whitaker Way Portland, OR 97230

P: (503) 254-1794 | Fax: (503) 254-1452 info@columbialaboratories.com

Page 1 of www.columbialaboratories.com



# **Technical Report**

prepared for:

# WSP USA, Inc. (White Plains, NY)

500 Summit Lake Drive, Suite 450 Valhalla NY, 10595

Attention: John Benvegna

Report Date: 09/08/2023

**Client Project ID: Hollow Brook Golf Club (HBGC)** 

York Project (SDG) No.: 23H2187

CT Cert. No. PH-0723

New Jersey Cert. No. CT005 and NY037



New York Cert. Nos. 10854 and 12058

PA Cert. No. 68-04440

Report Date: 09/08/2023

Client Project ID: Hollow Brook Golf Club (HBGC)

York Project (SDG) No.: 23H2187

# WSP USA, Inc. (White Plains, NY)

500 Summit Lake Drive, Suite 450 Valhalla NY, 10595

Attention: John Benvegna

# **Purpose and Results**

This report contains the analytical data for the sample(s) identified on the attached chain-of-custody received in our laboratory on August 30, 2023 and listed below. The project was identified as your project: **Hollow Brook Golf Club (HBGC)**.

The analyses were conducted utilizing appropriate EPA, Standard Methods, and ASTM methods as detailed in the data summary tables.

All samples were received in proper condition meeting the customary acceptance requirements for environmental samples except those indicated under the Sample and Analysis Qualifiers section of this report.

All analyses met the method and laboratory standard operating procedure requirements except as indicated by any data flags, the meaning of which are explained in the Sample and Data Qualifiers Relating to This Work Order section of this report and case narrative if applicable.

The results of the analyses, which are all reported on dry weight basis (soils) unless otherwise noted, are detailed in the following pages.

Please contact Client Services at 203.325.1371 with any questions regarding this report.

York Sample ID	Client Sample ID	<u>Matrix</u>	<b>Date Collected</b>	Date Received
23H2187-01	GW-1R	<b>Ground Water</b>	08/29/2023	08/30/2023
23Н2187-02	GW-4	<b>Ground Water</b>	08/29/2023	08/30/2023
23Н2187-03	DS-1	<b>Ground Water</b>	08/29/2023	08/30/2023

# **General Notes** for York Project (SDG) No.: 23H2187

- 1. The RLs and MDLs (Reporting Limit and Method Detection Limit respectively) reported are adjusted for any dilution necessary due to the levels of target and/or non-target analytes and matrix interference. The RL(REPORTING LIMIT) is based upon the lowest standard utilized for the calibration where applicable.
- 2. Samples are retained for a period of thirty days after submittal of report, unless other arrangements are made.
- 3. York's liability for the above data is limited to the dollar value paid to York for the referenced project.
- 4. This report shall not be reproduced without the written approval of York Analytical Laboratories, Inc.
- 5. All analyses conducted met method or Laboratory SOP requirements. See the Sample and Data Qualifiers Section for further information.
- 6. It is noted that no analyses reported herein were subcontracted to another laboratory, unless noted in the report.
- 7. This report reflects results that relate only to the samples submitted on the attached chain-of-custody form(s) received by York.

8. Analyses conducted at York Analytical Laboratories, Inc. Stratford, CT are indicated by NY Cert. No. 10854; those conducted at York Analytical Laboratories, Inc., Richmond Hill, NY are indicated by NY Cert. No. 12058.

Approved By: Oh I most

Cassie L. Mosher Laboratory Manager **Date:** 09/08/2023



# **Sample Information**

Client Sample ID: GW-1R  York Project (SDG) No. Client Project ID  August 29, 2023 1:50 pm  Chloride  Log-in Notes: Sample Notes:	23H2187-01 <u>Date Received</u> 08/30/2023
23H2187 Hollow Brook Golf Club (HBGC) Ground Water August 29, 2023 1:50 pm	
	08/30/2023
Chloride Log-in Notes: Sample Notes:	
<del></del>	
The state of the s	e/Time
	alyzed Analyst  2023 18:56 NJO
16887-00-6 Chloride 42.7 mg/L 0.690 5.00 10 EPA 300.0 09/08/2023 18:56 09/08/ Certifications: CTDOH-PH-0723,NELAC-NY10854,NJI	
Nitrate as N Log-in Notes: Sample Notes:	
Sample Prepared by Method: EPA 300	
	e/Time nalyzed Analyst
-	2023 04:14 NJO
Certifications: NELAC-NY10854,CTDOH-PH-0723,NJD	EP,PADEP
Nitrite as N Log-in Notes: Sample Notes:	
Sample Prepared by Method: EPA 300	
	e/Time nalyzed Analyst
14797-65-0 Nitrite as N ND mg/L 0.0500 1 EPA 300.0 08/31/2023 04:14 08/31/ Certifications: NELAC-NY10854,CTDOH-PH-0723,PAD	2023 04:14 NJO EP
Ammonia Nitrogen as N Log-in Notes: Sample Notes:	
Sample Prepared by Method: Analysis Preparation	
reported to	e/Time nalyzed Analyst
7664-41-7 Ammonia Nitrogen as N 0.893 mg/L 0.0500 1 SM 4500-NH3 D 09/06/2023 17:17 09/07/	2023 18:09 NJO
Certifications: NELAC-NY10854,CTDOH-PH-0723,NJI	DEP,PADEP
<u>Phosphorous, total</u> <u>Log-in Notes:</u> <u>Sample Notes:</u>	
Sample Prepared by Method: Analysis Preparation  Reported to Date/Time Date  Output  Date/Time Date  Date/Time Date/Time Date  Date/Time Date/Date/Date/Date/Date/Date/Date/Date/	e/Time
	nalyzed Analyst
2.7	2023 18:18 JAMT
Certifications: NELAC-NY10854,CTDOH-PH-0723,NJI	JEP,PADEP
Total Dissolved Solids <u>Log-in Notes:</u> <u>Sample Notes:</u>	
Sample Prepared by Method: % Solids Prep  Reported to Date/Time Date  Output  Description: Date Time Date  Description: Date Date Date  Description: Date Date  Description: Date Date Date  Description: Date Date Date Date  Description: Date Date Date Date  Description: Date Date Date Date Date Date Date Date	e/Time
	nalyzed Analyst
272	2023 21:21 AA
Certifications: NELAC-NY10854,CTDOH-PH-0723,NII	DEP,PADEP

 120 RESEARCH DRIVE
 STRATFORD, CT 06615
 132-02 89th AVENUE
 RICHMOND HILL, NY 11418

 www.YORKLAB.com
 (203) 325-1371
 FAX (203) 357-0166
 ClientServices@
 Page 4 of 10



# **Sample Information**

GW-4 **Client Sample ID:** York Sample ID: 23H2187-02 York Project (SDG) No. Client Project ID Matrix Collection Date/Time Date Received 23H2187 Hollow Brook Golf Club (HBGC) August 29, 2023 3:30 pm Ground Water 08/30/2023 **Log-in Notes:** Sample Notes: Chloride Sample Prepared by Method: EPA 300 Date/Time Date/Time Reported to CAS No. Parameter Result Flag Units Reference Method Analyzed Dilution Prepared Analyst LOD/MDL LOO Chloride 09/07/2023 11:38 09/07/2023 11:38 16887-00-6 49.4 mg/L 0.690 5.00 EPA 300.0 NJO Certifications: CTDOH-PH-0723,NELAC-NY10854,NJDEP,PADEP **Log-in Notes: Sample Notes:** Nitrate as N Sample Prepared by Method: EPA 300 Date/Time Date/Time Reported to Result Flag Dilution Analyzed CAS No. Parameter Units Reference Method Prepared Analyst LOQ 14797-55-8 Nitrate as N mg/L EPA 300.0 08/31/2023 07:07 08/31/2023 07:07 NJO 1.18 0.0500 NELAC-NY10854,CTDOH-PH-0723,NJDEP,PADEP Certifications **Log-in Notes: Sample Notes:** Nitrite as N Sample Prepared by Method: EPA 300 Date/Time Date/Time Reported to Units Reference Method CAS No. Parameter Result Flag ĹOQ Dilution Prepared Analyzed Analyst 0.0500 08/31/2023 07:07 14797-65-0 ND EPA 300 0 08/31/2023 07:07 Nitrite as N mg/L NIO Certifications: NELAC-NY10854.CTDOH-PH-0723.PADEP **Log-in Notes:** Sample Notes: Ammonia Nitrogen as N Sample Prepared by Method: Analysis Preparation Date/Time Date/Time Reported to Flag Result Reference Method Analyzed CAS No. Parameter Units Dilution Prepared Analyst ĹOQ 7664-41-7 Ammonia Nitrogen as N mg/L SM 4500-NH3 D 09/06/2023 17:17 09/07/2023 18:09 NJO 0.0700 NELAC-NY10854,CTDOH-PH-0723,NJDEP,PADEP **Log-in Notes: Sample Notes:** Phosphorous, total Sample Prepared by Method: Analysis Preparation Date/Time Date/Time Reported to Result CAS No. Parameter Flag Units Dilution Reference Method Prepared Analyzed Analyst Phosphorous, Total as P SM 4500-P B5/E 09/07/2023 09:06 09/07/2023 18:18 mg/L JAMT 7.7 0.50 NELAC-NY10854.CTDOH-PH-0723.NJDEP.PADEP Certifications: **Log-in Notes: Sample Notes: Total Dissolved Solids** Sample Prepared by Method: % Solids Prep Date/Time Date/Time Reported to CAS No. Result Flag Reference Method Analyzed Units Dilution Analyst LOQ **Total Dissolved Solids** SM 2540C-2015 08/30/2023 21:21 08/30/2023 21:21 mg/L 10.0 AA 278 Certifications: NELAC-NY10854,CTDOH-PH-0723,NJDEP,PADEP

120 RESEARCH DRIVE STRATFORD, CT 06615 132-02 89th AVENUE **RICHMOND HILL, NY 11418** www.YORKLAB.com (203) 325-1371 ClientServices@ FAX (203) 357-0166 Page 5 of 10



# **Sample Information**

DS-1 **Client Sample ID:** York Sample ID: 23H2187-03 York Project (SDG) No. Client Project ID Matrix Collection Date/Time Date Received Ground Water 23H2187 Hollow Brook Golf Club (HBGC) August 29, 2023 2:20 pm 08/30/2023 **Log-in Notes:** Sample Notes: Chloride Sample Prepared by Method: EPA 300 Date/Time Date/Time Reported to CAS No. Parameter Result Flag Units Reference Method Analyzed Dilution Prepared Analyst LOD/MDL LOO Chloride 09/07/2023 11:48 09/07/2023 11:48 16887-00-6 81.2 mg/L 0.690 5.00 EPA 300.0 NJO Certifications: CTDOH-PH-0723,NELAC-NY10854,NJDEP,PADEP **Log-in Notes: Sample Notes:** Nitrate as N Sample Prepared by Method: EPA 300 Date/Time Date/Time Reported to Result Flag Dilution Analyzed CAS No. Parameter Units Reference Method Prepared Analyst LOQ 14797-55-8 Nitrate as N mg/L EPA 300.0 08/31/2023 04:51 08/31/2023 04:51 NJO 0.609 0.0500 NELAC-NY10854,CTDOH-PH-0723,NJDEP,PADEP Certifications **Log-in Notes: Sample Notes:** Nitrite as N Sample Prepared by Method: EPA 300 Date/Time Date/Time Reported to Units Reference Method CAS No. Parameter Result Flag ĹOQ Dilution Prepared Analyzed Analyst 0.0500 08/31/2023 04:51 08/31/2023 04:51 14797-65-0 ND EPA 300 0 Nitrite as N mg/L NIO Certifications: NELAC-NY10854.CTDOH-PH-0723.PADEP **Log-in Notes:** Sample Notes: Ammonia Nitrogen as N Sample Prepared by Method: Analysis Preparation Date/Time Date/Time Reported to Flag CAS No. Result Reference Method Analyzed Parameter Units Dilution Prepared Analyst ĹOQ 09/06/2023 17:17 09/07/2023 18:09 7664-41-7 ND mg/L SM 4500-NH3 D Ammonia Nitrogen as N Certifications: NELAC-NY10854,CTDOH-PH-0723,NJDEP,PADEP **Log-in Notes: Sample Notes:** Phosphorous, total Sample Prepared by Method: Analysis Preparation Date/Time Date/Time Reported to CAS No. Parameter Result Flag Units LOQ Dilution Reference Method Prepared Analyzed Analyst 09/07/2023 09:06 09/07/2023 18:18 Phosphorous, Total as P ND mg/L 0.050 SM 4500-P B5/E JAMT Certifications: NELAC-NY10854,CTDOH-PH-0723,NJDEP,PADEP **Log-in Notes: Total Dissolved Solids Sample Notes:** Sample Prepared by Method: % Solids Prep Date/Time Date/Time Flag Dilution CAS No. Parameter Result Units Reference Method Analyzed Prepared Analyst **Total Dissolved Solids** 273 mg/L 10.0 SM 2540C-2015 08/30/2023 21:21 08/30/2023 21:21 NELAC-NY10854,CTDOH-PH-0723,NJDEP,PADEP

 120 RESEARCH DRIVE
 STRATFORD, CT 06615
 132-02 89th AVENUE
 RICHMOND HILL, NY 11418

 www.YORKLAB.com
 (203) 325-1371
 FAX (203) 357-0166
 ClientServices@
 Page 6 of 10



120 RESEARCH DRIVE STRATFORD, CT 06615 www.YORKLAB.com (203) 325-1371



#### Sample and Data Qualifiers Relating to This Work Order

QM-4X	The spike recovery was outside of QC acceptance limits for the MS and/or MSD due to analyte concentration at 4 times or greater
	than the spike concentration. The QC batch was accepted based on LCS and/or LCSD recoveries within the acceptance limits.

QM-07 The spike recovery was outside acceptance limits for the MS and/or MSD. The batch was accepted based on acceptable LCS recovery.

#### **Definitions and Other Explanations**

\* Analyte is not certified or the state of the samples origination does not offer certification for the Analyte.

ND NOT DETECTED - the analyte is not detected at the Reported to level (LOQ/RL or LOD/MDL)

RL REPORTING LIMIT - the minimum reportable value based upon the lowest point in the analyte calibration curve.

LOQ LIMIT OF QUANTITATION - the minimum concentration of a target analyte that can be reported within a specified degree of confidence. This is the lowest point in an analyte calibration curve that has been subjected to all steps of the processing/analysis and verified to meet defined criteria. This is based upon current NELAC/TNI Standards and applies to all analyses.

LIMIT OF DETECTION - a verified estimate of the minimum concentration of a substance in a given matrix that an analytical process can reliably detect. This is based upon NELAC 2009 Standards and applies to all analyses conducted under the auspices of EPA SW-846.

MDL METHOD DETECTION LIMIT - a statistically derived estimate of the minimum amount of a substance an analytical system can reliably detect with a 99% confidence that the concentration of the substance is greater than zero. This is based upon 40 CFR Part 136 Appendix B and applies only to EPA 600 and 200 series methods.

Reported to This indicates that the data for a particular analysis is reported to either the LOD/MDL, or the LOQ/RL. In cases where the "Reported to" is located above the LOD/MDL, any value between this and the LOQ represents an estimated value which is "J" flagged accordingly. This applies to volatile and semi-volatile target compounds only.

NR Not reported

RPD Relative Percent Difference

Wet The data has been reported on an as-received (wet weight) basis

Low Bias Low Bias flag indicates that the recovery of the flagged analyte is below the laboratory or regulatory lower control limit. The data user should take note that this analyte may be biased low but should evaluate multiple lines of evidence including the LCS and site-specific MS/MSD data to draw bias conclusions. In cases where no site-specific MS/MSD was requested, only the LCS data can be used to evaluate such bias.

High Bias High Bias flag indicates that the recovery of the flagged analyte is above the laboratory or regulatory upper control limit. The data user should take note that this analyte may be biased high but should evaluate multiple lines of evidence including the LCS and site-specific MS/MSD data to draw bias conclusions. In cases where no site-specific MS/MSD was requested, only the LCS data can be used to evaluate such bias.

Non-Dir. Non-dir. flag (Non-Directional Bias ) indicates that the Relative Percent Difference (RPD) (a measure of precision) among the MS and MSD data is outside the laboratory or regulatory control limit. This alerts the data user where the MS and MSD are from site-specific samples that the RPD is high due to either non-homogeneous distribution of target analyte between the MS/MSD or indicates poor reproducibility for other reasons.

If EPA SW-846 method 8270 is included herein it is noted that the target compound N-nitrosodiphenylamine (NDPA) decomposes in the gas chromatographic inlet and cannot be separated from diphenylamine (DPA). These results could actually represent 100% DPA, 100% NDPA or some combination of the two. For this reason, York reports the combined result for n-nitrosodiphenylamine and diphenylamine for either of these compounds as a combined concentration as Diphenylamine.

If Total PCBs are detected and the target aroclors reported are "Not detected", the Total PCB value is reported due to the presence of either or both Aroclors 1262 and 1268 which are non-target aroclors for some regulatory lists.

2-chloroethylvinyl ether readily breaks down under acidic conditions. Samples that are acid preserved, including standards will exhibit breakdown. The data user should take note.

Certification for pH is no longer offered by NYDOH ELAP.

Semi-Volatile and Volatile analyses are reported down to the LOD/MDL, with values between the LOD/MDL and the LOQ being "J" flagged as estimated results.

 120 RESEARCH DRIVE
 STRATFORD, CT 06615
 132-02 89th AVENUE
 RICHMOND HILL, NY 11418

 www.YORKLAB.com
 (203) 325-1371
 FAX (203) 357-0166
 ClientServices@
 Page 8 of 10



For analyses by EPA SW-846-8270D, the Limit of Quantitation (LOQ) reported for benzidine is based upon the lowest standard used for calibration and is not a verified LOQ due to this compound's propensity for oxidative losses during extraction/concentration procedures and non-reproducible chromatographic performance.

120 RESEARCH DRIVE STRATFORD, CT 06615 132-02 89th AVENUE RICHMOND HILL, NY 11418 FAX (203) 357-0166 ClientServices@ Page 9 of 10

www.YORKLAB.com (203) 325-1371



# Field Chain-of-Custody Record

York Analytical Laboratories, Inc. (YORK)'s Standard Terms & Conditions are listed on the back side of this document. This document serves as your written authorization for YORK to proceed with the analyses requested below.

Your signature binds you to YORK's Standard Terms & Conditions.

23H2187

YORK Project No.

YOUR Information	Report To:	Invoice To:	YOUR Project Number	Turn-Around Time
Company: WSP	Company: K SAME	Company ow BROOK GAF CLUB		RUSH - Next Day
Address: 500 SUMMIT LAKE DR.	Address:	Address: 1060 ORE GON ROAD		RUSH - Two Day
VAL-HALLA, NY 10595		COETLANDT MANDE, NJY 10567		RUSH - Three Day
1962-19H HID -2401	Phone.:	Phone.:	Howar Beack Colours	RUSH - Four Day
	Contact:	CENTRAL PEREZEON	CHBGC)	RUSH - Five Day
-mail:	E-mail:	O BOLF HOLLOWSPOOK, COM	YOUR PO#:	Standard (6-9 Day)
Please print clearly and legibly. All information must be complete.	on must be complete. Matrix Codes	Samples From	Report / EDD Type (circle selections)	YORK Reg. Comp.
Samples will not be logged in and the turn-around-time clock will not begin until any questions by YORK are resolved.	တ ပ	New York Kummary Report New Jersey QA Report	CT RCP EQuIS (Standard) CT RCP DQA/DUE NYSDEC EQUIS	Compared to the following Regulation(s): (please fill in)
and K. D.M.	DW - drinking water  WW - wastewater	Pennsylvania Standard Excel EDD Other.	NJDEP Reduced NJDKQP Deliverables NJDEP SRP HazSite Other	0)
Samples Collected by: (print AND sign your name)	Sample	Date/Time Sampled	Analyses Requested	Container Type No.
(AM - 18	170	8/29/23 1350 (NOTRATE -	ITELE AMMONIA	12500-UND 2
4- mg	2	1530	+12	
05-1	>	1420		7
				-
Comments:	Samples load/chilled at tim	Preservation  HCI MeOH HN  Samples lced/chilled at time of lab pickup? circle Yes or No ZnAc Ascorbic Acid	03 (0	Special instruction Field Filtered Lab to Filter
Samples Reinquished by / Rempany  Multiple Company  Samples Received by / Company	Date/Time 1. Samples Recemed by 2 8 8 20 23 3. Samples Relinquished 1.	med by Company Sate/Time (1:50) quished by Company bate/Time	2. Samples Relinquished by / Company  Samples Received by / Company	3/30 372C
. Samples Relinquished by / Company	Date/Time 4. Samples Received by / Company	Date/Time	Samples Received in LAB-by 8   30   2	8/30/23 14:20 4.0



### APPENDIX II Laboratory Reports – November 2023





**Report Number:** 23-013591/D001.R000

**Report Date:** 11/28/2023

**Purchase Order:** 

**Received:** 11/16/23 10:20 AM

Project Name: Hollowbrook Golf

Club (HBGC)

**Cover Letter** 

WSP USA 500 Summit Lake Drive, Suite 450 Valhalla New York 10595 United States of America (USA)

Dear John Benvegna,

Enclosed please find Columbia Laboratories analytical report for samples received as order number 23-013591 on 11/16/2023 at 10:20. Should you have any questions about this report or any other matter, please do not hesitate to contact us. We are here to help you.

Thank you for allowing Columbia Laboratories to be of service to you, we appreciate your business.

Sincerely,

Derrick Tanner General Manager





**Report Number:** 23-013591/D001.R000

**Report Date:** 11/28/2023

**Purchase Order:** 

**Received:** 11/16/23 10:20 AM

Project Name: Hollowbrook Golf

Club (HBGC)

Customer: WSP USA

500 Summit Lake Drive, Suite 450

Valhalla New York 10595 United States of America (USA)

Sample ID: DS-1
Sample Matrix: Water

**Laboratory ID:** 23-013591-0001-00

Evidence of Cooling: No
Temp: 3.6 °C
Relinquished by: UPS

### Sample Results

Pesticides					
Multi-Residue Pesticide Profile					
Analyte	Result	Units	Analyzed	Method	Notes
Multi-Residue Pesticide Profile	< LOQ for all analytes	μg/L	11/27/23	AOAC 2007.01 & EN 15662 (mod)	





**Report Number:** 23-013591/D001.R000

**Report Date:** 11/28/2023

**Purchase Order:** 

**Received:** 11/16/23 10:20 AM

Project Name: Hollowbrook Golf

Club (HBGC)

Customer: WSP USA

500 Summit Lake Drive, Suite 450

Valhalla New York 10595 United States of America (USA)

Sample ID: GW-1R Sample Matrix: Water

**Laboratory ID:** 23-013591-0002-00

Evidence of Cooling: No
Temp: 3.6 °C
Relinquished by: UPS

### Sample Results

Pesticides					
Multi-Residue Pesticide Profile					
Analyte	Result	Units	Analyzed	Method	Notes
Multi-Residue Pesticide Profile	< LOQ for all analytes	μg/L	11/27/23	AOAC 2007.01 & EN 15662 (mod)	





**Report Number:** 23-013591/D001.R000

**Report Date:** 11/28/2023

**Purchase Order:** 

**Received:** 11/16/23 10:20 AM

Project Name: Hollowbrook Golf

Club (HBGC)

Customer: WSP USA

500 Summit Lake Drive, Suite 450

Valhalla New York 10595

United States of America (USA)

Sample ID: GW-4
Sample Matrix: Water

**Laboratory ID:** 23-013591-0003-00

Evidence of Cooling: No

Temp: 3.6 °C

Relinquished by: UPS

### Sample Results

Pesticides					
Multi-Residue Pesticide Profile					
Analyte	Result	Units	Analyzed	Method	Notes
Multi-Residue Pesticide Profile	< LOQ for all analytes	μg/L	11/27/23	AOAC 2007.01 & EN 15662 (mod)	

### **Abbreviations**

**Limit(s) of Quantitation (LOQ):** The minimum levels, concentrations, or quantities of a target variable (e.g., target analyte) that can be reported with a specified degree of confidence.

### Units of Measure

 $\mu$ g/L = Micrograms per liter = parts per billion (ppb)

Approved Signatory

Derrick Tanner General Manager





**Report Number:** 23-013591/D001.R000

**Report Date:** 11/28/2023

**Purchase Order:** 

**Received:** 11/16/23 10:20 AM

Project Name: Hollowbrook Golf

Club (HBGC)



### P2220 Multi-Residue Pesticide Profile WSP Water

Analyte	LOQ (µg/L)
1, NAA	1.00
2,4,5-T	1.00
2,4,5-TP	1.00
2,4-D	0.50
2,4-DB	1.00
2,4-DP (Dichlorprop)	1.00
Abamectin (Avermectin)	1.00
Acephate	2.00
Acequinocyl	1.00
Acetamiprid	1.00
Acetochlor	2.00
Acifluorfen	1.00
Acrinathrin	1.00
Alachlor	2.00
Aldicarb	1.00
Aldicarb sulfone (Aldoxycarb)	1.00
Aldicarb-sulfoxide	1.00
Aldrin	1.00
Ametoctradin	1.00
	1.00
Ametryn	_
Aminocyclopyrachlor	1.00
Anilazine	3.00
Aspon	1.00
Asulam	1.00
Atrazine	1.00
Atrazine-desethyl	1.00
Azinphos-ethyl	1.00
Azinphos-methyl	1.00
Azoxystrobin	1.00
Benalaxyl	1.00
Bendiocarb	1.00
Benfluralin	1.00
Benoxacor	1.00
Bensulide	1.00
Bentazon	1.00
Benzovindiflupyr	1.00
BHC alpha isomer	1.00
BHC beta isomer	1.00
BHC delta isomer	1.00
Bifenazate	1.00
Bifenox	1.00
Bifenthrin	1.00
Binapacryl	4.00
Bioresmethrin	1.00
Bitertanol	2.00
Boscalid	0.50
Broflanilide	1.00
Bromacil	2.00
Bromophos-methyl	1.00
Bromophos-ethyl	2.00
Bromopropylate	1.00
Bromoxynil	1.00
Bromuconazole	1.00
Bupirimate	1.00
pupilillate	1.00

Analyte	LOQ (µg/L)
Buprofezin	1.00
Butachlor	1.00
Butoxycarb	1.00
Butralin	2.00
Butylate	1.00
Cadusafos	1.00
Captafol	10.00
Captan	2.00
Carbaryl	0.50
Carbendazim	1.00
Carbofuran	1.00
Carbofuran, 3-hydroxy	1.00
Carbophenothion	1.00
Carbophenothion methyl	1.00
Carboxin	1.00
Carfentrazone-ethyl	1.00
Chlorantraniliprole	0.50
Chlordane, cis-	1.00
Chlordane, trans-	1.00
Chlordimeform	1.00
Chlorfenapyr	2.00
Chlorfenson (Ovex)	1.00
Chlorfenvinphos	1.00
Chlorimuron-ethyl	1.00
Chlornitrofen (CNP)	2.00
Chlorobenzilate	1.00
Chloroneb	
Chlorothalonil	0.50
	1.00
Chlorpropham (CIPC)	
Chlorpyrifos (ethyl)	1.00
Chlorpyrifos-methyl	1.00
Chlorsulfuron	1.00
Chlorthal-dimethyl (Dacthal)	1.00
Chlorthion	2.00
Chlorthiophos	1.00
Clethodim	1.00
Clethodim sulfone	1.00
Clethodim sulfoxide	1.00
Clofentezine	1.00
Clomazone	1.00
Clopyralid	1.00
Clothianidin	1.00
Coumaphos	1.00
Crotoxyphos	1.00
Cyanazine	1.00
Cyanofenphos	1.00
Cyanophos	4.00
Cyantraniliprole	1.00
Cyazofamid	1.00
Cycloate	1.00
Cycloxydim	1.00
Cyfluthrin	3.00
Cyhalothrin, lambda	0.50

Analyte	LOQ (µg/L)
Cypermethrin	1.00
Cyprodinil	1.00
Cyromazine	1.00
DCPMU	1.00
DDD, o,p'-	1.00
DDD, p,p'-	1.00
DDE, o,p'-	1.00
DDE, p,p'-	1.00
DDT, o,p'-	1.00
DDT, p,p'-	1.00
DEF (Tribufos)	1.00
Deltamethrin	1.00
Demeton-S	2.00
Demeton-S methyl-sulfone	2.00
<u> </u>	
Demeton-s-methyl	2.00
Desmedipham	1.00
Diallate	1.00
Diazinon	1.00
Diazoxon	1.00
Dicamba (Banvel)	0.50
Dichlobenil	1.00
Dichlofenthion	1.00
Dichlofluanid	1.00
Dichlorobenzamide	1.00
Dichlorvos	1.00
Diclobutrazol	1.00
Diclofop (acid)	1.00
Diclofop-methyl	1.00
Dicloran	4.00
Dicofol, p,p'-/o,p'-	2.00
Dicrotophos	1.00
Dieldrin	1.00
Diethofencarb	1.00
Diethyltoluamide (DEET)	1.00
Difenoconazole	1.00
Diflubenzuron	1.00
Diflufenzopyr	1.00
Dimethenamid	1.00
Dimethoate	1.00
Dimethomorph	1.00
Diniconazole	1.00
Dinocap	1.00
Dinoseb (Dinitro)	1.00
Dinotefuran	1.00
Dioxathion	1.00
Diphenamid	1.00
Diphenylamine (DPA)	1.00
Disulfoton	2.00
	_
Disulfoton sulfone	1.00
Disulfoton sulfoxide	1.00
Dithianon	1.00
Dithiopyr	0.50
Diuron	1.00
DNOC	1.00

LOQ= Limit of Quantitation μg/L= microgram per Liter (ppb)

Page 1 of 3

Updated: 10.13.2023





**Report Number:** 23-013591/D001.R000

**Report Date:** 11/28/2023

**Purchase Order:** 

**Received:** 11/16/23 10:20 AM

Project Name: Hollowbrook Golf

Club (HBGC)



### P2220 Multi-Residue Pesticide Profile WSP Water

Analyte	LOQ (μg/L)
Edifenphos	1.00
Endosulfan (α isomer)	2.00
Endosulfan (β isomer)	2.00
Endosulfan sulfate	1.00
Endrin	2.00
Endrin aldehyde	2.00
EPN	1.00
EPTC	1.00
Esfenvalerate/Fenvalerate	2.00
Etaconazole	1.00
Ethaboxam	1.00
Ethalfluralin	1.00
Ethiofencarb	1.00
Ethion	1.00
Ethirimol	1.00
Ethorumesate	1.00
Ethoprophos	1.00
Ethoxyquin	1.00
Etofenprox	1.00
Etoxazole	1.00
Etridiazole	1.00
Etrimfos	1.00
Famoxadone	1.00
Famphur	1.00
Fenamidone	1.00
Fenamiphos	1.00
Fenamiphos Sulfone	1.00
Fenamiphos Sulfoxide	1.00
Fenarimol	1.00
Fenazaquin	1.00
Fenbuconazole	1.00
Fenbutatin oxide	1.00
Fenchlorphos	1.00
Fenhexamid	1.00
Fenitrothion	1.00
Fenobucarb (Baycarb)	1.00
Fenoxaprop-P-Ethyl	0.50
Fenoxycarb	1.00
Fenpropathrin	1.00
Fenpyroximate	1.00
Fenson	2.00
Fensulfothion	1.00
Fenthion	1.00
Fentnion	1.00
Fipronil	1.00
Flonicamid	1.00
Fluazifop	1.00
Fluazinam	0.50
Fluchloralin	1.00
Flucythrinate	3.00
Fludioxonil	0.50
Flufenacet	1.00
Flumioxazin	1.00
Fluometuron	1.00

Analyte	LOQ (µg/L)
Fluopicolide	1.00
Fluopyram	0.50
Fluoxastrobin	0.50
Flupyradifurone	1.00
Fluprimidol	1.00
Fluridone	1.00
Flurprimidol	1.00
Fluroxypyr (free acid)	1.00
Flusilazol	1.00
Fluthiacet Methyl	1.00
Flutolanil	0.50
Flutriafol	1.00
Fluvalinate -tau	1.00
Fluxapyroxad	0.50
	-
Folpet	2.00
Fomesafen	1.00
Fonofos	1.00
Foramsulfuron	1.00
Forchlorfenuron	1.00
Formetanate	1.00
Furathiocarb	1.00
Halosulfuron-methyl	1.00
Haloxyfop (free acid)	1.00
Heptachlor	1.00
Heptachlor epoxide	1.00
Hexachlorobenzene (HCB)	1.00
Hexaconazole	1.00
Hexazinone (Velpar)	1.00
Hexythiazox	1.00
Hydroprene	1.00
Imazalil	1.00
Imazamox	1.00
Imazapic	1.00
Imazapyr	1.00
Imazaquin	1.00
Imazethapyr	1.00
Imidacloprid	1.00
Imidoxone (Phosmet-Oxon)	1.00
Indaziflam	1.00
Indoxacarb	1.00
Iprobenfos	1.00
Iprobentos Iprodione	0.50
·	
Isazophos	1.00
Isobenzan	1.00
Isocarbophos	1.00
Isodrin	1.00
Isofenphos	1.00
Isofenphos-methyl	1.00
Isofenphos-OA	1.00
Isofetamid	1.00
Isoprocarb	1.00
Isopropalin	1.00
Isoprothiolane	1.00
Isoproturon	1.00

Analyte	LOQ (µg/L)
Isoxaben	1.00
Isoxaflutole	1.00
Kresoxim-methyl	1.00
Lactofen	2.00
Lenacil	1.00
Lindane	1.00
Linuron	1.00
Malaoxon (Malathion-o-analog)	1.00
Malathion	1.00
Mandestrobin	1.00
Mandipropamid	1.00
MCPA	1.00
МСРВ	1.00
MCPP (Mecoprop)	1.00
Mecarbam	1.00
Mefentrifluconazole	0.50
Mepanipyrim	1.00
Mesosulfuron Methyl	1.00
Mesotrione	1.00
Metalaxyl/Mefenoxam	0.50
	0.50
Metconazole  Methacrifos	
	1.00
Methamidophos	1.00
Methidathion	1.00
Methiocarb	1.00
Methiocarb sulfone	1.00
Methiocarb sulfoxide	1.00
Methomyl	1.00
Methoxychlor	1.00
Methoxyfenozide	1.00
Metobromuron	1.00
Metolachlor	1.00
Metolcarb	1.00
Metrafenone	1.00
Metribuzin	1.00
Metsulfuron-methyl	1.00
Mevinphos	1.00
Mexacarbate	1.00
MGK-264	1.00
Mirex	1.00
Molinate	1.00
Monocrotophos	1.00
Monolinuron	1.00
Myclobutanil	0.50
Naled	1.00
Napropamide	1.00
Neburon	1.00
Nicosulfuron	1.00
Nitrapyrin	2.00
Nitrapyrin Nitrofen	
	2.00
Norflurazon	1.00
Novaluron	1.00
Nuarimol	2.00
Omethoate	1.00

LOQ= Limit of Quantitation μg/L= microgram per Liter (ppb)

Page 2 of 3

Updated: 10.13.2023





**Report Number:** 23-013591/D001.R000

**Report Date:** 11/28/2023

**Purchase Order:** 

**Received:** 11/16/23 10:20 AM

Project Name: Hollowbrook Golf

Club (HBGC)



### P2220 Multi-Residue Pesticide Profile WSP Water

Analyte	LOQ (µg/L)
O-Phenylphenol	1.00
Oryzalin	1.00
Oxadiazon	1.00
Oxadixyl	1.00
Oxamyl	1.00
Oxamyl-oxime	1.00
Oxathiapiprolin	1.00
Oxychlordane	1.00
Oxydemeton-Methyl	1.00
Oxyfluorfen	1.00
Oxythioquinox	1.00
Paclobutrazol	1.00
Paraoxon-ethyl	1.00
Paraoxon-methyl	1.00
Parathion-ethyl	1.00
Parathion-methyl	3.00
PCP (Pentachlorophenol)	1.00
Penconazole	1.00
Pendimethalin	1.00
Penflufen	1.00
Pentachloroaniline (PCA)	1.00
Pentachloroanisole	1.00
Pentachlorobenzene (PCB)	1.00
Pentachlorothioanisole (PCTA)	3.00
Penthiopyrad	1.00
Permethrin	1.00
Perthane	1.00
Phenmedipham	1.00
Phenothrin	1.00
Phenthoate	1.00
Phorate	1.00
	_
Phorate OA	1.00
Phorate Sulfone	1.00
Phorate Sulfoxide	1.00
Phosalone	1.00
Phosmet	1.00
Phosphamidon	1.00
Phoxim	1.00
Picloram	1.00
Pinoxaden	1.00
Piperonyl Butoxide	1.00
Pirimicarb	1.00
Pirimiphos-Ethyl	1.00
Pirimiphos-Methyl	1.00
Pirimisulfuron-Methyl	1.00
Prallethrin	1.00
Prochloraz	1.00
Procymidone	1.00
Prodiamine	0.50
Profenofos	1.00
Profluralin	1.00
Promecarb	1.00
Prometon	1.00
	50

Analyte	LOQ (µg/L)
Prometryne	1.00
Pronamide (Propyzamide)	1.00
Propachlor	1.00
Propamocarb	1.00
Propanil	1.00
Propargite	1.00
Propazine	1.00
Propetamphos	1.00
Propham	1.00
Propiconazole	0.50
Propoxur	1.00
Propoxycarbazone sodium	1.00
Prosulfuron	1.00
Prothioconazole	1.00
Prothiofos	1.00
Pvdiflumetofen	0.50
Pymetrozine	1.00
Pyraclostrobin	0.50
·	_
Pyraflufen-ethyl Pyrazophos	1.00
· ·	
Pyrethrins	1.00
Pyridaben	1.00
Pyridate	1.00
Pyrifluquinazon	1.00
Pyrimethanil	1.00
Pyriproxifen	1.00
Pyroxasulfone	1.00
Pyroxsulam	1.00
Quinalphos	1.00
Quinclorac	1.00
Quinoxyfen	1.00
Quintozene(PCNB)	1.00
Quizalofop (free acid)	1.00
Resmethrin	1.00
Rimsulfuron	1.00
Rotenone	1.00
S-421	1.00
Saflufenacil	1.00
Sebuthylazine	1.00
Sedaxane	1.00
Sethoxydim	1.00
Simazine	1.00
Simetryn	1.00
Spinetoram	1.00
Spinosad (α, β isomers)	1.00
Spirodiclofen	1.00
Spiromesifen	1.00
Spirotetramat	1.00
Spirotetramat-enol	1.00
Spiroxamine	1.00
Sulfallate	1.00
Sulfentrazone	3.00
Sulfometuron-methyl	1.00
Sulfosulfuron	1.00

Analyte	LOQ (µg/L)
Sulfotep	1.00
Sulfoxaflor	1.00
Sulprofos	1.00
Tebuconazole	0.50
Tebufenozide	1.00
Tebuthiuron	1.00
Tecnazene	1.00
Tefluthrin	1.00
Tembotrione	1.00
Terbacil	4.00
Terbufos	1.00
Terbufos sulfone	1.00
Terbufos sulfoxide	1.00
Terbuthylazine	1.00
Terbutryn	1.00
Tertrachlorvinphos	1.00
Tetraconazole	1.00
Tetradifon	1.00
Tetramethrin	1.00
Tetrasul	1.00
Thiabendazole	1.00
Thiabendazole, 5-hydroxy	1.00
Thiacloprid	1.00
Thiamethoxam	1.00
Thifensulfuron-methyl	1.00
Thiobencarb (benthiocarb)	1.00
Thiodicarb	1.00
Thiometon	2.00
Thionazin	1.00
Thiophanate-methyl	1.00
Tolclofos-methyl	1.00
Tolfenpyrad	_
	1.00
Tolylfluanid	1.00
Topramezone	1.00
Tralkoxydim	1.00
Triadimefon	0.50
Triadimenol	0.50
Tri-allate	1.00
Triasulfuron	1.00
Triazophos	1.00
Tribenuron-methyl	1.00
Trichlorfon	1.00
Triclopyr	2.00
Trifloxystrobin	0.50
Trifloxysulfuron -sodium	1.00
Triflumizole	1.00
Trifluralin	1.00
Triflusulfuron-methyl	1.00
Triforin	1.00
Trinexapac (acid)	1.00
Trinexapac Ethyl	0.50
Triticonazole	1.00
Vinclozolin	0.50
Zoxamide	1.00

Updated: 10.13.2023

LOQ= Limit of Quantitation μg/L= microgram per Liter (ppb)

Page 3 of 3

www.columbialaboratories.com

Page 7 of 8





**Report Number:** 23-013591/D001.R000

**Report Date:** 11/28/2023

**Purchase Order:** 

Received: 11/16/23 10:20 AM

**Project Name:** Hollowbrook Golf

Club (HBGC)



### **Environmental Chain of**

Revision: 3.01 Document ( Revised: 02/20/2020 Effect



23-013591

WSP-HB

Company: WSP USA					Analysis Requested					PO Number:			
Contact: John Benvegna Address: 500 Summit Lake Drive, Ste. 450 Valhalla, New York 10595 Email: John.benvegna@wsp.com Phone: (914 ) 694-5711 Fax: ()			*0 22 2 2 2 2 2 2 2 2 2 2 2 2 2 2 2 2 2				used t		PO Number:  Project Number:  Project Name: Hollowbrook Golf Club (HBGC)  Custom Reporting: low LOQ's (< or equal to 0.5 ppb if possible  □ Report to State:  Turn¬around time: ★Standard □ Rush * □ Priority Rush *  *Ask for availability  Sampled by:				
ib	Field / Sample ID Date/T		/Time	121	17 CSC/VULIVE COU					Matrix ##	Comments		
	DS-1	11/15/23	1045	X						GW	*Custom low LOQ's (< or equal to 0.5 ppb if		
	GW-1R	21 2.1	1150	X			1				possible)		
	GW-4	1	1250	X						1	*Add additional compounds req'd -please ask Renate		
											*******PLEASE INVOICE******:  Hollowbrook Golf Club Attn: Eugene Peterson		
											1060 Oregon Road  Cortlandt Manor, New York		
											10567 Eugenep@golfhollowbrook.com 250 Amber		
											******Report to: 8435 x 7		
_	Relinquished By:	Date	Time		Rec	eived By:	Date		Time		John Benvegna, WSP-USA 8456 x 2  Lab Use Only:		
Much 6, Rtslbn 450 11/15/22 1600		Sens 1		11/6/2	3 10	:20	Evidence of cooling 10 yes   🗆 No - Temp (°C):						
										☐ Cash   I	ood condition;		

Preservative Codes: (If no preservative leave blank) HCL = "CL"; H₂SO₄ = "HS"; NHO3 = "N3"; NaOH = "NH"; ZnAc =

## Matrix Code: Drinking water (DW); Ground or Well Water (GW); Storm Water (SW); Waste Water (WW); Waste (W); Solid (S)

Samples submitted to CL with testing requirements constitute an agreement for services in accordance with the current terms of service associated with this COC. By signing "Relinquished by" you are agreeing to these terms.

12423 NE Whitaker Way Portland, OR 97230

P: (503) 254-1794 | Fax: (503) 254-1452 info@columbialaboratories.com

Page 1 of www.columbialaboratories.com



# **Technical Report**

prepared for:

### WSP USA, Inc. (White Plains, NY)

500 Summit Lake Drive, Suite 450 Valhalla NY, 10595

Attention: John Benvegna

Report Date: 11/28/2023

**Client Project ID: Hollow Brook Golf Club (HBGC)** 

York Project (SDG) No.: 23K1155

CT Cert. No. PH-0723

New Jersey Cert. No. CT005 and NY037



New York Cert. Nos. 10854 and 12058

PA Cert. No. 68-04440

Report Date: 11/28/2023

Client Project ID: Hollow Brook Golf Club (HBGC)

York Project (SDG) No.: 23K1155

### WSP USA, Inc. (White Plains, NY)

500 Summit Lake Drive, Suite 450 Valhalla NY, 10595

Attention: John Benvegna

### **Purpose and Results**

This report contains the analytical data for the sample(s) identified on the attached chain-of-custody received in our laboratory on November 16, 2023 and listed below. The project was identified as your project: **Hollow Brook Golf Club (HBGC)**.

The analyses were conducted utilizing appropriate EPA, Standard Methods, and ASTM methods as detailed in the data summary tables.

All samples were received in proper condition meeting the customary acceptance requirements for environmental samples except those indicated under the Sample and Analysis Qualifiers section of this report.

All analyses met the method and laboratory standard operating procedure requirements except as indicated by any data flags, the meaning of which are explained in the Sample and Data Qualifiers Relating to This Work Order section of this report and case narrative if applicable.

The results of the analyses, which are all reported on dry weight basis (soils) unless otherwise noted, are detailed in the following pages.

Please contact Client Services at 203.325.1371 with any questions regarding this report.

York Sample ID	Client Sample ID	<u>Matrix</u>	<b>Date Collected</b>	Date Received
23K1155-01	DS-1	<b>Ground Water</b>	11/15/2023	11/16/2023
23K1155-02	GW-1R	<b>Ground Water</b>	11/15/2023	11/16/2023
23K1155-03	GW-4	<b>Ground Water</b>	11/15/2023	11/16/2023

### General Notes for York Project (SDG) No.: 23K1155

- 1. The RLs and MDLs (Reporting Limit and Method Detection Limit respectively) reported are adjusted for any dilution necessary due to the levels of target and/or non-target analytes and matrix interference. The RL(REPORTING LIMIT) is based upon the lowest standard utilized for the calibration where applicable.
- 2. Samples are retained for a period of thirty days after submittal of report, unless other arrangements are made.
- 3. York's liability for the above data is limited to the dollar value paid to York for the referenced project.
- 4. This report shall not be reproduced without the written approval of York Analytical Laboratories, Inc.
- 5. All analyses conducted met method or Laboratory SOP requirements. See the Sample and Data Qualifiers Section for further information.
- 6. It is noted that no analyses reported herein were subcontracted to another laboratory, unless noted in the report.
- 7. This report reflects results that relate only to the samples submitted on the attached chain-of-custody form(s) received by York.

8. Analyses conducted at York Analytical Laboratories, Inc. Stratford, CT are indicated by NY Cert. No. 10854; those conducted at York Analytical Laboratories, Inc., Richmond Hill, NY are indicated by NY Cert. No. 12058.

Approved By: Oh I most

Cassie L. Mosher Laboratory Manager **Date:** 11/28/2023



### **Sample Information**

				Sample	Informa	ition						
Client Sample ID:	DS-1									York Sample	e ID: 23	K1155-01
York Project (SDG)	No.	Client	Project II	D			Matrix Collection Date/Ti		ction Date/Time	ne <u>Date Received</u>		
23K1155		Hollow Brook	Golf Club	(HBGC)			Groun	d Water	Novembe	r 15, 2023 10:4:	5 am	11/16/2023
<u>Chloride</u>					Log-in	Notes:		Sam	ple Note	es:		
Sample Prepared by Method	: EPA 300									D / //E!	D / /E!	
CAS No.	Parameter	Result	Flag	Units	Reported to LOD/MDL	LOQ	Dilution	Reference	Method	Date/Time Prepared	Date/Time Analyzed	Analyst
16887-00-6 <b>Chloride</b>		57.1		mg/L	0.690	5.00	10	EPA 300.0 Certifications:	CTDOH-P	11/28/2023 06:29 PH-0723,NELAC-NY1	11/28/2023 06:29 0854,NJDEP-CT005,	NJO PADEP-68-04
Nitrate as N Sample Prepared by Method	· EDA 300				Log-in	Notes:		Sam	ple Note	<u>es:</u>		
CAS No.	Parameter	Result	Flag	Units		Reported to	Dilution	Reference	Mathad	Date/Time Prepared	Date/Time Analyzed	Analyst
14797-55-8 Nitrate as		0.420	Tiag	mg/L		0.0500	1	EPA 300.0 Certifications:		11/17/2023 01:15	11/17/2023 01:15	NJO
Nitrite as N					Log-in	Notes:			ple Note	Y10854,CTDOH-PH- es:	0/23,NJDEP-C1005,	PADEP-68-04
Sample Prepared by Method	: EPA 300											
CAS No.	Parameter	Result	Flag	Units		Reported to LOQ	Dilution	Reference	Method	Date/Time Prepared	Date/Time Analyzed	Analyst
14797-65-0 Nitrite as 1	N	ND		mg/L		0.0500	1	EPA 300.0 Certifications:	NELAC-N	11/17/2023 01:15 Y10854,CTDOH-PH-0	11/17/2023 01:15 0723,PADEP-68-0444	NJO 40
Ammonia Nitrogei	n as N				Log-in	Notes:		<u>Sam</u>	ple Note	es:		
Sample Prepared by Method	: Analysis Preparation											
CAS No.	Parameter	Result	Flag	Units		Reported to	Dilution	Reference	Method	Date/Time Prepared	Date/Time Analyzed	Analyst
7664-41-7 Ammonia	Nitrogen as N	ND		mg/L		0.0500	1	SM 4500-NH3 Certifications:		11/20/2023 15:09 Y10854,CTDOH-PH-0	11/21/2023 11:33 0723,NJDEP-CT005,J	TCD PADEP-68-044
Phosphorous, total	<u>l</u>				Log-in	Notes:		Sam	ple Note	es:		
Sample Prepared by Method	: Analysis Preparation									D 4 //E'	D / /T'	
CAS No.	Parameter	Result	Flag	Units		Reported to LOQ	Dilution	Reference	Method	Date/Time Prepared	Date/Time Analyzed	Analyst
Phosphoro	ous, Total as P	ND		mg/L		0.050	1	SM 4500-P B5/ Certifications:		11/17/2023 14:44 Y10854,CTDOH-PH-C	11/17/2023 21:27 0723,NJDEP-CT005,I	SMK PADEP-68-044
Total Dissolved Sol	lids				Log-in	Notes:		Sam	ple Note	es:		
Sample Prepared by Method:					-					_		
CAS No.	Parameter	Result	Flag	Units		Reported to	Dilution	Reference	Method	Date/Time Prepared	Date/Time Analyzed	Analyst
Total Diss	solved Solids	152		mg/L		10.0	1	SM 2540C-201	5	11/18/2023 23:59	11/18/2023 23:59	AA
								Certifications:	NELAC-N	Y10854,CTDOH-PH-	0723,NJDEP-CT005,	PADEP-68-04

 120 RESEARCH DRIVE
 STRATFORD, CT 06615
 132-02 89th AVENUE
 RICHMOND HILL, NY 11418

 www.YORKLAB.com
 (203) 325-1371
 FAX (203) 357-0166
 ClientServices@
 Page 4 of 9



### **Sample Information**

GW-1R **Client Sample ID:** York Sample ID: 23K1155-02 York Project (SDG) No. Client Project ID Matrix Collection Date/Time Date Received Hollow Brook Golf Club (HBGC) November 15, 2023 11:50 am 23K1155 Ground Water 11/16/2023 **Log-in Notes:** Sample Notes: Chloride Sample Prepared by Method: EPA 300 Date/Time Date/Time Reported to CAS No. Parameter Result Flag Units Reference Method Analyzed Dilution Prepared Analyst LOD/MDL LOO Chloride 11/17/2023 01:46 11/17/2023 01:46 16887-00-6 26.5 mg/L 0.0690 0.500 EPA 300.0 NJO Certifications: CTDOH-PH-0723,NELAC-NY10854,NJDEP-CT005,PADEP-68-04 **Log-in Notes: Sample Notes:** Nitrate as N Sample Prepared by Method: EPA 300 Date/Time Date/Time Reported to Result Flag Dilution Analyzed CAS No. Parameter Units Reference Method Prepared Analyst LOQ 11/17/2023 01:46 11/17/2023 01:46 14797-55-8 ND mg/L 0.0500 EPA 300.0 NJO Nitrate as N Certifications: NELAC-NY10854 CTDOH-PH-0723 NIDEP-CT005 PADEP-68-044 **Log-in Notes: Sample Notes:** Nitrite as N Sample Prepared by Method: EPA 300 Date/Time Date/Time Reported to CAS No. Parameter Result Flag Units Dilution Reference Method Prepared Analyzed Analyst ĹOQ 11/17/2023 01:46 11/17/2023 01:46 14797-65-0 Nitrite as N ND mg/L 0.0500 EPA 300 0 NIO Certifications: NELAC-NY10854,CTDOH-PH-0723,PADEP-68-04440 **Log-in Notes:** Sample Notes: Ammonia Nitrogen as N Sample Prepared by Method: Analysis Preparation Date/Time Date/Time Reported to Analyzed CAS No. Result Flag Reference Method Parameter Units Dilution Prepared Analyst 7664-41-7 11/21/2023 11:33 Ammonia Nitrogen as N mg/L 0.0500 SM 4500-NH3 D 11/20/2023 15:09 TCD 1.12 Certifications: NELAC-NY10854,CTDOH-PH-0723,NJDEP-CT005,PADEP-68-04 **Log-in Notes: Sample Notes:** Phosphorous, total Sample Prepared by Method: Analysis Preparation Date/Time Date/Time Reported to CAS No. Parameter Result Flag Units ĹOQ Dilution Reference Method Prepared Analyzed Analyst Phosphorous, Total as P 11/17/2023 14:44 11/17/2023 21:27 mg/L SM 4500-P B5/E SMK 2.3 0.25 NELAC-NY10854 CTDOH-PH-0723 NIDEP-CT005 PADEP-68-04 Certifications: **Log-in Notes: Total Dissolved Solids Sample Notes:** Sample Prepared by Method: % Solids Prep Date/Time Date/Time Reported to CAS No. **Parameter** Result Flag Units Dilution Reference Method Prepared Analyzed Analyst **Total Dissolved Solids** 11/18/2023 23:59 mg/L 10.0 SM 2540C-2015 11/18/2023 23:59 220 NELAC-NY10854,CTDOH-PH-0723,NJDEP-CT005,PADEP-68-04

 120 RESEARCH DRIVE
 STRATFORD, CT 06615
 132-02 89th AVENUE
 RICHMOND HILL, NY 11418

 www.YORKLAB.com
 (203) 325-1371
 FAX (203) 357-0166
 ClientServices@
 Page 5 of 9



### **Sample Information**

GW-4 **Client Sample ID:** York Sample ID: 23K1155-03 York Project (SDG) No. Client Project ID Matrix Collection Date/Time Date Received Hollow Brook Golf Club (HBGC) November 15, 2023 12:50 pm 23K1155 Ground Water 11/16/2023 **Log-in Notes:** Sample Notes: Chloride Sample Prepared by Method: EPA 300 Date/Time Date/Time Reported to CAS No. Parameter Result Flag Units Reference Method Analyzed Dilution Prepared Analyst LOD/MDL LOO 11/28/2023 06:50 16887-00-6 Chloride 11/28/2023 06:50 mg/L 0.690 5.00 EPA 300.0 NJO 58.2 Certifications: CTDOH-PH-0723,NELAC-NY10854,NJDEP-CT005,PADEP-68-04 **Log-in Notes: Sample Notes:** Nitrate as N Sample Prepared by Method: EPA 300 Date/Time Date/Time Reported to Result Flag Dilution Analyzed CAS No. Parameter Units Reference Method Prepared Analyst LOQ 14797-55-8 Nitrate as N EPA 300.0 11/17/2023 02:27 11/17/2023 02:27 NJO 0.940 mg/L 0.0500 NELAC-NY10854,CTDOH-PH-0723,NJDEP-CT005,PADEP-68-04 Certifications **Log-in Notes: Sample Notes:** Nitrite as N Sample Prepared by Method: EPA 300 Date/Time Date/Time Reported to Units Reference Method CAS No. Parameter Result Flag ĹOQ Dilution Prepared Analyzed Analyst 14797-65-0 0.0500 EPA 300 0 11/17/2023 02:27 11/17/2023 02:27 Nitrite as N ND mg/L NIO Certifications: NELAC-NY10854.CTDOH-PH-0723.PADEP-68-04440 **Log-in Notes:** Sample Notes: Ammonia Nitrogen as N Sample Prepared by Method: Analysis Preparation Date/Time Date/Time Reported to Flag Result Dilution Reference Method Analyzed CAS No. Parameter Units Prepared Analyst ĹOQ 7664-41-7 Ammonia Nitrogen as N mg/L SM 4500-NH3 D 11/20/2023 15:09 11/21/2023 11:33 TCD 0.351 NELAC-NY10854,CTDOH-PH-0723,NJDEP-CT005,PADEP-68-04 **Log-in Notes: Sample Notes:** Phosphorous, total Sample Prepared by Method: Analysis Preparation Date/Time Date/Time Reported to CAS No. Parameter Result Flag Units Dilution Reference Method Prepared Analyzed Analyst Phosphorous, Total as P SM 4500-P B5/E 11/17/2023 14:44 11/17/2023 21:27 mg/L SMK 2.5 0.25 NELAC-NY10854,CTDOH-PH-0723,NJDEP-CT005,PADEP-68-04 Certifications: **Log-in Notes: Sample Notes: Total Dissolved Solids** Sample Prepared by Method: % Solids Prep Date/Time Date/Time Reported to CAS No. Result Flag Reference Method Analyzed Units Dilution Prepared Analyst LOQ **Total Dissolved Solids** SM 2540C-2015 11/18/2023 23:59 11/18/2023 23:59 mg/L 10.0 247 Certifications: NELAC-NY10854,CTDOH-PH-0723,NJDEP-CT005,PADEP-68-04

 120 RESEARCH DRIVE
 STRATFORD, CT 06615
 ■ 132-02 89th AVENUE
 RICHMOND HILL, NY 11418

 www.YORKLAB.com
 (203) 325-1371
 FAX (203) 357-0166
 ClientServices@
 Page 6 of 9



120 RESEARCH DRIVE STRATFORD, CT 06615 www.YORKLAB.com (203) 325-1371



### Sample and Data Qualifiers Relating to This Work Order

QM-07 The spike recovery was outside acceptance limits for the MS and/or MSD. The batch was accepted based on acceptable LCS recovery.

### **Definitions and Other Explanations**

* A	Analyte is not certified or the state of the samples origination does not offer certification for the Analyte.
-----	--

ND NOT DETECTED - the analyte is not detected at the Reported to level (LOQ/RL or LOD/MDL)

RL REPORTING LIMIT - the minimum reportable value based upon the lowest point in the analyte calibration curve.

LIMIT OF QUANTITATION - the minimum concentration of a target analyte that can be reported within a specified degree of confidence. This is the LOO lowest point in an analyte calibration curve that has been subjected to all steps of the processing/analysis and verified to meet defined criteria. This is based upon current NELAC/TNI Standards and applies to all analyses.

LIMIT OF DETECTION - a verified estimate of the minimum concentration of a substance in a given matrix that an analytical process can reliably detect. This is based upon NELAC 2009 Standards and applies to all analyses conducted under the auspices of EPA SW-846.

METHOD DETECTION LIMIT - a statistically derived estimate of the minimum amount of a substance an analytical system can reliably detect with a MDL 99% confidence that the concentration of the substance is greater than zero. This is based upon 40 CFR Part 136 Appendix B and applies only to EPA

600 and 200 series methods. This indicates that the data for a particular analysis is reported to either the LOD/MDL, or the LOQ/RL. In cases where the "Reported to" is located

above the LOD/MDL, any value between this and the LOQ represents an estimated value which is "J" flagged accordingly. This applies to volatile and semi-volatile target compounds only.

Not reported NR

LOD

RPD Relative Percent Difference

Wet The data has been reported on an as-received (wet weight) basis

Low Bias Low Bias flag indicates that the recovery of the flagged analyte is below the laboratory or regulatory lower control limit. The data user should take note that this analyte may be biased low but should evaluate multiple lines of evidence including the LCS and site-specific MS/MSD data to draw bias conclusions. In cases where no site-specific MS/MSD was requested, only the LCS data can be used to evaluate such bias.

High Bias flag indicates that the recovery of the flagged analyte is above the laboratory or regulatory upper control limit. The data user should take High Bias note that this analyte may be biased high but should evaluate multiple lines of evidence including the LCS and site-specific MS/MSD data to draw bias conclusions. In cases where no site-specific MS/MSD was requested, only the LCS data can be used to evaluate such bias.

Non-Dir. Non-dir. flag (Non-Directional Bias ) indicates that the Relative Percent Difference (RPD) (a measure of precision) among the MS and MSD data is outside the laboratory or regulatory control limit. This alerts the data user where the MS and MSD are from site-specific samples that the RPD is high due to either non-homogeneous distribution of target analyte between the MS/MSD or indicates poor reproducibility for other reasons.

If EPA SW-846 method 8270 is included herein it is noted that the target compound N-nitrosodiphenylamine (NDPA) decomposes in the gas chromatographic inlet and cannot be separated from diphenylamine (DPA). These results could actually represent 100% DPA, 100% NDPA or some combination of the two. For this reason, York reports the combined result for n-nitrosodiphenylamine and diphenylamine for either of these compounds as a combined concentration as Diphenylamine.

If Total PCBs are detected and the target aroclors reported are "Not detected", the Total PCB value is reported due to the presence of either or both Aroclors 1262 and 1268 which are non-target aroclors for some regulatory lists.

2-chloroethylvinyl ether readily breaks down under acidic conditions. Samples that are acid preserved, including standards will exhibit breakdown. The data user should take note.

Certification for pH is no longer offered by NYDOH ELAP.

Semi-Volatile and Volatile analyses are reported down to the LOD/MDL, with values between the LOD/MDL and the LOQ being "J" flagged as estimated results.

For analyses by EPA SW-846-8270D, the Limit of Quantitation (LOQ) reported for benzidine is based upon the lowest standard used for calibration and is not a verified LOQ due to this compound's propensity for oxidative losses during extraction/concentration procedures and non-reproducible chromatographic performance.

STRATFORD, CT 06615 **RICHMOND HILL, NY 11418** 120 RESEARCH DRIVE 132-02 89th AVENUE FAX (203) 357-0166 ClientServices@

Page 8 of 9

www.YORKLAB.com (203) 325-1371

# TO YOUR AND THE THE

# Field Chain-of-Custody Record

York Analytical Laboratories, Inc. (YORK)'s Standard Terms & Conditions are listed on the back side of this document. This document serves as your written authorization for YORK to proceed with the analyses requested below. Your signature binds you to YORK's Standard Terms & Conditions.

s document. 23/R1146

**Turn-Around Time** Š. Compared to the following Special Instruction YORK Reg. Comp. PFAS Standard is 7-10 Day Regulation(s): (please fill in) 1.500 mi P. H2504 2 Standard (6-9 Day) l of 25 RUSH - Three Day Container Type RUSH - Next Day RUSH - Two Day RUSH - Four Day RUSH - Five Day Field Filtered Lab to Filter 123 2000 Page How BROOK GOL CLUB NJDEP SRP HazSite I EQuIS (Standard) www.yorklab.com 800-306-YORK CT RCP DQA/DUE NYSDEC EQuIS YOUR Project Number NaOH YOUR Project Name Report / EDD Type (circle selections) PHOS Preservation: (check all that apply) NJDEP Reduced NJDKQP AMMONIA (4B6C H2SO4 X TOT. es Received in LAB by Analyses Requested Deliverables YOUR PO#: 707 CT RCP HN03 NITRATE-NITRITE NY ASP B Package Other: Ascorbic Acid COEFLANDT MANDE, NY 10567 EUGENEP @ COLFHOLLOWED OK, COM Standard Excel EDD CHUDEIDE Meliow BROOK GOA CLUB clientservices@yorklab.com Summary Report MeOH Address: 1000 ORECON ROAD QA Report CMDP PELERSON Samples iced/chilled at time of lab pickup? circle Yes or No ZnAc Invoice To: 오 1045 1150 1250 Date/Time Sampled Samples From Contact: EU GENE Pennsylvania Connecticut New Jersey 120 Research Drive Stratford, CT 06615 132-02 89th Ave Queens, NY 11418 56 Church Hill Rd. #2 Newtown, CT 06470 11/15/23 New York Other: Samples Relinquished by / Company Samples Received by / Company Ranner DW - drinking water Matrix Codes Sample Matrix GW - groundwater WW - wastewater Other SAME S - soil / solid 10-0 Report To: Samples will not be logged in and the turn-around-time clock will not Rich Please print clearly and legibly. All information must be complete. Samples Collected by: (print AND sign your name) 11/16/23 Address MICHAEL K. DE FELICE Contact: 9/11 -mail. begin until any questions by YORK are resolved. Sample Identification K. anh STILL BENNECNA BEST CON ddress: 500 SUMMIT LAKE DE. 10595 60-1R \$5m CE . 1 YOUR Information 1962-197 416 -296 Samples Relinquished by / Company Samples Relinquished by / Company Kamen will VACHACLA, NY Mur 6 apply . Samples Received by / Company 250 Comments:

### § XXXX. INDIAN BROOK-CROTON GORGE INTER-MUNICIPAL WATERSHED PROTECTION OVERLAY DISTRICT (WPOD) TOWN OF CORTLANDT

- A. Findings and purpose. The purpose of the Indian Brook-Croton Gorge Inter-Municipal Watershed Protection Overlay District is to protect the health and welfare of residents living within the boundaries of the of the Indian Brook-Croton Gorge Watershed by minimizing the potential for groundwater and surface water contamination and taking steps to limit the severity of resource degradation. The Indian Brook-Croton Gorge Watershed encompasses portions of five municipalities including the Towns of Cortlandt, New Castle, and Ossining, and the Villages of Croton-on-Hudson and Ossining. Since the actions of upstream municipalities can have as much of an impact on a downstream municipality's land and water resources as those actions carried out locally, a commitment from all municipalities within a watershed is critical to protecting the health of its resources. The intent of this ordinance is to create a partnership for the comprehensive management of the Indian Brook-Croton Gorge Watershed by creating provisions for:
  - 1. Protecting and restoring the natural resources, most significantly the Croton River, Indian Brook Reservoir, existing wetlands and groundwater drinking sources; and
  - 2. Developing and implementing stormwater management practices that will improve water quality; and
  - 3. Promoting sustainable development through land use and environmental regulations; and
  - 4. Preserving and protecting fish, wildlife, and significant habitat; and
  - 5. Educating the public.

### B. Definitions.

For purposes of this §XXX, the following definitions shall apply:

Agricultural Animal Waste: Manure and other animal waste derived from agricultural industries.

**Aquifer:** A consolidated or unconsolidated geologic formation, group of formations or part of a formation capable of yielding a significant or economically useful amount of groundwater to wells, springs or infiltration galleries.

**Battery Energy Storage System:** A rechargeable energy storage system consisting of batteries, battery chargers, controls, power conditioning systems and associated electrical equipment. The system is typically used to provide standby or emergency power, an uninterruptable power supply, load shedding, load sharing, smoothing and dispatching of intermittent renewable energy sources, or similar capabilities. A battery energy storage system is classified as a Tier 1, Tier 2, or Tier 3 Battery Energy Storage System as follows:

- A. Tier 1 Battery Energy Storage Systems include either:
  - a) Battery energy storage systems for one to two family residential dwellings within or outside the structure with an aggregate energy capacity that shall not exceed:
    - 1. 40 kWh within utility closets and storage or utility spaces
    - 2. 80 kWh in attached or detached garages and detached accessory structures
    - 3. 80 kWh on exterior walls
    - 4. 80 kWh outdoors on the ground
  - b) Other battery energy storage systems with an aggregate energy capacity less than or

equal to the threshold capacity listed in Table 1.

Battery Technology	Capacity
Flow batteries	20 Kwh
Lead acid, all types	70 Kwh
Lithium, all types	20 Kwh
Nickel cadmium (Ni-Cd)	70 Kwh
Nickel metal hydride (Ni-MH)	70 Kwh
Other battery technologies	10 Kwh

- B. Tier 2 Battery Energy Storage Systems include battery energy storage systems that are not included in Tier 1, have an aggregate energy capacity greater than the threshold capacity listed in Table 1, and have an aggregate energy capacity less than 600 kWh.
  - C. Tier 3 Battery Energy Storage Systems include all the following:
    - a) Battery energy storage systems with an aggregate energy capacity greater than or equal to 600kWh
    - b) Battery energy storage systems with more than one storage battery technology is provided in a room or indoor area

**Chloride Salt:** Any bulk quantities of chloride compounds and other deicing compounds intended for application to roads, including mixes of sand and chloride compounds in any proportion where the chloride compounds constitute over 8% of the mixture. A bulk quantity of chloride compounds means a quantity of 1,000 pounds or more but does not include chloride compounds in a solid form, including granules, which are packaged in waterproof bags or containers which do not exceed 100 pounds each.

**Building Inspector:** The Building Inspector of the Town of Cortlandt.

**Discharge:** Any intentional or unintentional action or omission in the releasing, spilling, leaking, pumping, pouring, emitting, emptying, or dumping into the waters of the *municipality* or onto lands from which the discharged substances or material might flow or drain into said waters, or into waters outside the jurisdiction of the municipality, when damage may result to the lands, waters, or natural resources within the jurisdiction of the municipality.

**Fertilizer:** Any commercially produced mixture generally containing phosphorous, nitrogen and potassium which is applied to the ground to increase nutrients to plants.

**Generator of Hazardous Waste:** Any person or site whose act or process produces hazardous waste.

**Groundwater:** Water contained in interconnected pores and fractures in the saturated zone in an aquifer.

**Hazardous Substance:** Any material, including any substance, waste, or combination thereof, which because of its quantity, concentration, or physical, chemical, or infectious characteristics may cause, or significantly contribute to, a substantial present or potential hazard to human health, safety, property, or the environment when improperly treated, stored, transported, disposed of, or otherwise managed and as defined in Chapter 263 Storm Sewers of the Town of Cortlandt Town Code.

**Hazardous Waste:** See 6 NYCRR Part 371 and amendments thereto for the identification and listing of hazardous wastes.

**Herbicide:** Any substance or mixture of substances intended to prevent, destroy, repel, or mitigate any weed, including those substances defined as herbicides pursuant to Environmental Conservation Law § 33-0101, and amendments thereto.

**Low Impact Development (LID)**: refers to systems and practices that use or mimic natural processes that result in the infiltration, evapotranspiration or use of stormwater in order to protect water quality and associated aquatic habitat.

Manure: Animal feces and urine.

**Mining:** Any operation which involves the breaking of the earth's surface for the purpose of extracting and removing raw natural materials (such as topsoil) from the premises for the purpose of sale or off-premises use.

**Municipal Water Supply:** Aquifers and watersheds within the Indian Brook-Croton Gorge Watershed that serve as water sources for municipal water systems.

**Municipal Water System:** A water system which provides piped water to the public for human consumption as defined and regulated by 10 NYCRR Subpart 5-1.

**Natural Recharge**: The replenishment of underground water reserves.

**Non-point Discharge:** Discharges of pollutants not subject to SPDES (State Pollutant Discharge Elimination System) permit requirements.

**Overlay Map:** The overlay map showing the boundaries of the Indian Brook-Croton Gorge Watershed Protection Overlay District.

**Pest:** Any insect, rodent, fungus or weed; or any other form of terrestrial or aquatic plant or animal life or virus, bacteria or other microorganism (except viruses, bacteria or other microorganisms on or in living man or other living animals) which the Commissioner of Environmental Conservation declares to be a pest as provided in Environmental Conservation Law § 33-0101.

**Pesticide:** Any substance or mixture of substances intended to prevent, destroy, repel, or mitigate any pest, including any substances defined as pesticides pursuant to Environmental Conservation Law § 33-0101 et seq. and amendments thereto.

**Petroleum:** Oil or petroleum of any kind and in any form including but not limited to oil, petroleum fuel oil, oil sludge, oil refuse, oil mixed with other waste, crude oil, gasoline, and kerosene, as defined in 6 NYCRR Part 597.1(7) and amendments thereto.

**Point Source Discharge:** Pollutants discharged from a point source as defined in Environmental Conservation Law §17-0105 and amendments thereto.

**Pollutant:** Any material or byproduct determined or suspected to be hazardous to human health or the environment as defined in Environmental Conservation Law §17-0105 and as defined in as defined in Chapter 263 Storm Sewers of the Town of Cortlandt Town Code.

**Solar Farms:** A tier three energy system as defined in Chapter 255 Solar Energy Systems of the Town of Cortlandt Town Code.

Solid Waste: Includes all manner of useless or unwanted or discharged solid or semisolid nontoxic,

domestic, commercial, industrial, institutional, construction and demolition waste materials, except hazardous, toxic, chemical, human or rendering wastes.

**State Pollutant Discharge Elimination System ("SPDES"):** The system established pursuant to Article 17 Title 8 of Environmental Conservation Law for issuance of permits authorizing discharges to the waters of the state of New York.

**Steep Slopes:** Within the Watershed Protection Overlay District a steep slope is defined as any slope greater than 15 percent and as defined in Chapter 259 Steep Slopes in the Town of Cortlandt Town Code.

**Stormwater Hotspots:** a land use or activity that generates higher concentrations of hydrocarbons, trace metals, or toxicants than are found in typical stormwater runoff, based on monitoring studies. For purposes of the Indian Brook Croton Gorge Watershed Protection Overlay District, the following land uses, and activities are deemed stormwater hotspots:

- Vehicle salvage yards and recycling facilities
- Vehicle fueling stations
- Vehicle service and maintenance facilities
- Vehicle and equipment cleaning facilities
- Fleet storage areas (bus, truck, etc.)
- Industrial sites
- Marinas (service and maintenance)
- Outdoor liquid container storage
- Outdoor loading/unloading facilities
- Public works storage areas
- Facilities that generate or store hazardous materials
- Commercial container nursery
- Other land uses and activities as designated by an appropriate review authority

**Stormwater Pollution Prevention Plan (SWPPP)**: A plan for controlling stormwater runoff and pollutants from a site during and after construction activities as defined in Chapter 262 Stormwater Management and Erosion and Sediment Control of the Town of Cortlandt Town Code.

**Surface Waters of the State of New York:** Lakes, bays, sounds, ponds, impounding reservoirs, springs, wells, rivers, streams, creeks, estuaries, marshes, inlets, canals, the Atlantic Ocean within the territorial seas of the State of New York and all other bodies of surface water, natural or artificial, inland or coastal, fresh or salt, public or private (except those private waters that do not combine or effect a junction with natural surface or underground waters), which are wholly or partially within or bordering the state or within its jurisdiction. Storm sewers and waste treatment systems, including treatment ponds or lagoons which also meet the criteria of this definition, are not waters of the state. This exclusion applies only to man-made bodies of water which neither were originally created in waters of the state (such as a disposal area in wetlands) nor resulted from impoundment of waters of the state.

**Wastewater:** Water that is not stormwater, is contaminated with pollutants and is or will be discarded as defined in Chapter 263 Storm Sewers of the Town of Cortlandt Town Code.

**Wastewater Treatment System:** Any treatment plant, sewer, disposal field, lagoon, pumping station, septic system, collection and distribution pipes, on-site disposal systems and seepage units, constructed drainage ditch or surface water intercepting ditch, or other system not specifically mentioned in this definition, installed for the purpose of transport, treatment, neutralization,

stabilization, storage, or disposal of wastewater and as defined in Chapter

**Water body:** Any body of water which exists at least three months of the year as defined in Chapter 179. Freshwater Wetlands, Water Bodies and Watercourses.

**Watercourse.** Any identifiable channel through which water flows continuously or intermittently as defined in Chapter 179. Freshwater Wetlands, Water Bodies and Watercourses of the Town of Cortlandt Town Code.

**Watershed.** The geographic region within which water drains to a particular wetland, water body, or watercourse as defined in Chapter 179. Freshwater Wetlands, Water Bodies and Watercourses.

Watershed Protection Overlay District: Indian Brook-Croton Gorge Inter-Municipal Watershed Protection Overlay District. The Watershed for specific municipal water supplies, as designated on the official Watershed Protection Overlay District Map[1] and described in § XXX-3 of this chapter.

**Water Supply:** The groundwater resources of the watershed, or the groundwater resources used for a particular well or community water system in the Indian Brook-Croton Gorge watershed.

**Well:** Any present or future artificial excavation used as a source of public or private water supply which derives water from the interstices of the rocks or soils which it penetrates including bored wells, drilled wells, driven wells, infiltration galleries, and trenches with perforated piping, but excluding ditches or tunnels, used to convey groundwater to the surface.

**Wellhead Buffer:** An area surrounding a municipal water system well, designated as a critical area for protecting the well, created by a two hundred foot radius around each protected well.

**Wetland Buffer Areas:** An area surrounding a wetland, watercourse or water body that is subject to the regulations specified herein. Within the Indian-Brook Croton Gorge Watershed Protection Overlay District it is defined as the land area within 150 linear feet along the surface, away from, and around the perimeter of the outermost boundary of a wetland or watercourse or water body. A buffer is intended to provide protection from human activity and other encroachment associated with development.

### C. Applicability.

- The provisions of this section shall be applicable to all new land use, construction, or subdivision. Existing land use, construction, improvements and subdivisions within the Indian Brook-Croton Gorge Inter-Municipal Watershed Protection Overlay District. Existing land use, construction, improvements and subdivision initiated or completed prior to the effective date of adoption of this chapter are not subject to the requirements herein.
- 2. These prohibitions, restrictions, and principles shall be applied within the Watershed Protection Overlay District through the existing building permit, site plan review, and code enforcement procedures of each municipality in the Indian Brook-Croton Gorge Inter-Municipal Watershed Protection Overlay District by its officers and boards. Additionally, all development in the watershed shall be in accordance with New York State Department of Environmental Conservation regulations related to environmental protection and stormwater management.

- Site plan review by the agency having approving jurisdiction is required for all new activities or
  property uses in the Watershed Protection Overlay District, except one- and two-family
  residences, and shall take into consideration the requirements and principles outlined in this
  chapter.
- 4. Within the Watershed Protection Overlay District, all major subdivisions shall be designed as a conservation/cluster subdivision with a minimum of 30% of the parcel permanently preserved. Town Board authorization of a cluster subdivision proposed within the WPOD is not required.

### D. Boundaries.

- 1. The boundaries Indian Brook-Croton Gorge Inter-Municipal Watershed Protection Overlay District is established on a map entitled "Indian Brook-Croton Gorge Inter-Municipal Watershed Protection Overlay District, Westchester County, NY 2023" (watershed map), which is adopted simultaneously herein. The areas included encompass the entire watersheds of Indian Brook and the Croton Gorge and their tributaries which are sub-watersheds of the larger Croton Bay Watershed. The Indian Brook-Croton Gorge Watershed includes watersheds and aquifers that function as sources of supply for municipal water systems. The particular municipal water supplies protected under this chapter include:
  - i. <u>Indian Brook Reservoir/Indian Brook Basin</u> serves as a drinking water source for portions of the Town and Village of Ossining, and portions of the Town of New Castle
  - ii. <u>Croton Gorge Basin and Croton River Aquifer</u> a water source for the Village of Croton-on-Hudson water system and a water source for individual wells within portions of the Town of Cortlandt and the Town of New Castle.
- 2. Where uncertainty exists as to the boundaries shown on the Watershed Map, the following shall apply:
  - i. Where area boundaries are indicated as approximately following a street, railroad, or highway line or centerlines thereof, such lines shall be construed as said boundaries.
  - ii. Where area boundaries are indicated as approximately following lot lines, such lot lines shall be construed to be said boundaries. However, a survey plat prepared by a registered land surveyor may be submitted to the municipality as evidence that one or more properties along these boundaries do not lie within the protected area.
  - iii. Where the boundaries lie at a scaled distance of more than 25 feet from any parallel lot line, the boundaries shall be determined by use of the scale appearing on the watershed map.
  - iv. Where the boundaries lie at a scaled distance of less than 25 feet from any parallel lot line, the boundaries shall be construed to be the lot line.
  - v. When a large parcel is bisected by the boundary, the applicant may submit a detailed topographical map of the property as documentation of those portions of the property that are within as well as outside the boundary.
  - vi. Where other uncertainty exists, the authorized Approval Agency shall interpret the Watershed Map as to location of such boundaries. The municipality may, at the applicant's expense, consult with agencies or others in determination of a project's location within a protected area and applicability of these standards.

- **C. Effect of district**. Within the WPOD, all underlying land use district rules remain in effect, except as they are specifically modified by this Chapter. In case of a conflict between this Chapter and the underlying use regulations, the more restrictive shall control. Nothing in this Chapter shall be construed to allow uses that are not permitted by the underlying land use district.
- **D. Prohibited uses and practices.** The following uses shall be prohibited in the WPOD District:
  - 1. Disposal of hazardous material or solid waste.
  - 2. Treatment of hazardous material, except remediation programs authorized by a government agency for treating hazardous material that existed on the site prior to the adoption of this land use law
  - 3. The creation or manufacturing of any hazardous materials
  - 4. Dry cleaning, dyeing, printing, photo processing, and any other business that stores, uses, or disposes of hazardous material, unless all facilities and equipment are designed and operated to prevent the release or discharge of hazardous material.
  - 5. Disposal of septage or septic sludge
  - 6. Automobile service and gas filling stations
  - 7. New underground storage of petroleum
  - 8. Petroleum product pipelines
  - 9. Solar Farms
  - 10. Vehicle Storage Yards/Truck terminals
  - 11. Contractor's Yards
  - 12. The bulk storage of deicing salt, except in municipally-approved impervious structures
  - 13. Installation of dams, water diversions, and stream channelization except undertaken directly in relationship to drinking water resources.
  - 14. Clearing of more than 30,000 square feet of vegetation without a site plan approval.
  - 15. Landfill of domestic, industrial, construction and demolition, or hazardous materials.
  - 16. Junkyards
  - 17. Land spreading of sludge or ash, including domestic wastewater or waste industrial process material, except for ash from individual residential heating equipment.
  - 18. New dry wells directly connected to any floor drain, garage drain, wash basin or sink.
  - 19. New fuel storage facilities in any amount greater than 660 gallons.
  - 20. Commercial trash containers and dumpsters which are not under a roof or which are located so that leachate from the receptacle could escape unfiltered and untreated.
  - 21. Any mining activities including consolidated and solution mining activities, unless permitted by the New York State Department of Environmental Conservation
  - 22. Point source discharges, other than discharges authorized by permits issued by the New York State Department of Environmental Conservation.
  - 23. Tier 3 Battery Energy Storage Systems

### E. Performance criteria.

1. All construction activities (as defined by the agency having approving jurisdiction) that involve soil disturbances greater than 5,000 sf shall comply with the New York State Department of Environmental Conservation (NYSDEC) Stormwater Manual dated 2014. All construction activities shall be required to meet the standards set forth in the SPDES General Permit for construction activities that involve soil disturbances greater than 5,000 sf and all stormwater pollution prevention plans shall meet water quantity and quality controls for all new impervious surfaces as outlined below.

- 2. Any new construction activity which creates new impervious surfaces greater than 1,000 sf shall be treated for water quality volume (WQv), peak flows (cfs) and volume (cf) as outlined in the New York State Department of Environmental Conservation (NYSDEC) Stormwater Management Design Manual, latest edition, and Chapter 262. Stormwater Management and Erosion and Sediment Control of the Town of Cortlandt Town Code and include enhanced requirements for pollutants of concern as outlined and incorporated in the Stormwater Management Design Manual, latest edition.
- 3. Low Impact Development (LID) Practices shall be provided to the extent feasible for all new or redevelopment within the watershed including the use of bioretention facilities, rain gardens, vegetated rooftops, rainwater harvesting, and permeable pavements.
- 4. Pollutant loadings will not damage any wetland, waterbody or watercourse.
- 5. Grading and removal of vegetation is minimized for all construction.
- 6. Septic systems must be pumped at least once during every 3-year period.
- 7. The storage and stockpiling of manure and other animal waste for use in agricultural operations, agricultural use of fertilizers and land application of manure, and pesticide (including herbicide) storage and use shall comply, to the maximum extent possible, with the practices detailed in the most current versions of "Controlling Agricultural Nonpoint Source Water Pollution in New York State A Guide to the Selection of Best Management Practices to Protect Water Quality," published by the Bureau of Technical Services and Research, Division of Water, or "Agricultural Management Practices Catalogue for Nonpoint Source Pollution Prevention and Water Quality Protection in New York State.
- 8. Fertilizers, pesticides, and herbicides shall not be applied in a manner or at a rate which contributes to or causes a contravention of the water quality standards set forth in 6 NYCRR 700 to 705.
- 9. Pesticide storage and use (including herbicides) are subject to the approval of, and shall comply with the regulations of, the New York State Department of Environmental Conservation.
- 10. Disposal of pesticide, including herbicides, is prohibited unless authorized by a permit issued by the New York State Department of Environmental Conservation.
- 11. Disposal of water used for pesticide makeup water or for washing of pesticide equipment is prohibited unless authorized by a permit issued by the New York State Department of Environmental Conservation.
- 12. Use of streams as sources of water for the washing of equipment used in conjunction with pesticide or herbicide application is prohibited.
- 13. Lawn chemicals (pesticides and herbicides) shall not be applied within 25 linear feet of any watercourse, or within a wellhead buffer area.
- 14. Storage of chloride salts and coal shall be in structures designed to minimize contact with precipitation and constructed on low-permeability pads designed to control seepage and runoff.
- 15. Chloride salt application. Deicing chloride salt use is restricted to the minimum amount needed for public safety as determined by the Town Highway Superintendent.
- 16. Any petroleum storage tank(s) installed or replaced after the effective date of this chapter must be aboveground or fully visible for inspection within the basement or other interior space, and secondary containment is required for all new tanks.
- **F.** General Provisions for Wetlands, Watercourses, Water Bodies, Wetland Buffers Areas and Steep Slopes. These regulations apply to all wetlands, watercourses, water bodies and buffer areas as defined in Chapter 179. Freshwater Wetlands, Water Bodies and Watercourses of the Town of Cortlandt Town Code and located within the Indian Brook-Croton Gorge Inter-Municipal Watershed Protection Overlay District (regardless of size).

- 1. Development of wetlands, watercourses, water bodies and buffer areas are to be avoided except where no reasonable alternative exists or where the applicant would otherwise suffer undue hardship if a permit is not issued. In the event such development is approved, impacts shall be minimized to the greatest extent practicable, and a mitigation plan shall be prepared.
- 2. All applications for permits to disturb wetlands, watercourses, water bodies and buffer areas in the Indian Brook-Croton Gorge Inter-Municipal Watershed Protection Overlay District shall follow the requirements contained in Chapter 179. Freshwater Wetlands, Water Bodies and Watercourses of the Town of Cortlandt Town Code unless a more stringent or restrictive requirement is listed in this section.
- 3. As a condition of the granting of any wetland permit within the Indian Brook-Croton Gorge Inter-Municipal Watershed Protection Overlay District, the approving authority shall require that the applicant submit a mitigation plan per the requirements listed in Chapter 179. Freshwater Wetlands, Water Bodies and Watercourses of the Town of Cortlandt Town Code.
- 4. Within the Indian Brook-Croton Gorge Inter-Municipal Watershed Protection Overlay District, the applicant shall be required to create replacement wetlands or restore, recreate or enhance existing wetlands or wetland buffer areas equal to twice the area of wetland or wetland buffer directly impacted.
- 5. Within the Indian Brook-Croton Gorge Inter-Municipal Watershed Protection Overlay District, no disturbance within 150 feet of any wetlands, watercourses, or waterbodies shall be permitted. Buffers shall be regulated as follows:

### **Buffers**

- i. Buffers along wetlands and waterbodies (as defined in Chapter 179. Freshwater Wetlands, Water Bodies and Watercourses of the Town of Cortlandt Town Code) must extend a minimum of 150 feet horizontally away from and paralleling the delineated wetland boundary.
- ii. Buffers along watercourses (Chapter 179. Freshwater Wetlands, Water Bodies and Watercourses of the Town of Cortlandt Town Code) extend a minimum of 150 feet horizontally away from and paralleling the highwater mark or level of bank full discharge. In undeveloped areas, the buffer shall also be extended to include the 100 year floodplain.
- iii. Buffers along steep slopes (Chapter 179. Freshwater Wetlands, Water Bodies and Watercourses of the Town of Cortlandt Town Code) shall extend 150 feet horizontally plus 2 ft per 1% of slope.

### **Buffer vegetation**

- i. Planting within buffers shall be based on a site-specific planting plan designed to maximize the buffer's capacity to intercept stormwater runoff, stabilize banks, improve water quality, and provide habitat. Planting shall incorporate:
  - a. a diverse mix of perennial native species
  - b. trees and shrubs with dense ground cover to protect soil
  - c. salt tolerant plants in areas where road salt is used
  - d. steep slopes: native perennial grasses; trees and woody shrubs along the water's edge
  - e. bank erosion control: plants with fibrous root systems; deep-rooted woody species

### Allowable buffer uses

 unpaved foot paths, recreational access, revegetation planting and mitigation planting per the requirements listed above, manual removal of invasive species, removal of trees that pose a safety hazard.

### Restricted buffer uses

- i. new impervious surfaces, construction of roads, structures or pipelines
- ii. removal of vegetation or trees (except for safety purposes)
- iii. excavation and grading
- iv. additional lawn
- v. constructed stormwater measures are to be used outside the buffer to direct stormwater sheet flow to the buffer
- vi. mining
- vii. septic tank drain fields
- viii. agriculture and livestock
- ix. de-icing application of road salt
- x. waste disposal or dumping of trash, yard waste and debris
- xi. application of pesticides, herbicides and fertilizers
- xii. dams, water diversions, stream channelization
- xiii. All other activities not specifically listed above are subject to Federal, State and local permit procedures

### 6. Special provisions.

These special provision apply to new development in previously developed areas where there is no available area for required buffer:

- The protected buffer shall be as wide as the site allows, subject to the above-listed conditions where possible, and maintaining as much vegetated cover as possible within 150 feet of wetland or watercourse, especially in areas where bank erosion is evident.
- ii. Alternative or additional conservation practices (including low impact development (LID)) to reduce runoff load into a wetland or watercourse shall be applied.
- **G. Wellhead Buffers and Stormwater Hotspots.** Within the Indian Brook-Croton Gorge Inter-Municipal Watershed Protection Overlay District, no disturbance within 200 feet of any wellhead or stormwater hotspot shall be permitted. Wellhead buffer areas and stormwater hotspots shall be protected as follows:
  - 1. Construction activities within 200 feet of a wellhead is prohibited except those used for municipal water system purposes such as pumping, treatment, and control facilities and equipment. Wellhead buffer areas shall not be used for any purpose other than municipal water supply, except when a permit has been issued by the Town Board for nonintrusive recreation uses such as picnicking, nature study, fishing, or hiking. The wellhead buffer shall be posted prohibiting trespass for any purpose except as permitted in this subsection.
  - 2. Buffers adjacent to stormwater hotspots (as defined above) shall extend 200 feet horizontally away from hotspot source.

### H. Enforcement.

- 1. Compliance orders. The Director of Code Enforcement/Town Engineer/Building Inspector is authorized to order in writing the remedying of any condition or activity found to exist in, on or about any building, structure, or premises in violation of this chapter. Upon finding that any such condition or activity exists, the Director of Code Enforcement/Town Engineer/Building Inspector shall issue a compliance order.
  - i. The compliance order shall:
    - a. Be in writing;

- b. Be dated and signed by the Director of Code Enforcement/Town Engineer/Building Inspector;
- c. Specify the condition or activity that violates this chapter
- d. Specify the provision or provisions which is/are violated by the specified condition or activity;
- e. Specify the period of time which the Director of Code Enforcement/Town Engineer/Building Inspector deems to be reasonably necessary for achieving compliance;
- f. Direct that compliance be achieved within the specified period of time; and
- g. State that an action or proceeding to compel compliance may be instituted if compliance is not achieved within the specified period of time.
- 2. The Department of Code Enforcement shall cause the compliance order, or a copy thereof, to be served on the owner of the affected property personally or by registered mail. The Department of Code Enforcement shall be permitted, but not required, to cause the compliance order, or a copy thereof, to be served on any builder, architect, tenant, contractor, subcontractor, construction superintendent, or their agents, or any other person taking part or assisting in work being performed at the affected property personally or by certified mail; provided, however, that failure to serve any person mentioned in this sentence shall not affect the efficacy of the compliance order.

### I. Penalties for offenses.

- 1. Any person who shall violate any provision of this chapter shall be subject to the applicable penalties under this chapter, and any other applicable code or ordinance, without limitation. The chapter penalties are:
  - i. Fines. The person who violates any provision of this chapter shall be liable for a civil penalty of not more than \$250 for each day or part thereof during which such violation shall be continued.
  - ii. Alternatively, or in addition to any action to recover civil penalties provided by Subsection <u>i</u>, the Town Attorney may institute any appropriate action or proceedings to prevent, restrain, enjoin, correct or abate any violation of or to enforce any provision of this chapter.

### J. Severability.

Should any section or provision of this article be declared, adjudged or ordered null, void, voidable, or invalid by a court of competent jurisdiction, such finding of invalidity shall not affect the validity of the remaining portions of this article.

### K. When effective.

This chapter shall take effect upon filing with the New York Secretary of State.

### TIM MILLER ASSOCIATES, INC.

------

10 North Street, Cold Spring, NY 10516

(845) 265-4400

265-4418 fax

www.timmillerassociates.com

March 25, 2024

Heike Schneider, Architect 515 Croton Heights Road Yorktown Heights, NY 10598

Re: Proposed Ace Hardware Improvements

3120 Lexington Avenue Town of Cortlandt

Dear Ms. Schneider:

At your request I have reviewed the most recent plans for the proposed improvements at the existing Ace Hardware store on Lexington Avenue in the Town of Cortlandt. It is my understanding that the applicant is proposing to add storage racks to the outside of the east and north ends of the building. Placement of the rack in the proposed locations seems to be appropriate given the available overhead doors on the north and east side of the building. In order to access these racks for placement of inventory the existing gravel pad would need to be expanded and paved to allow for the use of fork lifts. Based on the plans I reviewed, no direct disturbance to wetlands would be required, but modification of previously disturbed buffer areas is necessary. My comments are as follows:

- 1. The buffer areas that are to be disturbed are currently maintained as mowed lawn. Converting these areas to an impervious surface could result in untreated runoff flowing to the wetland. Use of a pervious paving material or accommodation for treatment of this runoff is necessary to avoid water quality impacts to the system. It is understood that in order to accommodate fork lifts, a strong concrete or asphalt material may be necessary. The remaining buffer area, which was previously designated as "mitigation", should be re-seeded with a wetland/buffer mix and mowed no more than twice a year to establish a thicker, more dense filter strip.
- 2. Conversion of the existing lawn around the western corner of the building to native plantings is definitely a positive step. The wetland adjacent to this buffer is less disturbed than in the northern corner. The species that are proposed for the area are appropriate for buffers and transitional areas. Mowing and pruning of the area should be kept to a minimum.

That is the extent of my comments at this time. Considering the commercial nature and use of the property, the proposal does not seem to be excessive to allow the best use of the property while protecting the wetland resource. Let me know if you have any other questions about this matter.

Sincerely,

Steve Marino, PWS

Principal/Senior Wetland Scientist

Tim Miller Associates

### General Notes

- 1. Contractors shall visit the site and be responsible for having recorded all conditions within the scope of the project.

  No claims for extra compensation, based on ignorance of the visible or implied existing condition, will be considered.
- 2. All work is to conform to all applicable requirements of local governing Codes, State construction and Energy Conservation Codes, Health Codes, Fire Department Regulations, NBFU, FHA Framing Standards, OSHA Codes and best Trade practices.
- 3. All dimensions and conditions shown and assumed on the drawings must be verified at the site by the contractor before ordering any material or doing any work. Any discrepancies or errors in the plans, specifications, and/or details must be reported to the architect at once. No change in plans, details, or dimensions is permissible without the consent of the architect. Should the contractor fail to notify the architect within a reasonable time, he shall be responsible for the cost of rectifying such errors. 4.The drawings have indicated and estimated certain conditions, either not shown or not considered reliable on older drawings, or not measurable due to total absence of any drawings, or too inaccessible to verify in the field prior to preparing the drawings. The architect therefore takes no responsibility for the accuracy to the estimated conditions, has shown work requirements on the drawings for bidding scope only, and will furnish more detailed information later when areas are actually accessible and measurable by the contractors. Any work that must be done additionally in areas where information or indications on the drawings are found to differ from actual field conditions where work is laid out, shall be billed to the owner as an Extra Charge, subject to the owner approval of an itemized cost breakdown.
- 5. Minor details not usually shown or specified, but necessary for proper and acceptable construction, installation, or operation of any part of the work, as determined by the owner, shall be included in the work the same as if herein specified or indicated.
- 6. Contractors are to file Insurance Certificates and obtain and pay for all permits, schedule all required inspections with notifications to inspectors and obtain Certificate of Occupancy. No work to start prior to obtaining the permits.
- 7. Contractors shall coordinate all work procedures and working hours with local authorities, Neighborhood Associations and any other governing authority.
- 8. Due to the inaccessibility of certain framing and construction conditions, the architect has indicated assumed structural relationships. The contractor will be expected to perform the necessary work to complete the indicated details where, in the sole opinion of the architect, uncovered conditions are normal or reasonably standard. Where conditions when uncovered are not anticipated or not considered normal by architect, the contractor will be entitled to an extra sum of money commensurate with the work entailed, after submission of a detailed breakdown of costs and approval by the architect.
- 9. All indicated survey material is for general reference only. The architect assumes no responsibility for the accuracy or correctness of any of the indicated material.
- 10. Contractor shall be responsible for protection of all existing and new conditions and materials within and adjacent to the construction area. Any damage caused by the execution of the work indicated or implied herein shall be repaired or replaced to the owner's satisfaction as the Contractor's sole expense.
- 11. Contractor shall keep work site free from debris and accumulated refuse, and shall have sole responsibility for protecting all dangerous areas from entry by unauthorized parties.
- 12. Drawing may be rough scaled for estimating and general purposes, but are not to be scaled for construction locations, dimensions, or any other purposes. Consult with the owner for the final sizes, dimensions, and locations.
- 13. Contractors shall lay out his work and be responsible for its correctness and safety, shall give necessary dimensions to all parties.
- 14. By starting any work, contractor signifies acceptance of the previously installed back-up materials and framing, and waives any right to blame prior work for any defects in his own work.
- 15. All patching shall be done in new matching, or approved salvaged materials. Finish to match nearest break in plane or direction. Store unused material where requested by the owner/client. All salvaged materials are the property of the owner/client.
- 16. Contractor to order specific materials indicated herein immediately alter being authorized to proceed. No substitutions permitted without the prior approval of architect. Contractor will be held liable for delays caused by the contractor's failure to order materials promptly.
- 17. Contractor to design and install adequate and Code approved shoring and bracing where need to safely complete structural work. Contractor to assume full and sole responsibility for structural adequacy of the shoring, and for any injuries, damage, cracks, or defects caused by shoring or bracing, and shall repair all such damage at his sole expense.
- 18. All work shall be guaranteed for one year after Final Payment. General contractor to furnish written guarantee on his work and all subcontractor's work, against defects resulting from the use of inferior material, equipment, or workmanship, as determined solely by the owner.
- 19. Substitutions of equipment or materials other than those shown on the drawings or in the specifications shall be made only upon the approval of the architect or owner as noted on the drawings or in the specifications. The contractor shall submit his substitution for approval before releasing any order for fabrication and/or shipment. The owner reserves the right to disapprove such substitution, provided in his sole opinion, the item offered is not equal to the item specified. Where a contractor proposes to use an item other than that specified or detailed on the drawings, which requires any redesign of the structure, partitions, piping, wiring, or any other part of the mechanical, electrical or architectural layout, all such redesign, and all new drawings and detailing required shall, with the approval of the owner, be prepared by the contractor at his own expense.
- 20. All work shall be installed so that all the parts required are readily accessible for inspection, operation, and maintenance and repair. Minor deviations from the drawings may be made to accomplish this, but changes of magnitude shall not be made without the prior written approval from the owner.
- 21. Upon the completion of the work, the entire project is to be completely cleaned and the site restored to existing condition, including, but not limited to the following:
  - \* Complete sweeping of all areas, and removal of all rubbish and debris, except that caused by owner or others doing N.I.C. work. All wet mopping not in this contract.
  - \* Removal of all temporary enclosures and barricades, all temporary offices, telephone, sanitary facilities, etc.
  - \* Removal of all labels from glass, fixtures and equipment, etc., and spray cleaning of all glass/mirrors. \*Final cleaning of all chrome and aluminum metal work. \*Replacement for furniture and furnishings to original locations.
  - $^{st}$  Removal of stains and paint from glass, hardware, finished flooring, cabinets,etc.

### Tax Parcel Maps

Address: 3120 LEXINGTON AVE

Print Key: 24.15-1-8

SBL: 02401500010080000000

DATESIN

Disclaimer:
This tax parcel map is provided as a public service to Westchester County residents for general information and planning purposes only, and should not be relied upon as a sole informational source. The County of Westchester hereby disclaims any liability from the use of this GIS mapping system by any person or entity. Tax parcel boundaries represent approximate property line location and sho NOT be interpreted as or used in lieu of a survey or property boundary description. Property descriptions must be obtained from

2020 ECCCNYS - ENERGY CONSERVATION CONSTRUCTION

BELIEF, AND PROFESSIONAL JUDGMENT COMPLY WITH THE APPLICABLE SECTIONS OF THE

THE CONSTRUCTION DOCUMENTS HAVE BEEN PREPARED UNDER THE

2020 EXISTING BUILDING CODE OF NYS & THE 2020 BCNYS - CODE

CODE OF NEW YORK STATE

**REFERENCED BUILDING CODE:** 

ANALYSIS ON SHEET A2

THE ARCHITECT

2020 ECCCNYS, ZONE 4, WESTCHESTER COUNTY.

I, HEIKE A. SCHNEIDER, ARCHITECT CERTIFY THAT THESE PLANS AND SPECIFICATIONS, TO THE BEST OF MY KNOWLEDGE,

# PROPERTY DATA PROPERTY OWNER JA MOHEGAN REALTY CORP. - (917) 699 9500 APPLICANT HEIKE A. SCHNEIDER, R.A. 13120 LEXINGTON AVE, MOHEGAN LAKE, NY 10547 TAX MAP DATA SECTION 24.15 BLOCK 1 LOT 8 ZONING DISTRICT CC



DATE: 03-13-23

PROP.

FOR THE

### PLAN SET:

A0 TITLE SHEET- GENERAL NOTES, PROJECT LOCATION

S1 SITE PLANS AND DETAILS

1 PARTIAL PLAN AT STORAGE RACKS

A2 EXTERIOR ELEVATIONS SIDE AND REAR
A3 DETAIL SECTION, MANUFACTURER'S SPECS & CODE ANALYSIS

# ACE HARDWARE STORE

STORAGE RACKS

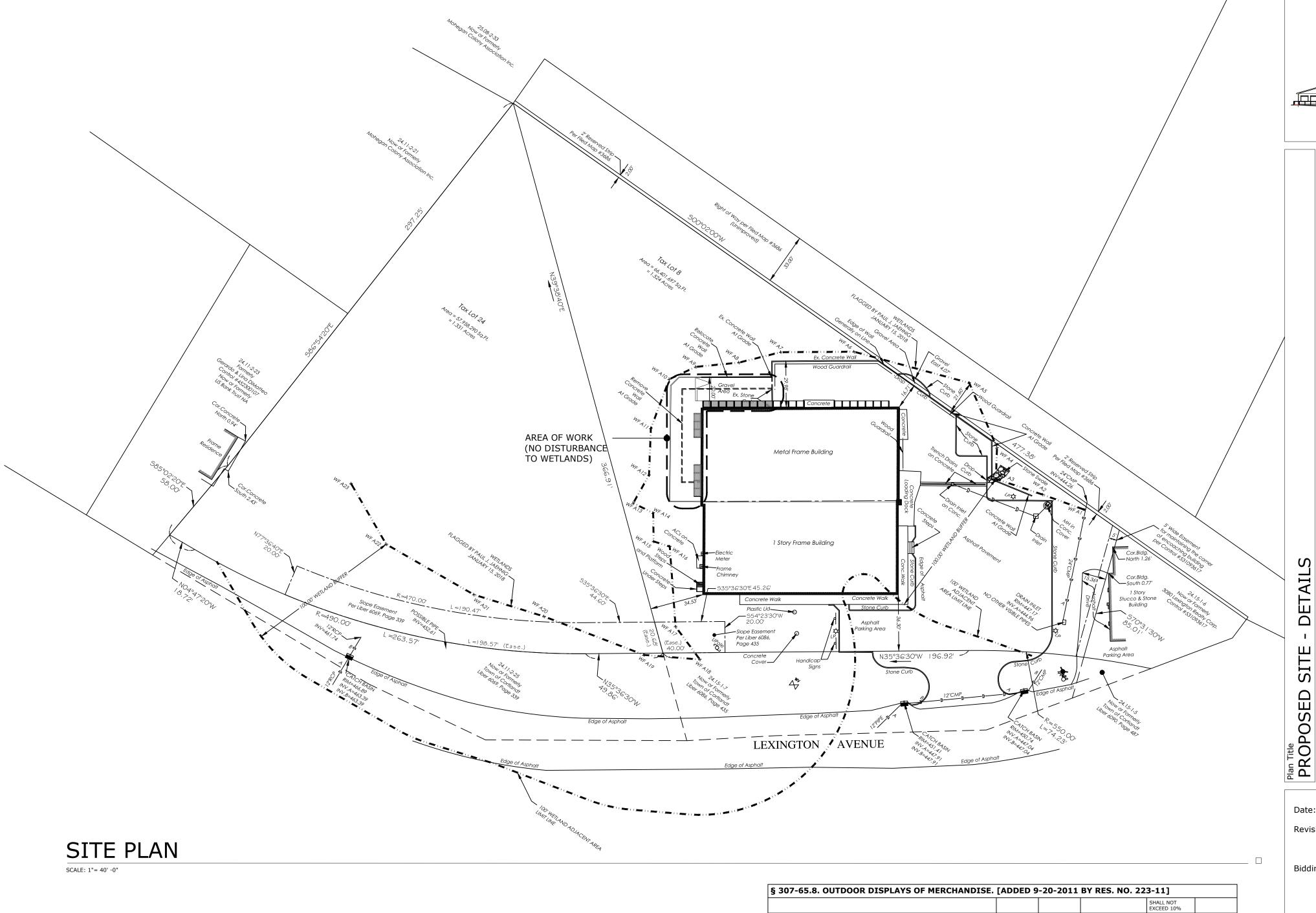
3120 LEXINGTON AVE MOHEGAN LAKE, NY 10547

EXTERIOR

HEIKE A. SCHNEIDER, LLC HS-ARCHITECTURE Architect, AIA, LEED AP

515 CROTON HEIGHTS ROAD YORKTOWN HEIGHTS, NY 10598 914-962-2119

HEIKE@HS-ARCHITECTURE.COM



STORE/ FRONT BUILDING 7,200 SQ.FT. 720 SQ.FT. (EXISTING RETAIL SPACE) 7,700 SQ.FT. **EXISTING METAL BUILDING** 770 SQ.FT. (STORAGE/ EQUIPMENT) SQ.FT. 14,900 SQ.FT. 1,490 TOTAL ALL BUILDINGS **EXISTING OUTDOOR DISPLAY / STORAGE** SQ.FT. 300 PROPOSED OUTDOOR DISPLAY / STORAGE SQ.FT. 364

HEIKE A. SCHNEIDER ARCHITECT, AIA, LEED AP 515 CROTON HEIGHTS ROAD YORKTOWN HTS, NY 10598 914 962-2119

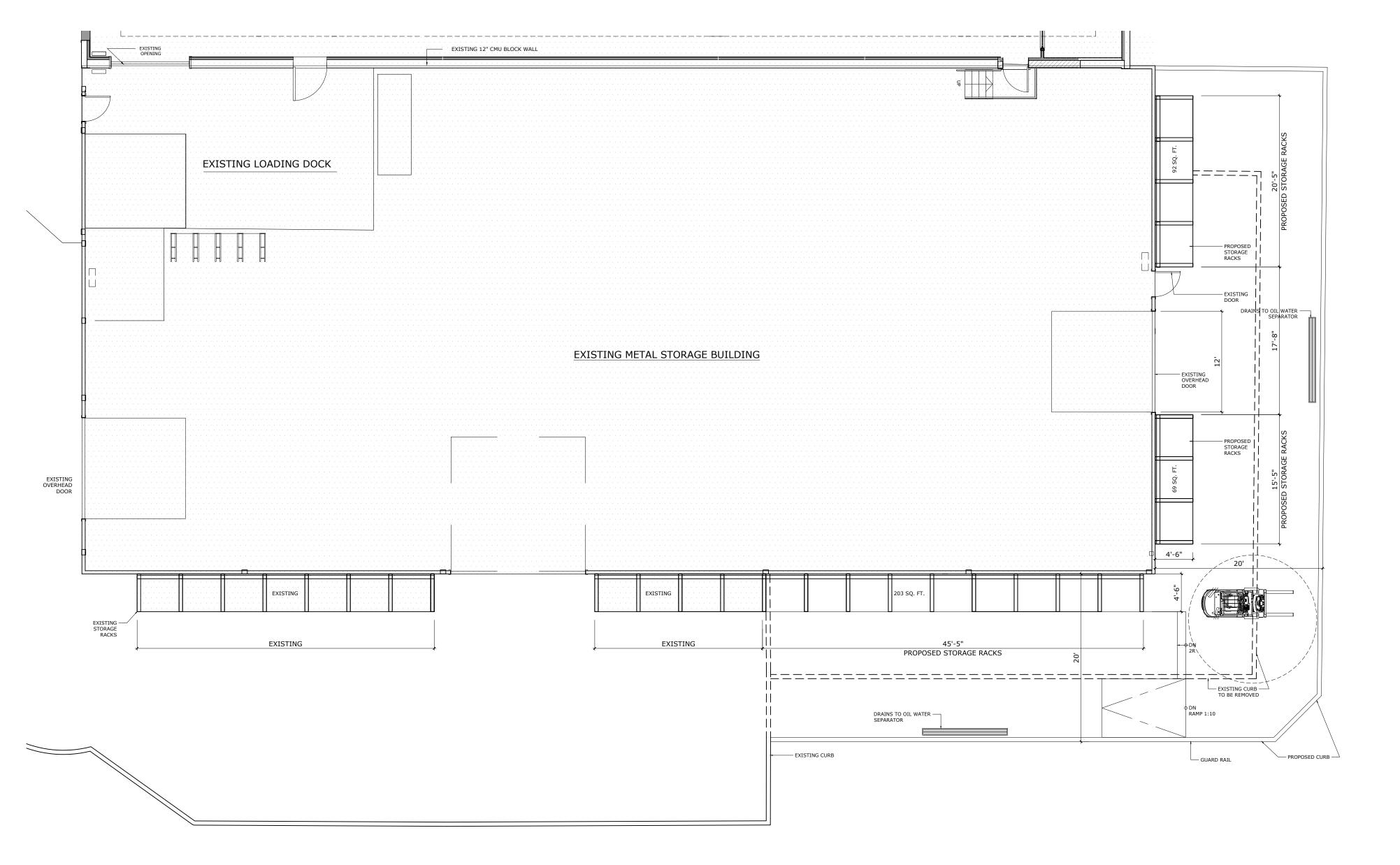
STORAGE SYSTEM AHEARN BUILDING 3120 LEXINGTON AVE MOHEGAN LAKE, NY 10547

Date: 03-13-24

Revision:

Bidding:

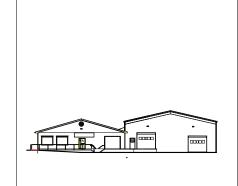
2 OF 4



# PARTIAL PLAN @ STORAGE RACKS

SCALE: 1/8"= 1' -0"

AREA OF NO WORK



HEIKE A. SCHNEIDER ARCHITECT, AIA, LEED AP 515 CROTON HEIGHTS ROAD YORKTOWN HTS, NY 10598 914 962-2119

CANTILEVER STORAGE RACK SYSTEM - PLAN AND ELEVATION

CANTILEVER STORAGE R

Title/Owner
STORAGE SYSTEM
AHEARN BUILDING
3120 LEXINGTON AVE
MOHEGAN LAKE, NY 10547

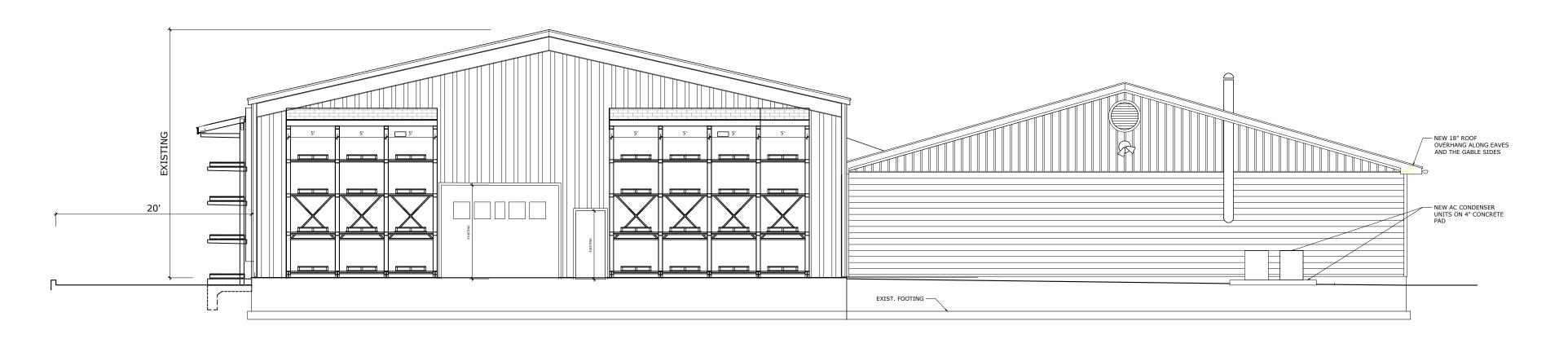
Revision: 06-01-23

Revision: 06-01-23

Bidding:

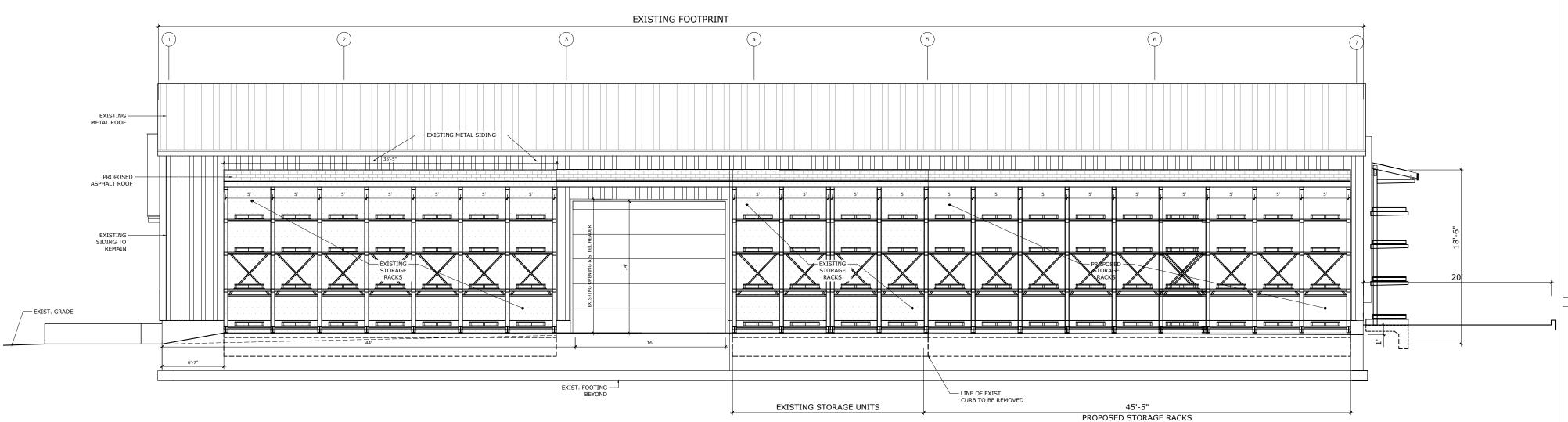






## SIDE ELEVATION W/ STORAGE RACKS

SCALE: 1/8"= 1' -0"



# REAR ELEVATION W/ STORAGE RACKS

It is a violation of the law for any person, unless acting under the direction of a licensed professional, to alter an item in any way. If an item bearing the seal of a licensed professional is altered, the altering licensed professional shall affix to their item their seal and the notation "altered by" followed by their signature and the date of such alteration, and a specific description of the alteration.

HEIKE A. SCHNEIDER ARCHITECT, AIA, LEED AP 515 CROTON HEIGHTS ROAD YORKTOWN HTS, NY 10598 914 962-2119 ELEVATION EXTERIOR SYSTEM NTILEVER STORAGE RACK

Date: 03-13-23 Revision:

STORAGE SYSTEM AHEARN BUILDING 3120 LEXINGTON AVE MOHEGAN LAKE, NY 10547

Bidding:

3 OF 4

# I-Beam cantilever racks

#### Maximize storage and improve accessibility

Cantilever racks in the I-Beam configuration allow accessibility from both sides, allowing for faster load and unload times. This design saves horizontal space normally lost to rack structure and reduces fork truck damage.


- Arm lengths up to 8'
- . Freestanding heights up to 30'
- Arms adjust vertically in 4" increments
- . Constructed of structural steel with a 50,000 psi minimum yield



· Heavy arm connector plate

Bolted base-to-column connection

I-Beam Cantilever Racks can be built in either single- or double-sided configurations.





#### Open-Web Cantilever Racks

- Open-web allows in-rack sprinkler systems to be installed within the upright frames - maximizing storage space and protecting sprinkler heads from damage.
- A variety of base design options make product storage on the floor possible.
- . Top ties are incorporated for added stability.
- Arms adjust vertically in 2" increments.



#### Closed-Column Cantilever Racks

- Closed-column racks are ideal for free-standing units and single-aisle applications.
- Top ties are optional.
- Welded or bolted base channels are available.
- Use closed-column racks for heavy-duty loads.
- . Arms adjust vertically in 3" increments.

# MANUF. SPECIFICATIONS

# CODE ANALYSIS

**2020 EXISTING BUILDING CODE OF NYS ALTERATION LEVEL 2 2020 BUILDING CODE OF NYS** 

2020 EBCNYS CHAPTER 11

ADDITIONS - THE PROPOSED WORK IS CLASSIFIED AS AN ADDITION AND WILL CONFORM TO THE 2020 EXISTING BUILDING CODE OF NYS AND THE 2020 BUILDING CODE OF NEW YORK STATE

2020 BCNYS CHAPTER 3 SECTION 302

SECTION 603

OCCUPANCY CLASSIFICATION OF EXISTING STORAGE BUILDING IS S1 ( MODERATE HAZARD STORAGE)

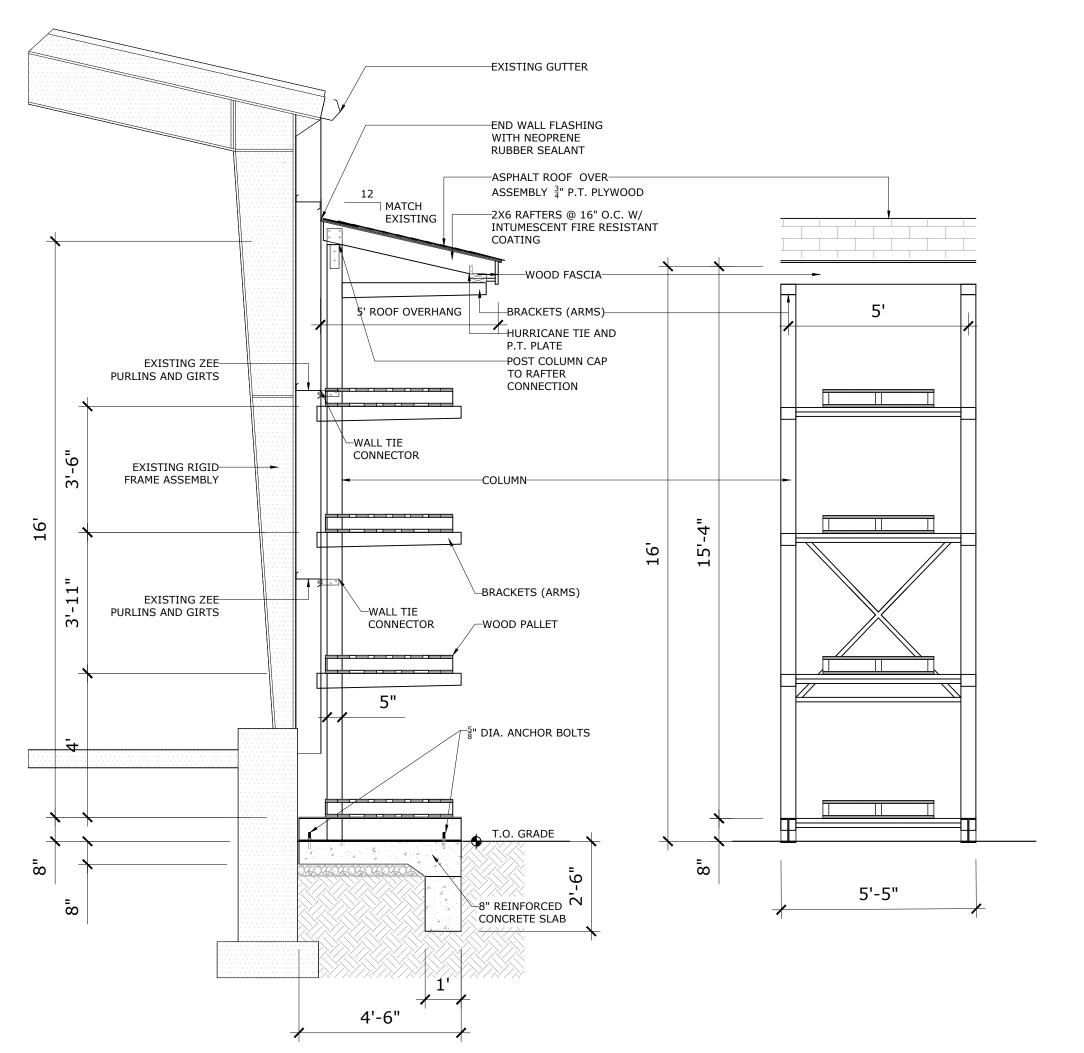
CHAPTER 6, TYPES OF CONSTRUCTION

TYPES OF CONSTRUCTION (EXIST. EXTERIOR WALL) - TYPE II a COMBUSTIBLE MATERIAL IN TYPES I AND II CONSTRUCTION

#### 603.1Allowable materials.

Combustible materials shall be permitted in buildings of Type I or II construction in the following applications and in accordance with Sections 603.1.1 through 603.1.3:

- 1. Fire-retardant-treated wood shall be permitted in:
- 1.3. Roof construction, including girders, trusses, framing and decking.
- 4. Roof coverings that have an A, B or C classification.



# SECTION AND ELEVATION

SCALE: 3/8"= 1' -0"

It is a violation of the law for any person, unless acting under the direction of a licensed professional, to alter an item in any way. If an item bearing the seal of a licensed professional is altered, the altering licensed professional shall affix to their item their seal and the notation "altered by" followed by their signature and the date of such alteration, and a specific description of the alteration.



ANALYSIS I0598 SPECS, SYSTEM

CODE

**DETAIL** 

**RACK** 

STORAGE

N A S

Date: 03/13/23 Revision:

Bidding:

#### Notes:

- 1. Landscape Plan, as shown, is intended to depict landscape & wetland plantings associated with site plan(s) as
- 2. Drawing(s), as shown, are intended for graphic representation of proposed planting(s) only and are NOT intended for construction.
- 3. Drawings as shown are intended for graphic representational purposes only. Actual site conditions, features, and dimensions may vary. It is the responsibility of the contractor/installer to verify all existing site conditions
- 4. Proposed plant quantities and locations are approximate and are to be amended as needed at time of installation.
- 5. Plant substitutions, conforming to the "Town of Cortlandt, Tree Planting List", or approved equal, may be made at time of planting based on plant quality and availability.
- 6. All trees & shrubs are to be installed in accordance with tree and shrub planting guidelines as set forth by the International Society of Arboriculture.

#### **GENERAL CONSTRUCTION NOTES:**

The contractor shall locate and verify in the field all existing conditions, including all utilities - Gas, Water, and Electrical before the start of construction.

#### Requirements of Regulatory Agencies:

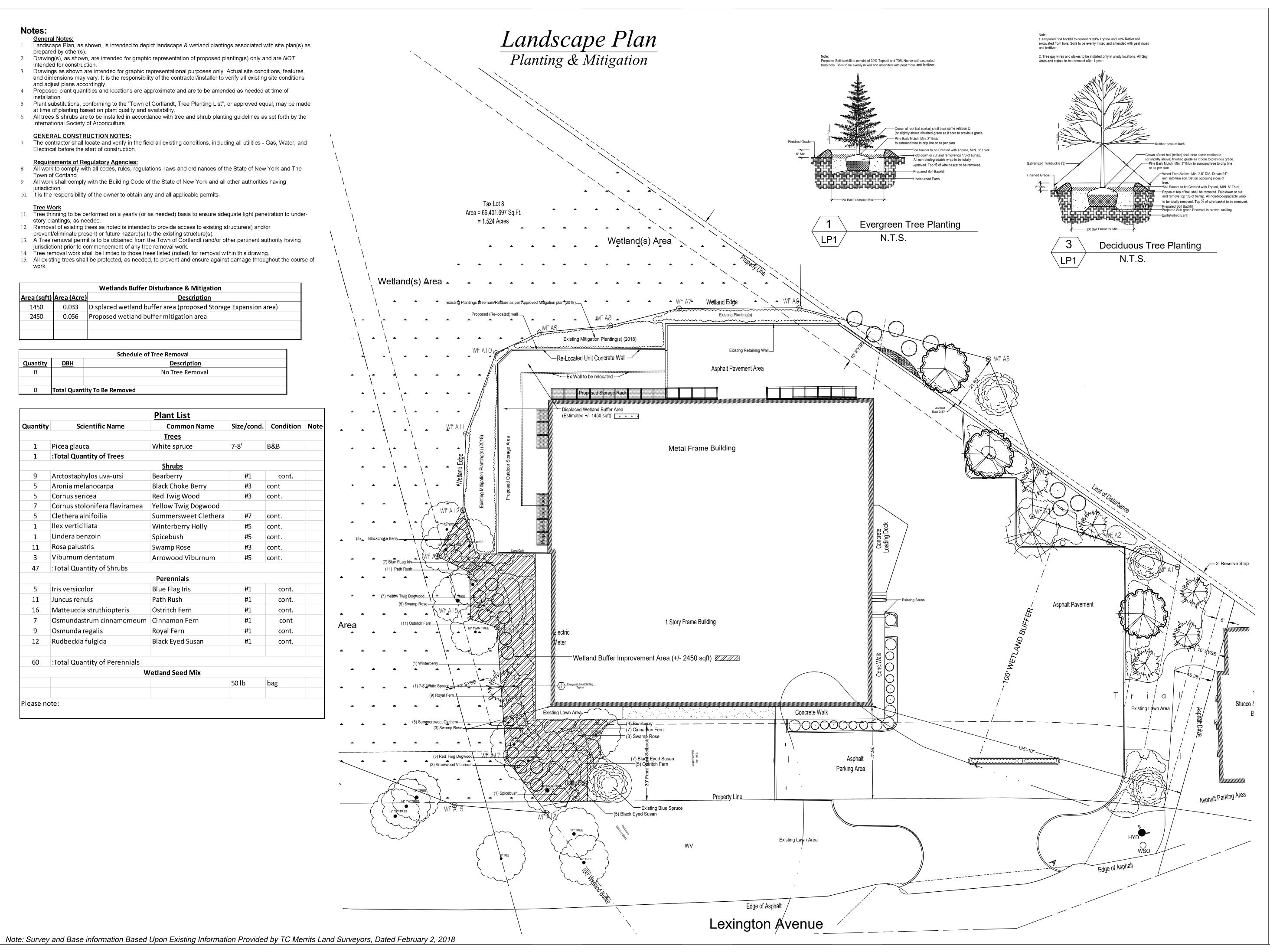
- 8. All work to comply with all codes, rules, regulations, laws and ordinances of the State of New York and The
- 9. All work shall comply with the Building Code of the State of New York and all other authorities having
- 10. It is the responsibility of the owner to obtain any and all applicable permits.

- 11. Tree thinning to be performed on a yearly (or as needed) basis to ensure adequate light penetration to under-
- 12. Removal of existing trees as noted is intended to provide access to existing structure(s) and/or prevent/eliminate present or future hazard(s) to the existing structure(s).
- 13. A Tree removal permit is to be obtained from the Town of Cortlandt (and/or other pertinent authority having jurisdiction) prior to commencement of any tree removal work.
- 14. Tree removal work shall be limited to those trees listed (noted) for removal within this drawing.
- 15. All existing trees shall be protected, as needed, to prevent and ensure against damage throughout the course of

Wetlands Buffer Disturbance & Mitigation			
Area (sqft)	Area (Acre)	<u>Description</u>	
1450	0.033	Displaced wetland buffer area (proposed Storage Expansion area)	
2450	0.056	Proposed wetland buffer mitigation area	

Schedule of Tree Removal				
Quantity	<u>DBH</u>	<u>Description</u>		
0		No Tree Removal		
0 Total Quantity To Be Removed				

_		Plant List	•		
Quantity	Scientific Name	Common Name	Size/cond.	Condition	Note
		<u>Trees</u>		1	
1	Picea glauca	White spruce	7-8'	B&B	
1	:Total Quantity of Trees				
		<u>Shrubs</u>		1	
9	Arctostaphylos uva-ursi	Bearberry	#1	cont.	
5	Aronia melanocarpa	Black Choke Berry	#3	cont	
5	Cornus sericea	Red Twig Wood	#3	cont.	
7	Cornus stolonifera flaviramea	Yellow Twig Dogwood			
5	Clethera alnifoilia	Summersweet Clethera	#7	cont.	
1	Ilex verticillata	Winterberry Holly	#5	cont.	
1	Lindera benzoin	Spicebush	#5	cont.	
11	Rosa palustris	Swamp Rose	#3	cont.	
3	Viburnum dentatum	Arrowood Viburnum	#5	cont.	
47	:Total Quantity of Shrubs				
		<u>Perennials</u>			
5	Iris versicolor	Blue Flag Iris	#1	cont.	
11	Juncus renuis	Path Rush	#1	cont.	
16	Matteuccia struthiopteris	Ostritch Fern	#1	cont.	
7	Osmundastrum cinnamomeum	Cinnamon Fern	#1	cont	
9	Osmunda regalis	Royal Fern	#1	cont.	
12	Rudbeckia fulgida	Black Eyed Susan	#1	cont.	
60	:Total Quantity of Perennials				
	w	etland Seed Mix			
			50 lb	bag	
				_	



# Sherwood & Truitt LLC A Landscape Architect Owned Company

460 Spring Dr. Yorktown Hgts, NY 10598 Tel: (914) 962-2340

E-mail: SherwoodandTruitt@gmail.com

Revis	310115:
Date	Description
10/25/2023	Preliminary LP Plan
03/16/2024	Revision

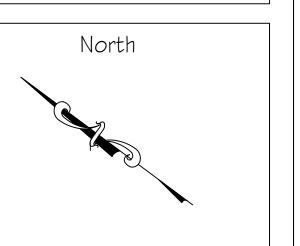
# Project Title: Proposed Site Plan Alterations

Project Location: 3120 Lexington Ave Cortlandt, NY

Description

# Landscape Plan

10.25.2023 Date: Drawn By : BST 001 Drawing #: 1" = 16'-0" Scale :



Sheet No.

LP-

1 of 1



March 27, 2024

#### OpenGov Portal & FedEx

Chairman Steven Kessler and Members of the Planning Board of the Town of Cortlandt 1 Heady Street Cortlandt Manor, New York 10567

> Re: 3 Locust Avenue LLC – Site Development Plan 3 Locust Avenue, Cortlandt Manor, NY (SBL 34.5-2-6)

Chairman Kessler and Members of the Planning Board:

Our firm represents 3 Locust Avenue LLC (the "Applicant") in connection with the enclosed application for site development plan and special permit approvals pursuant to Town Code Chapter 307 Articles X and XII, to permit the construction of a four-story 75,000 square foot self-storage facility and associated site improvements on the Property.

As self-storage uses are not expressly permitted in the Community Commercial (CC) District, the enclosed Application is made in connection with a Petition for Zoning Text Amendment to permit self-storage facility use in the CC District by Planning Board special permit (the "Petition"). The Petition has been filed with the Town, and the Applicant last appeared before the Town Board at its February 26, 2024 work session. The Petition was well-received by the Town Board which referred the matter to the Planning Board to begin the State Environmental Quality Review Act (SEQRA) review process and Application review.

It is understood that the Planning Board is technically without jurisdiction to approve this Application until the Code is amended. However, we submit the enclosed Application, inclusive of a complete engineered site plan and architectural plan set, to permit your Board to perform a comprehensive review of the proposal and to help further refine the conditions and standards of the proposed text amendment. Accordingly, we ask that the Application be added to your Board's April 2<sup>nd</sup> work session and meeting agendas for an initial presentation and to begin the SEQRA review process, including circulation notice of intent to declare lead agency and General Municipal Law (GML) referral(s).

Phone: (914) 682-7800 Direct: (914) 220-9806



#### **Property:**

The Property is located at the northwest corner of the Locust Avenue/Crompond Road (US Route 202) intersection, with sole access from Locust Avenue. Being a split-zoned parcel, the Property is in both the Town's CC and R-20 Districts. Currently, the Property is the site of the vacant Toddville Elementary School building and baseball field. The Toddville Elementary School was built in 1930 but closed in 1976, and was most recently used as a ConEdison training facility. The building has remained vacant for a significant period, and due in part to acts of vandalism during that time, has fallen into a state of disrepair. The baseball field, identified in the Town's Comprehensive Plan as the Old Toddville School Little League Baseball Field, continues to be used by the public, along with the school parking lot for games and practices.

As the westernmost CC District parcel on Crompond Road (a/k/a US Route 202), the Property is a buffer between the more intensive CC District uses and the adjacent residential districts.<sup>2</sup> The CC District begins at the Property's west boundary and continues east along Crompond Road ending at the Rick Lane/Crompond Road intersection. Accordingly, the parcels east and south of the Property are improved with commercial uses, including a multi-tenant retail building across Locust Avenue, and a Gasoline Service Station and multi-tenant professional office building across Crompond Road.

The R-10 District is located across Crompond Road (west of the CC District), and includes two single-family residences with access from Crompond Road (2111 & 2113 Crompond Road). The Property's westerly and northerly boundaries abut the R-20 District. The parcel immediately west of the Property and the CC District (2108 Crompond Road) is improved with a six-unit Multiple-Family Dwelling that is screened with existing landscaping. Single-Family Dwelling and vacant land identified as the Catskill Aqueduct abut the R-20 District portion of the Property that is improved with an existing baseball field.

#### **Proposed Development:**

The building's condition and design/layout has prevented adaptive reuse of the building and contributed to its vacancy. The Applicant proposes to demolish the Toddville School building and construct a well-designed climate-controlled self-storage facility in its place. The proposed new building would utilize many of the aesthetic characteristics of the former school. This use will also provide a positive transition from the CC District's commercial uses to the residential uses to the west.

Currently, the Code does not define the term "self-storage facility" and such a use is not expressly permitted in any zoning district within the Town. Accordingly, the Applicant has Petitioned the Town Board to permit self-storage facility uses in the CC District by Planning Board special permit. In addition to the special permit standards and conditions set forth in Article X of the Code,<sup>3</sup> the

<sup>&</sup>lt;sup>1</sup> See https://www.lohud.com/story/news/crime/2015/07/03/men-arrested-cortlandt-copper-theft/29665685/.

<sup>&</sup>lt;sup>2</sup> A copy of the Town of Cortlandt Zoning Map, obtained from the Town of Cortlandt Public Web GIS Viewer, Is attached hereto as **Appendix "A"**.

<sup>&</sup>lt;sup>3</sup> See Code § 307-42.



Applicant's Petition proposes use-specific conditions and standards to ensure that the use does not result in adverse impacts to the community. These conditions and standards include a prohibition on drive-up ("garage door") storage facilities and the outdoor storage of boats and vehicles, as well as imposing minimum landscaping, lot areas, and off-street parking space requirements.

This Application proposes a four-story climate-controlled self-storage building with cellar, having a total floor area of 75,000 square feet. The facility's units will be accessible solely from the interior of the building, and the proposed loading docks are also located inside the building's walls and are not visible from either Locust Avenue or Crompond Road. The Property will maintain its existing curb cut on Locust Avenue as its sole means of access, and will replace the existing parking area on the west side of the Property, which will continued to be used for shared parking with the baseball field users.

The proposed self-storage facility use is a low impact use which is necessary for this parcel which is located on the westernmost point of the CC District, abutting the R-20 Residential District. Self-storage operations do not adversely impact surrounding properties in terms of noise or odor, and do not draw a significant demand on public utilities. In addition, self-storage uses have low parking and traffic demands, thus avoiding any significant adverse impacts on the surrounding roadways. Specific to this Application, anticipated traffic volumes will not exceed 5 vehicles during the peak a.m. hour and six vehicles during the peak p.m. hour. <sup>4</sup> This figures are well below that which could be expected for other uses currently permitted in the CC District, such as car washes, gasoline service stations, doctors offices, places of worship, and select retail stores. <sup>5</sup>

In addition to the limited impact of the self-storage use, the Applicant has worked closely with its architect to design a building that will closely resemble the existing Toddville Elementary School building. The proposed building design includes a facade comprised of high-quality materials resembling brick and limestone, as well as architectural features such as ornamental cornices, horizontal banding and faux windows. This design will reduce visual impacts, while also ensuring that the development maintains consistency with the character of the neighborhood. The Applicant also proposes additional landscaping throughout the site, including significant landscaping along the Property's southerly and westerly boundaries to minimize impacts to the adjacent residential districts or US Route 202. This landscaping will not only help screen the building from adjacent properties and roadways but will also improve the overall appearance of the Property.

Lastly, the Applicant proposes to make improvements to the Old Toddville School LL Field. The improvements include bleachers, a concession stand, and other recreational spaces for use by families during baseball games. As previously noted, the parking area will be improved, providing for a total of 38 off-street parking spaces to be shared between the self-storage use and the baseball field users. The parking provided well-exceeds the self-storage facility needs, which under the proposed Petition would require 10 spaces (which is double the anticipated peak a.m. and p.m. traffic for the

<sup>&</sup>lt;sup>4</sup> See Hourly Trip Generation Rates (HTGR) and Anticipated Site Generated Traffic Volumes, Colliers Engineering & Design (Feb. 5, 2024), enclosed.

<sup>&</sup>lt;sup>5</sup> See Code Ch. 307 Attachment 2 - Table of Permitted Uses.

<sup>&</sup>lt;sup>6</sup> See Exterior Elevations (Dwg. Nos. A-200 & A-201), prepared by JMN Architecture P.C., enclosed.



use). Therefore, there will be a minimum of 28 spaces for baseball field users even during the self-storage use's peak operations. The improvements will be made for the community's benefit, as the field will continue to be made available to the public.

In support of this Application, please find enclosed the following:

- 1. Full Environmental Assessment Form (FEAF)
- 2. Engineered Site Plan set (9 pages), prepared by Key Civil Engineering P.C. and dated March 22, 2024
- 3. Deed (to KPB Properties LLC)
- 4. Owner Authorization
- 5. Topographic Survey, prepared by Badey & Watson Surveying & Engineering D.P.C. and dated January 25, 2024
- 6. List of adjoining property owners
- 7. Architectural plan set (floor plans and elevations)(7 pages), prepared by JMN Architecture P.C. and last revised March 27, 2024
- 8. Trip Generation and Traffic Volume Table (1 page), prepared by Colliers Engineering & Design and dated February 5, 2024

#### **Conclusion**

We strongly believe that this Application satisfies the Town Code's special permit standards and conditions and will be a positive addition to both the surrounding neighborhood and the community as a whole. The Applicant respectfully requests that the Planning Board support the requested zoning text changes.

We look forward to presenting our application to you and answering any questions you may have at the April 2<sup>nd</sup> Planning Board work session and meeting. We also respectfully request that your Board begin the SEQRA review process at the April 2<sup>nd</sup> meeting, including circulating notice of intent to declare lead agency, GML referral(s), and, if the Board is so inclined, the scheduling of a public hearing. In the meantime, if you have any questions or require any further information, please do not hesitate to contact us.

Respectfully submitted,

ZARIN & STEINMETZ LLP

David S. Steinmetz

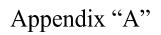
Brian T. Sinsabaugh



#### Enclosures.

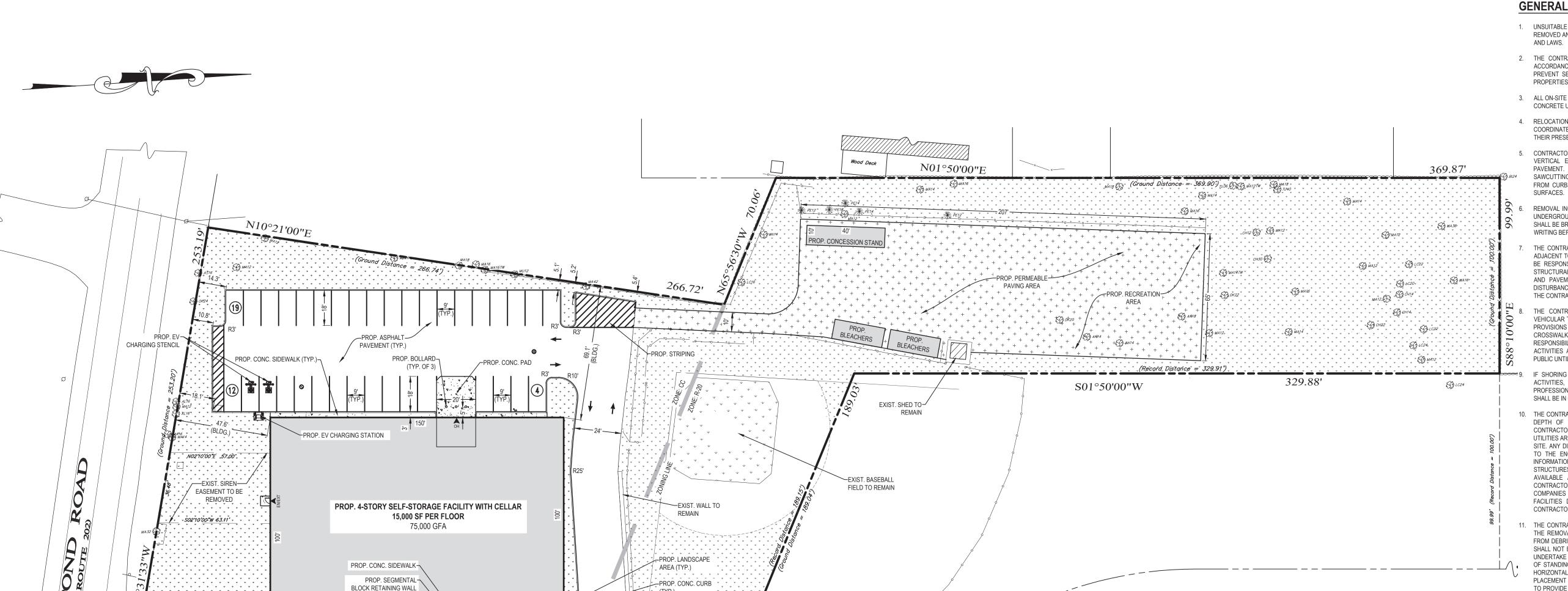
Copied (via email):

Chris Kehoe, AICP, Dir. of Planning & Community Development Thomas Wood, Town Attorney
Michael Cunningham, Deputy Town Attorney
3 Locust Avenue LLC
KPB Properties LLC
JMN Architecture P.C.
Key Civil Engineering P.C.



# Zoning Map - 3 Locust Ave





## LOCUST AVENUE

PROP. ADA RAMP (TYP.

PROP. ADA & 'VAN ACCESSIBLE'

PROP. 'NO PARKING-

ANYTIME' SIGN

SIGNS (TYP. OF 2)

EXIST. TRANSFORMER-

TO REMAIN

PROP. STOP SIGN-

PROP 10' X 10'-

	BULK ZONING TABLE  ZONING DISTRICT: CC  SPECIAL PERMIT FOR SELF-STORAGE FACILITY IN THE CC ZONING DISTRICT					
ITEM	SECTION	CURRENT PERMITTED/REQUIRED	PROPOSED PERMITTED/REQUIRED	PROPOSED		
MINIMUM LOT AREA	307 ATTACH MENT 5	15,000 SF	60,000 SF	110,078.59 SF (2.527 ACRES)		
MINIMUM LOT WIDTH	307 ATTACH MENT 5	100'	250'	253.19'		
MAXIMUM BUILDING HEIGHT	307 ATTACH MENT 5	2 STORIES/35'	4 STORIES/50'	4 STORIES/47.13' MAX HEIGHT		
MINIMUM FRONT YARD	307 ATTACH MENT 5	30'	30'	52.5' (LOCUST AVENUE) 47.6' (ROUTE 202)		
MINIMUM SIDE YARD	307 ATTACH MENT 5	10'	10'	69.1'		
MINIMUM REAR YARD	307 ATTACH MENT 5	10'	10'	N/A		
MAXIMUM BUILDING COVERAGE	307 ATTACH MENT 5	25%	15%	13.63% (15,000 SF) (EXCLUDING PROPOSED CONCESSION STAND)		
MINIMUM LANDSCAPE AREA	307 ATTACH MENT 5	30%	39%	39.5% (43,507 SF)		
MAXIMUM BUILDING FLOOR AREA	307 ATTACH MENT 5	12,000 SF NO SINGLE USE OTHER THAN A FOOD STORE SHALL OCCUPY MORE THAN 4,000 SF	75,000 SF FOR SELF-STORAGE FACILITY	75,000 SF		

AREA (TYP.)

-PROP MONUMENT

SIGN (16 SF)

`S01°50'00!'W

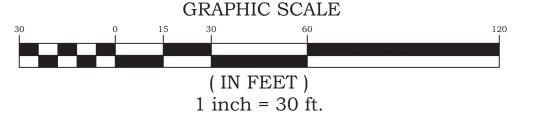
BUILDING HEIGHT CALCULATIONS						
ITEM	SECTION	PROPOSED AVERAGE GRADE ELEVATION 20' FROM BUILDING	PROPOSED TOP OF ROOF ELEVATION	PROPOSED BUILDING HEIGHT		
MAXIMUM BUILDING HEIGHT	307	NORTH ELEVATION = 390.10 EAST ELEVATION = 384.80 SOUTH ELEVATION = 388.25 WEST ELEVATION = 392.55	NORTH ELEVATION = 431.93' EAST ELEVATION = 431.93' SOUTH ELEVATION = 431.93' WEST ELEVATION = 431.93'	NORTH = 41.83' EAST = 47.13' SOUTH = 43.68' WEST = 39.38'		

Dig Safely.
New York
800-962-7962

www.digsafelynewyork
Call Before You Dig
Wait The Required Time
Confirm Utility Response

**Respect the Marks** 

Dig With Care



#### PARKING CALCULATIONS ITEM SECTION CURRENT PERMITTED/REQUIRED PROPOSED PERMITTED/REQUIRED PROPOSED IINIMUM STALL SIZE 307-33 9' x 18 307-33 25 MINIMUM AISLE WIDTH SELF-STORAGE FACILITY | STALL PER EMPLOYEE + 1 STALL PER 10,000 SF 307-29 SELF-STORAGE FACILITY 38 STALLS (INCLUDING 2 ADA MINIMUM NUMBER OF OF GFA 2 EMPLOYEES = 2 STALLS STALLS) 75,000 SF/10,000 SF = 7.5 STALLS 10 STALLS REQUIRED

ĕPROP. ASPHALT

PAVEMENT (TYP)

	PROPOSED ON-SITE SIGNAGE COMPLIANCE CHART				
ITEM SECTION PERMITTED/REQUIRED PROPOSE					
MAXIMUM FREESTANDING SIZE	245 ATTACHMENT 1	NT 1 MAXIMUM SIZE = 16 SF			
MAXIMUM FREESTANDING HEIGHT	245 ATTACHMENT 1	MAXIMUM HEIGHT = 10'	4.7'		
WALL SIGN SIZE	245 ATTACHMENT 1	1 SF PER 2 LF OF BUILDING FRONTAGE MINUS THE SF OF FREESTANDING OR PROJECTION SIGNS 1 SF PER 2/150SF = 75 SF - 16 SF = 59 SF PERMITTED (2) 44 SF			
WALL SIGN HEIGHT	245 ATTACHMENT 1	10 FEET, BUT NOT ABOVE EAVE LINE	3 FT		



LEGEND

ITEM

PROPERTY LINE

BUILDING

DOOR LOCATION

CONCRETE CURB

SIGN

BOLLARD

UTILITY POLE

CHAIN LINK FENCE

WATER VALVE

FIRE HYDRANT

OVERHEAD WIRE

INLET

MANHOLE

PAVEMENT MARKING

PARKING COUNT

LANDSCAPF/GRASS

WOODED AREA

PERMEABLE PAVING

CONCRETE

EXISTING

—— ОН —

PROPOSED

•

 $\rightarrow$ 

⊗ ⊘

PROPOSED FREESTANDING SIGN (ELEVATION VIEW)

#### **GENERAL SITE NOTES**

- UNSUITABLE MATERIAL, CONSTRUCTION DEBRIS, EXCESS SOILS, ETC. SHALL BE PROPERLY REMOVED AND DISPOSED OF OFF-SITE IN ACCORDANCE WITH ALL APPLICABLE CODES, ORDINANCES, AND LAWS.
- 2. THE CONTRACTOR IS RESPONSIBLE TO TAKE EROSION CONTROL MEASURES NECESSARY IN ACCORDANCE WITH NYS STANDARDS AND SPECIFICATIONS FOR EROSION & SEDIMENT CONTROL TO PREVENT SEDIMENT AND/OR LOOSE DEBRIS FROM WASHING ONTO ADJACENT ROADWAYS AND PROPERTIES
- 3. ALL ON-SITE CONCRETE SHALL BE IN CONFORMANCE WITH ACI PROVISIONS. ALL CURBING SHALL BE
- 4. RELOCATION AND/OR REMOVAL OF EXISTING UTILITY POLES, TRAFFIC SIGNS, ETC., SHALL BE COORDINATED BY THE CONTRACTOR. THE CONTRACTOR IS RESPONSIBLE FOR FIELD-VERIFYING THEIR PRESENCE.
- 5. CONTRACTOR SHALL SAWCUT TO THE FULL DEPTH OF EXISTING PAVEMENT WITH A STRAIGHT VERTICAL EDGE FREE FROM IRREGULARITIES WHEREVER NEW PAVEMENT JOINS EXISTING PAVEMENT. CONTRACTOR SHALL DETERMINE EXACT LOCATION AND EXTENT OF THE REQUIRED SAWCUTTING IN ORDER TO PERFORM THE WORKSCOPE DEPICTED ON THE PLANS. TWO FT MINIMUM FROM CURBS, PADS, WALKS, AND WALLS TO PERMIT PROPER COMPACTION OF THE REPLACED SURFACES.
- 6. REMOVAL INCLUDES, BUT IS NOT LIMITED TO, CURBING, PAVEMENT, UNSUITABLE MATERIALS, AND UNDERGROUND PIPING. QUESTIONABLE ITEMS ENCOUNTERED (ABOVE AND/OR BELOW GRADE) SHALL BE BROUGHT TO THE ATTENTION OF THE OWNER AND ENGINEER OF RECORD IMMEDIATELY IN WRITING BEFORE REMOVAL OR DISTURBANCE.
- THE CONTRACTOR SHALL EXERCISE EXTREME CARE WHEN PERFORMING ANY WORK ACTIVITIES ADJACENT TO EXISTING FOUNDATIONS AND OTHER STRUCTURES TO REMAIN. CONTRACTOR SHALL BE RESPONSIBLE FOR TAKING THE APPROPRIATE MEASURES AS NECESSARY TO ENSURE THE STRUCTURAL STABILITY OF EXPOSED AND/OR BELOW GRADE FOUNDATIONS/ WALLS/ SIDEWALKS AND PAVEMENT TO REMAIN, AND SHALL PROVIDE A SAFE WORK AREA. ANY DAMAGE OR DISTURBANCE DUE TO SUBJECT WORKSCOPE SHALL BE REPAIRED TO LIKE-KIND CONDITIONS AT THE CONTRACTOR'S EXPENSE.
- THE CONTRACTOR SHALL TAKE APPROPRIATE MEASURES TO PROTECT PEDESTRIANS AND VEHICULAR TRAFFIC DURING REMOVAL ACTIVITIES. ANY TRAFFIC CONTROL, ACCESS, AND SAFETY PROVISIONS WITHIN THE R.O.W. AND ACCESS ROUTES (E.G. ACCESSIBLE RAMPS, PEDESTRIAN CROSSWALKS, SIDEWALKS, PAVEMENT STRIPING, ETC.) SHALL BE THE CONTRACTOR'S RESPONSIBILITY. THE CONTRACTOR SHALL DETERMINE APPROPRIATENESS OF REMOVAL ACTIVITIES AND PROVIDE TEMPORARY MEASURES FOR THE PROTECTION AND SAFETY OF THE PUBLIC UNTIL PERMANENT COMPONENTS/REPLACEMENTS CAN BE INSTALLED.
- IF SHORING AT A DEPTH GREATER THAN 5' IS REQUIRED TO ACCOMMODATE CONSTRUCTION ACTIVITIES, IT SHALL BE THE CONTRACTOR'S RESPONSIBILITY TO RETAIN A LICENSED PROFESSIONAL ENGINEER TO DESIGN THE REQUIRED SHEETING AND SHORING DETAILS. SHEETING SHALL BE IN CONFORMANCE WITH OSHA REQUIREMENTS.
- 10. THE CONTRACTOR SHALL BE RESPONSIBLE FOR VERIFYING THE EXACT LOCATION, SIZE, TYPE, AND DEPTH OF UTILITIES, PIPING, DRYWELLS, ETC. PRIOR TO THE START OF ANY WORK. THE CONTRACTOR MUST CONTACT THE APPROPRIATE LOCAL "ONE CALL" SYSTEM TO ENSURE THAT ALL UTILITIES ARE PROPERLY AND COMPLETELY MARKED OUT IN THE FIELD PRIOR TO ANY WORK AT THE SITE. ANY DISCREPANCIES BETWEEN THE FIELD LOCATIONS AND THE PLANS SHALL BE REPORTED TO THE ENGINEER IN WRITING IMMEDIATELY. THE CONTRACTOR IS ADVISED THAT UTILITY INFORMATION SHOWN ON THE PLAN IS A COMPILATION OF FIELD LOCATIONS, ABOVEGROUND STRUCTURES THAT WERE VISIBLE AND ACCESSIBLE IN THE FIELD, AND RECORD DRAWINGS AVAILABLE AT THE TIME OF THE SURVEY AND MUST BE CONFIRMED ACCORDINGLY. THE CONTRACTOR SHALL COORDINATE UTILITY DISCONNECTION WITH THE APPLICABLE UTILITY COMPANIES PRIOR TO REMOVAL ACTIVITIES. THE CONTRACTOR IS ALSO ADVISED THAT ALL SUCH FACILITIES DISTURBED DURING CONSTRUCTION MUST BE REPAIRED OR REPLACED AT THE CONTRACTOR'S EXPENSE.
- THE CONTRACTOR SHALL COMPLETELY FILL BELOW GRADE AREAS AND VOIDS RESULTING FROM THE REMOVAL OF STRUCTURES AND FOUNDATIONS WITH SOIL CONSISTING OF MATERIALS FREE FROM DEBRIS, TRASH, FROZEN MATERIALS, ROOTS AND OTHER ORGANIC MATTER. STONES USED SHALL NOT BE LARGER THAN 6 INCHES IN DIMENSION. PRIOR TO PLACEMENT OF FILL MATERIALS, UNDERTAKE ALL NECESSARY ACTIONS IN ORDER TO ENSURE THAT AREAS TO BE FILLED ARE FREE OF STANDING WATER, FROST, FROZEN MATERIAL, TRASH AND DEBRIS. PLACE FILL MATERIALS IN HORIZONTAL LAYERS NOT EXCEEDING 6 INCHES IN LOOSE DEPTH AND COMPACT EACH LAYER AT PLACEMENT TO 95% OPTIMUM DENSITY. GRADE THE SURFACE TO MEET ADJACENT CONTOURS AND TO PROVIDE SURFACE DRAINAGE. REFER TO GEOTECHNICAL REPORT (IF PROVIDED) FOR FURTHER RECOMMENDATIONS. REFER TO GRADING PLAN FOR PROPOSED SURFACE ELEVATIONS.
- 12. UNDERGROUND STORAGE TANKS, IF ENCOUNTERED, SHALL BE EMPTIED, CLEANED AND REMOVED FROM THE SITE IN ACCORDANCE WITH FEDERAL, STATE, COUNTY, AND LOCAL REQUIREMENTS.
- 13. PROPOSED TREE PROTECTION FENCE TO BE INSTALLED BEFORE THE START OF REMOVAL ACTIVITIES AND TO BE REMOVED AFTER CONSTRUCTION IS COMPLETE. REFER TO LANDSCAPE PLAN FOR DETAILS.

REFERENCES

THIS PLAN REFERENCES

SURVEY OF PROPERTY

COLD SPRING, NY 10516

JMN ARCHITECTURE P.C.

SAINT JAMES, NY 11780

SUBSOIL INVESTIGATIONS

SOIL MECHANICS DRILLING CORP.

VICINITY MAP BACKGROUND DATA

PROVIDED BY MAPS.GOOGLE.COM

DATED: 02/02/2024

3770 MERRICK ROAD

SEAFORD, NY 11783

DATED: 02/12/2024

PREPARED BY:

406 NORTH COUNTRY ROAD

BUILDING ARCHITECTURAL LAYOUT

BADEY & WATSON SURVEYING & ENGINEERING P.C.

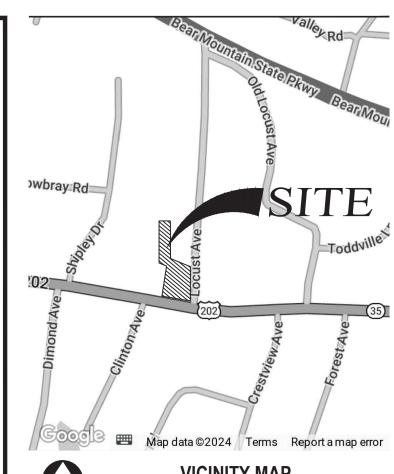
PREPARED BY:

3063 ROUTE P

PREPARED BY:

DATED: 01/11/2024

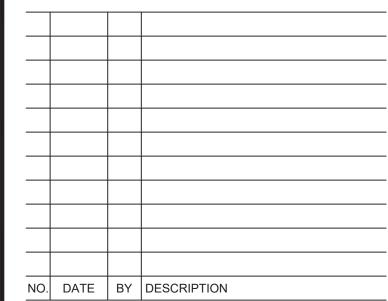
- 14. THE CONTRACTOR SHALL BE RESPONSIBLE FOR COMPLYING WITH THE SPECIFICATIONS OF THE LOCAL AUTHORITIES REGARDING MATERIALS AND INSTALLATION OF PROPOSED WORK, FOR OBTAINING THE REQUIRED PERMITS, SIGN OFFS, AND CONSTRUCTION INSPECTIONS, ACCORDING TO GOVERNING BUILDING CODES AND DISPOSAL OF ALL MATERIAL IN ACCORDANCE WITH STATE AND LOCAL LAW.
- 15. SIDEWALKS, CURBS, OR OTHER EXISTING SITE APPURTENANCES DAMAGED BY CONSTRUCTION SHALL BE REPAIRED OR REPLACED IN KIND OR UNLESS NOTED OTHERWISE (UNO), WHETHER SPECIFIED ON THIS PLAN OR NOT, AT THE SOLE COST OF THE CONTRACTOR.
- 16. THE ENGINEER OF RECORD IS NOT RESPONSIBLE FOR CONSTRUCTION MEANS AND METHODS.
- SEQUENCE AND COORDINATION OF CONSTRUCTION IS SOLELY THE CONTRACTOR'S RESPONSIBILITY
   ANY UTILITIES INCLUDING POLES REQUIRED TO BE RELOCATED DUE TO THE INSTALLATION OF THE REQUIRED IMPROVEMENTS SHALL BE RELOCATED AT THE EXPENSE OF THE APPLICANT/OWNER/DEVELOPER/CONTRACTOR.
- 19. ALL TRAFFIC ROAD MARKINGS, ROAD SIGNS, AND LIGHT SIGNALS THAT MAY HAVE BEEN MOVED OR DAMAGED IN THE PROCESS OF CONSTRUCTION SHALL BE RESTORED AT THE APPLICANT'S EXPENSE TO AT LEAST THE SAME QUALITY AND CHARACTERISTICS THAT EXISTED BEFORE CONSTRUCTION BEGAN. THE APPLICANT SHALL BE FURTHER RESPONSIBLE TO INSURE THAT, IN THE ROADWAYS ADJACENT TO THE CONSTRUCTION SITE, THESE MARKINGS, SIGNS AND SIGNALS, ARE MAINTAINED DURING THE ENTIRE PERIOD OF CONSTRUCTION. IF REPLACEMENT OR UPGRADE IS REQUIRED, SAME MUST BE APPROVED BY THE TOWN OF CORTLANDT DEPARTMENT OF ENGINEERING SERVICES, DIVISION OF TRAFFIC SAFETY AND TRANSPORTATION PLANNING.
- 20. ALL ACCESSIBLE PARKING, CURB RAMPS, AND OTHER APPURTENANCES OF ACCESSIBLE ROUTES ARE TO MEET THE REQUIREMENTS OF THE 2020 NYS BUILDING CODE CHAPTER 11-ACCESSIBILTY, AND ICC/ANSI A117.1 2009.
- 21. IT IS THE RESPONSIBILITY OF THE CONTRACTOR TO REVIEW ALL OF THE DRAWINGS AND SPECIFICATIONS ASSOCIATED WITH THE PROJECT WORKSCOPE PRIOR TO THE INITIATION OF CONSTRUCTION. SHOULD THE CONTRACTOR FIND A CONFLICT WITH THE DOCUMENTS RELATIVE TO THE SPECIFICATIONS OR THE RELATIVE CODES, IT IS THE CONTRACTOR'S RESPONSIBILITY TO NOTIFY THE PROJECT ENGINEER IN WRITING PRIOR TO THE START OF CONSTRUCTION. FAILURE BY THE CONTRACTOR TO NOTIFY THE PROJECT ENGINEER SHALL CONSTITUTE ACCEPTANCE OF FULL RESPONSIBILITY BY THE CONTRACTOR TO COMPLETE THE SCOPE OF WORK AS DEFINED BY THE DRAWINGS AND IN FULL COMPLIANCE WITH LOCAL REGULATIONS AND CODE.
- 22. THE CONTRACTOR SHALL COMPLY TO THE FULLEST EXTENT WITH THE LATEST O.S.H.A. STANDARDS AND REGULATIONS, OR ANY OTHER AGENCY HAVING JURISDICTION FOR EXCAVATION AND TRENCHING PROCEDURES. THE CONTRACTOR IS RESPONSIBLE FOR DETERMINING THE "MEANS AND METHODS" REQUIRED TO MEET THE INTENT AND PERFORMANCE CRITERIA OF O.S.H.A., AS WELL AS ANY OTHER ENTITY THAT HAS JURISDICTION FOR EXCAVATION AND/OR TRENCHING PROCEDURES.
- 23. THE TOPS OF EXISTING MANHOLES, INLET STRUCTURES, AND SANITARY CLEAN-OUT TOPS SHALL BE ADJUSTED, IF REQUIRED, TO MATCH PROPOSED GRADES IN ACCORDANCE WITH ALL APPLICABLE STANDARDS.
- 24. IN CASE OF DISCREPANCIES BETWEEN PLANS AND FIELD CONDITIONS, IMMEDIATELY NOTIFY THE PROJECT ENGINEER IN WRITING OF ANY CONFLICTS.
- 25. CONTRACTOR SHALL BE REQUIRED TO SECURE ALL NECESSARY PERMITS AND APPROVALS FOR ALL OFF-SITE MATERIAL SOURCES AND DISPOSAL FACILITIES. CONTRACTOR SHALL SUPPLY A COPY OF APPROVALS TO PROJECT ENGINEER AND OWNER PRIOR TO INITIATING WORK.
- 26. CONTRACTOR SHALL DOCUMENT, WITH PHOTOS, CRITICAL STAGES OF CONSTRUCTION AND PROVIDE TO ENGINEER OF RECORD AT END OF CONSTRUCTION.
- 27. THE CONTRACTOR SHALL PERFORM THE WORK AS SHOWN ON THE PLANS AND SPECIFIED HEREIN. THE PLANS SHOW THE GENERAL SCOPE OF THE WORK AND DO NOT NECESSARILY SHOW ALL DETAILS REQUIRED FOR COMPLETE FINISHED WORKING SYSTEMS. THE CONTRACTOR SHALL BE RESPONSIBLE FOR FURNISHING ALL MATERIALS AND LABOR AS NECESSARY FOR THE CONSTRUCTION OF COMPLETE WORKING SYSTEMS.
- 28. ELECTRICAL WORK SHALL BE IN CONFORMANCE WITH THE NATIONAL ELECTRICAL CODE (NEC).
- 29. ALL EXCAVATIONS SHALL BE BACKFILLED AT THE END OF EACH WORK DAY OR PROTECTED WITH TEMPORARY FENCING IN COMPLIANCE WITH OSHA REQUIREMENTS.
- 30. DEWATERING (IF REQUIRED) SHALL BE PERFORMED IN ACCORDANCE WITH LOCAL & STATE REGULATIONS, AND IT IS THE RESPONSIBILITY OF THE CONTRACTOR TO OBTAIN ANY NECESSARY ASSOCIATED DISCHARGE PERMITS.
- 31. SIGNS TO BE FILED UNDER SEPARATE APPLICATIONS BY OTHERS.




N.T.S.

#### PROJECT DATA

PLICANT/OWNER	3 LOCUST AVENUE LLC 42 AQUEDUCT ROAD GARRISON, NY 10524
MAP NUMBER	Sect.34.5, Block 2, Lot 6
E AREA	110,078.59 SF (2.527 Acres)
RRENT USE	CON ED TRAINING CENTER
POSED USE	SELF-STORAGE FACILITY
STING FOOTPRINT	5 786 SF



REVISIONS



664 BLUE POINT ROAD, UNIT B HOLTSVILLE, NEW YORK 11742 (631) 961-0506 www.KeyCivilEngineering.com

PROJECT NAME

# PROPOSED SELF-STORAGE FACILITY

3 LOCUST AVENUE CORTLAND MANOR, NY 10567 COUNTY OF WESTCHESTER SECT.: 34.5, BLOCK: 2, LOT: 6

DRAWING TITLE

## SITE PLAN

DATE:	03/22/2024			
SCALE:	SCALE: 1" = 30"			
PROJECT NUMBER: 2400				
DRAWING BY:	JR			
CHECKED BY: JF				
APPROVED BY:				
SEAL & SIGNATURE:	ALTERATION OR ADDITION TO THIS DOCUMENT EXCEPT BY A LICENSED			



PROFESSIONAL ENGINEER IS A
VIOLATION OF SECTION 7209,
SUB-DIVISION 2, OF THE NEW YORK
STATE EDUCATION LAW.

DRAWING No:

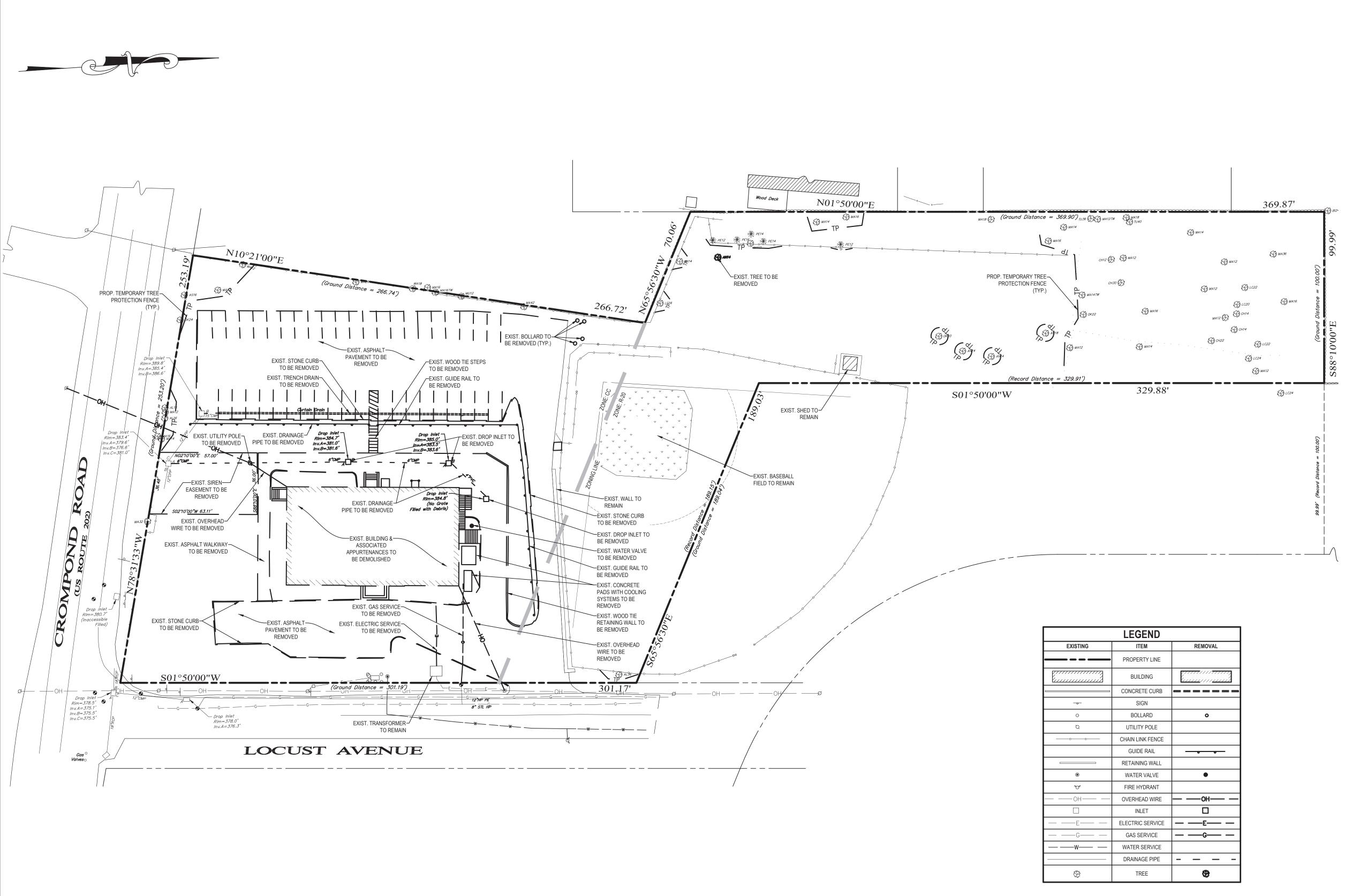
C-1

PAGE No: 1 OF 9

Civil\Projects\2024\24001\_KPB Properties\_3 Locust Avenue\_Cortlandt Manor\Drawings\Key Civil\24001\_2024.03.22\_SPP

MARC PILOTTA, P.E.

NEW YORK STATE PROFESSIONAL ENGINEER #081558



#### SITE REMOVAL NOTES

1. REFER TO SITE PLAN (SHEET C-1) FOR ADDITIONAL NOTES.

GEOTECHNICAL ENGINEER FOR INSPECTION AND CERTIFICATION.

- 2. THE CONTRACTOR SHALL ENSURE ANY EXISTING ASBESTOS CONTAINING MATERIALS ARE REMOVED FROM SUBJECT PREMISES PRIOR TO REMOVAL ACTIVITIES AND SHALL
- PERFORM ALL AGENCY NOTIFICATIONS AS REQUIRED. 3. EXCAVATION SHALL BE PROPERLY BACKFILLED WITH CLEAN, SUITABLE MATERIAL. THE CONTRACTOR SHALL REFER TO THE GEOTECHNICAL REPORT OR CONSULT WITH THE
- 4. THE CONTRACTOR SHALL INSTALL A TEMPORARY PROTECTIVE FENCE IN ACCORDANCE WITH FEDERAL, STATE, COUNTY AND LOCAL CODES AND REGULATIONS AT LOCATIONS WHERE HAZARDOUS CONDITIONS EXIST AS A RESULT OF REMOVAL ACTIVITIES.
- 5. THE UTILITY INFORMATION SHOWN ON THE PLAN IS A COMPILATION OF FIELD LOCATIONS, ABOVEGROUND STRUCTURES THAT WERE VISIBLE AND ACCESSIBLE IN THE FIELD, AND RECORD DRAWINGS AVAILABLE AT THE TIME OF THE SURVEY. THE FEASIBILITY OF ALL UTILITIES (DRAINAGE, SEWER, WATER, GAS, ELECTRIC, PHONE, CABLE, ETC.) AND /OR UNDERGROUND STRUCTURES TO BE REMOVED OR RELOCATED HAS NOT BEEN CONFIRMED WITH THE GOVERNING AGENCIES AND MUST BE REVIEWED FURTHER PRIOR TO PREPARATION OF CONSTRUCTION DOCUMENTS.
- 6. PRIOR TO STARTING ANY DEMOLITION, THE CONTRACTOR IS RESPONSIBLE FOR/TO: a. ENSURE COPIES OF ALL PERMITS AND APPROVALS MUST BE MAINTAINED ON
  - SITE AND AVAILABLE FOR REVIEW. b. INSTALLING THE REQUIRED SOIL EROSION AND SEDIMENT CONTROL MEASURES
  - PRIOR TO SITE DISTURBANCE. c. PROTECTING AND MAINTAINING IN OPERATION, ALL ACTIVE SYSTEMS THAT ARE
  - NOT BEING REMOVED DURING ALL DEMOLITION ACTIVITIES. d. COORDINATION WITH UTILITY COMPANIES REGARDING WORKING "OFF-PEAK" HOURS OR ON WEEKENDS AS MAY BE REQUIRED TO MINIMIZE THE IMPACT ON THE AFFECTED PARTIES.
  - e. A COMPLETE INSPECTION OF CONTAMINANTS BY A LICENSED ENVIRONMENTAL TESTING AGENCY, OF ALL BUILDINGS AND/OR STRUCTURES TO BE REMOVED. SAME SHALL BE PERFORMED IN ACCORDANCE WITH ALL APPLICABLE LOCAL, STATE, AND FEDERAL ENVIRONMENTAL REGULATIONS. ANY/ALL CONTAMINANTS SHALL BE REMOVED AND DISPOSED OF BY A FEDERALLY LICENSED CONTRACTOR IN ACCORDANCE WITH FEDERAL. STATE. AND LOCAL REGULATIONS. ALL ENVIRONMENTAL WORK INCLUDING HAZARDOUS MATERIAL, SOILS, ASBESTOS, OR OTHER REFERENCED OR IMPLIED HEREIN IS THE SOLE RESPONSIBILITY OF THE ENVIRONMENTAL CONSULTANT.
- 8. IN THE ABSENCE OF SPECIFICATIONS, THE CONTRACTOR SHALL PERFORM EARTH MOVEMENT ACTIVITIES, DEMOLITION AND REMOVAL OF ALL FOUNDATION WALLS, FOOTINGS, AND OTHER MATERIALS WITHIN THE LIMITS OF DISTURBANCE IN ACCORDANCE WITH DIRECTION BY THE STRUCTURAL OR GEO-TECHNICAL ENGINEER.
- 9. CONDUCT DEMOLITION ACTIVITIES IN SUCH A MANNER TO ENSURE MINIMUM INTERFERENCE WITH ROADS, STREETS, SIDEWALKS, WALKWAYS, AND OTHER ADJACENT
- 10. DEMOLITION ACTIVITIES AND EQUIPMENT SHALL NOT USE AREAS OUTSIDE THE DEFINED PROPERTY LINE WITHOUT WRITTEN PERMISSION OF THE OWNER, AND/OR APPROPRIATE GOVERNMENT AGENCY.
- 11. USE DUST CONTROL MEASURES TO LIMIT AIRBORNE DUST AND DIRT RISING AND SCATTERING IN THE AIR IN ACCORDANCE WITH FEDERAL, STATE, AND/OR LOCAL STANDARDS. AFTER THE DEMOLITION IS COMPLETE, ADJACENT STRUCTURES AND IMPROVEMENTS SHALL BE CLEANED OF ALL DUST AND DEBRIS CAUSED BY THE DEMOLITION OPERATIONS. THE CONTRACTOR IS RESPONSIBLE FOR RETURNING ALL ADJACENT AREAS TO THEIR "PRE-DEMOLITION" CONDITION.
- 12. THE CONTRACTOR IS RESPONSIBLE TO SAFEGUARD SITE AS NECESSARY TO PERFORM THE DEMOLITION IN SUCH A MANNER AS TO PREVENT THE ENTRY OF UNAUTHORIZED PERSONS AT ANY TIME.
- 13. THIS PLAN IS INTENDED TO IDENTIFY THOSE EXISTING ITEMS/CONDITIONS WHICH ARE TO BE REMOVED IT IS NOT INTENDED TO PROVIDE DIRECTION OTHER THAN THAT ALL METHODS AND MEANS ARE TO BE IN ACCORDANCE WITH FEDERAL, STATE, LOCAL, AND JURISDICTIONAL REQUIREMENTS. THE CONTRACTOR SHALL BE RESPONSIBLE FOR ALL OSHA AND/OR OTHER SAFETY PRECAUTIONS NECESSARY TO PROVIDE A SAFE WORK
- 14. DEBRIS SHALL NOT BE BURIED ON THE SUBJECT SITE. ALL DEMOLITION WASTES AND DEBRIS (SOLID WASTE) SHALL BE DISPOSED OF IN ACCORDANCE WITH ALL TOWN, COUNTY, STATE, AND FEDERAL LAWS AND APPLICABLE CODES.
- BOARD OF PUBLIC UTILITIES OR CALL DAMAGE PROTECTION SYSTEMS FOR UTILITY MARK OUT IN ADVANCE OF ANY EXCAVATION.
- 16. THE CONTRACTOR IS RESPONSIBLE FOR FIELD VERIFYING ALL EXISTING SITE IMPROVEMENTS AND UTILITIES. ALL DISCREPANCIES SHALL BE IDENTIFIED TO THE
- 17. ALL DEMOLITION DEBRIS TO BE REMOVED BY CONTRACTOR IN ACCORDANCE WITH ALL APPLICABLE REGULATIONS.
- 18. CONTRACTOR SHALL BE RESPONSIBLE TO OBTAIN DEMOLITION PERMIT AND NECESSARY UTILITY DISCONNECTS.



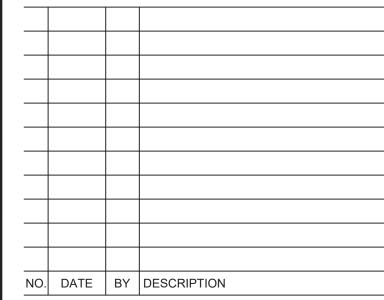


## PROJECT DATA

APPLICANT/OWNER..... 3 LOCUST AVENUE LLC 42 AQUEDUCT ROAD GARRISON, NY 10524 Sect.34.5, Block 2, Lot 6 TAX MAP NUMBER.... SITE AREA.... 110,078.59 SF (2.527 Acres) CURRENT USE.... CON ED TRAINING CENTER PROPOSED USE..... SELF-STORAGE FACILITY

EXISTING FOOTPRINT...... 5,786 SF PROPOSED FOOTPRINT.......... 15,000 SF GROSS FLOOR AREA..... CFLLAR (WITH AREA BREAKDOWN) ENTRY LEVEL...

.. 15,000 SF SECOND LEVEL.. . 15,000 SF THIRD LEVEL.... .. 15,000 SF FOURTH LEVEL... TOTAL.....



REVISIONS



**CIVIL ENGINEERING** 

664 BLUE POINT ROAD, UNIT B **HOLTSVILLE, NEW YORK 11742** (631) 961-0506 www.KeyCivilEngineering.com

PROJECT NAME

## **PROPOSED SELF-STORAGE FACILITY**

3 LOCUST AVENUE CORTLAND MANOR, NY 10567 COUNTY OF WESTCHESTER SECT.: 34.5, BLOCK: 2, LOT: 6

**DRAWING TITLE** 

# SITE REMOVALS PLAN

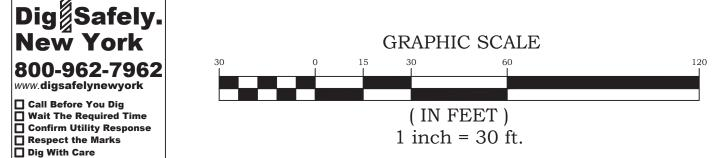
DATE:	03/22/2024
SCALE:	1" = 30'
PROJECT NUMBER:	24001
DRAWING BY:	JR
CHECKED BY:	JF
APPROVED BY:	MP

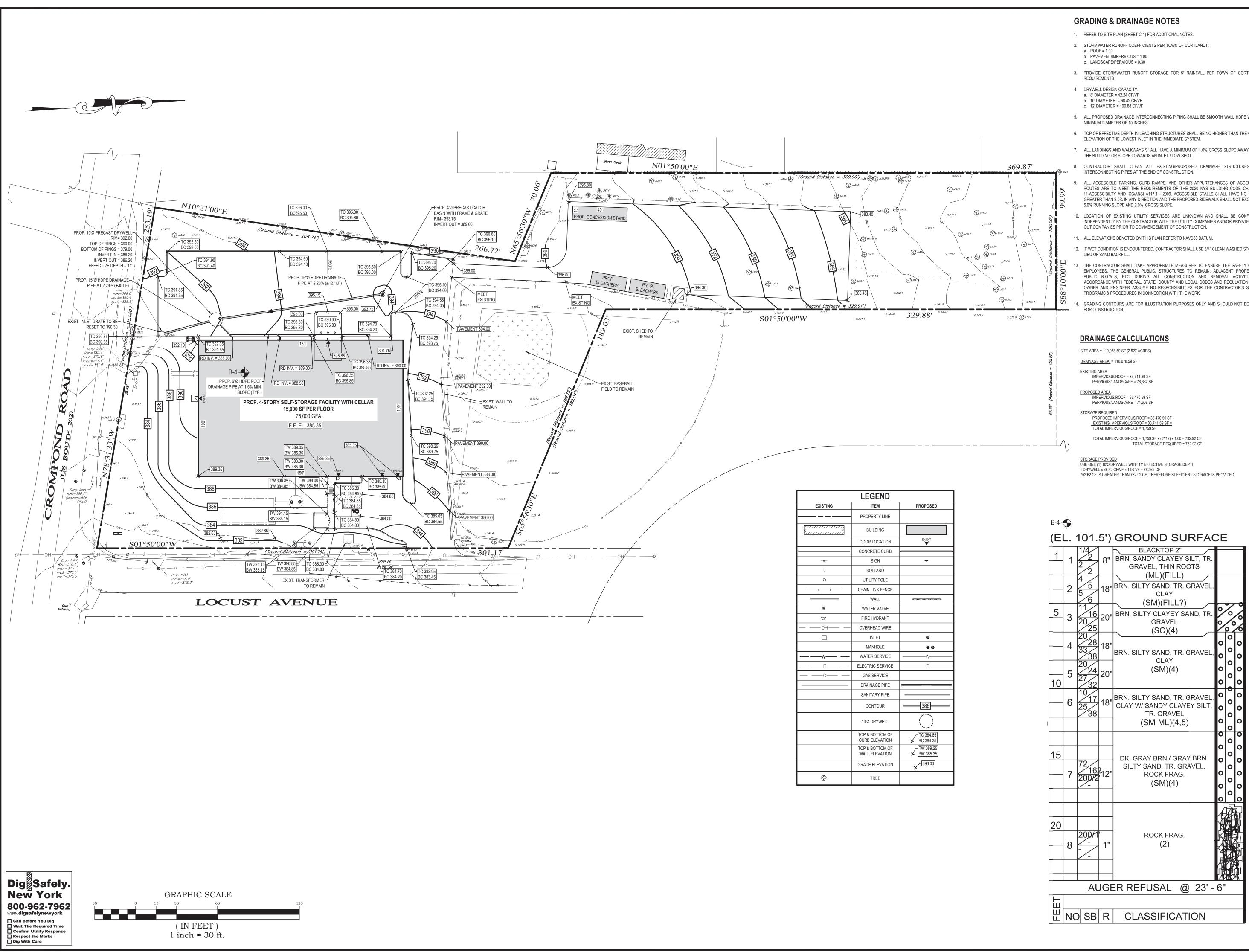


PROFESSIONAL ENGINEER IS A
VIOLATION OF SECTION 7209, SUB-DIVISION 2, OF THE NEW YORK STATE EDUCATION LAW.

DRAWING No:

MARC PILOTTA, P.E. PAGE No: NEW YORK STATE PROFESSIONAL ENGINEER #081558







- 2. STORMWATER RUNOFF COEFFICIENTS PER TOWN OF CORTLANDT:
- b. PAVEMENT/IMPERVIOUS = 1.00
- 3. PROVIDE STORMWATER RUNOFF STORAGE FOR 5" RAINFALL PER TOWN OF CORTLANDT
- a. 8' DIAMETER = 42.24 CF/VF
- 5. ALL PROPOSED DRAINAGE INTERCONNECTING PIPING SHALL BE SMOOTH WALL HDPE WITH A
- 6. TOP OF EFFECTIVE DEPTH IN LEACHING STRUCTURES SHALL BE NO HIGHER THAN THE GRATE ELEVATION OF THE LOWEST INLET IN THE IMMEDIATE SYSTEM.
- 7. ALL LANDINGS AND WALKWAYS SHALL HAVE A MINIMUM OF 1.0% CROSS SLOPE AWAY FROM THE BUILDING OR SLOPE TOWARDS AN INLET / LOW SPOT.
- 8. CONTRACTOR SHALL CLEAN ALL EXISTING/PROPOSED DRAINAGE STRUCTURES AND
- ALL ACCESSIBLE PARKING, CURB RAMPS, AND OTHER APPURTENANCES OF ACCESSIBLE ROUTES ARE TO MEET THE REQUIREMENTS OF THE 2020 NYS BUILDING CODE CHAPTER 11-ACCESSIBILTY AND ICC/ANSI A117.1 - 2009. ACCESSIBLE STALLS SHALL HAVE NO SLOPE GREATER THAN 2.0% IN ANY DIRECTION AND THE PROPOSED SIDEWALK SHALL NOT EXCEED A
- LOCATION OF EXISTING UTILITY SERVICES ARE UNKNOWN AND SHALL BE CONFIRMED INDEPENDENTLY BY THE CONTRACTOR WITH THE UTILITY COMPANIES AND/OR PRIVATE MARK OUT COMPANIES PRIOR TO COMMENCEMENT OF CONSTRUCTION.
- 11. ALL ELEVATIONS DENOTED ON THIS PLAN REFER TO NAVD88 DATUM.
- 12. IF WET CONDITION IS ENCOUNTERED, CONTRACTOR SHALL USE 3/4" CLEAN WASHED STONE IN
- THE CONTRACTOR SHALL TAKE APPROPRIATE MEASURES TO ENSURE THE SAFETY OF ITS EMPLOYEES, THE GENERAL PUBLIC, STRUCTURES TO REMAIN, ADJACENT PROPERTIES, PUBLIC R.O.W.'S, ETC. DURING ALL CONSTRUCTION AND REMOVAL ACTIVITIES IN ACCORDANCE WITH FEDERAL, STATE, COUNTY AND LOCAL CODES AND REGULATIONS, THE OWNER AND ENGINEER ASSUME NO RESPONSIBILITIES FOR THE CONTRACTOR'S SAFETY
- GRADING CONTOURS ARE FOR ILLUSTRATION PURPOSES ONLY AND SHOULD NOT BE USED

#### DRAINAGE CALCULATIONS

PERVIOUS/LANDSCAPE = 76,367 SF

STORAGE REQUIRED
PROPOSED IMPERVIOUS/ROOF = 35,470.59 SF -

TOTAL IMPERVIOUS/ROOF = 1,759 SF x (5"/12) x 1.00 = 732.92 CF TOTAL STORAGE REQUIRED = 732.92 CF

STORAGE PROVIDED
USE ONE (1) 10'Ø DRYWELL WITH 11' EFFECTIVE STORAGE DEPTH

# (EL. 101.5') GROUND SURFACE

1	1	2 2	8"	BRN. SANDY CLAYEY SILT, TR. GRAVEL, THIN ROOTS			
	2	4 5 5	18"	(ML)(FILL) BRN. SILTY SAND, TR. GRAVEL, CLAY	H		1
5	3	6 11 16 20 25	20"	(SM)(FILL?) BRN. SILTY CLAYEY SAND, TR. GRAVEL	000		0/0
	4	20 28 33 38	18"	BRN. SILTY SAND, TR. GRAVEL,	0 0	o o o	0
10	5	20 24 27 32	20"	CLAY (SM)(4)	0 0	0 0 0	0 0
	6	10 17 25 38	18"	TR. GRAVEL	0	0 0	0
				(SM-ML)(4,5)	0	0	0
15	7	72 162	212"	DK. GRAY BRN./ GRAY BRN. SILTY SAND, TR. GRAVEL, ROCK FRAG.	0 0 0	0	0
		200/2		(SM)(4)	0 0	0	0
20	8	20071 - - -	" 1"	ROCK FRAG. (2)			
		AL	JGE	ER REFUSAL @ 23' -	作 6"		

owbray Rd Map data ©2024 Terms Report a map error

PROJECT DATA

3 LOCUST AVENUE LLC

APPLICANT/OWNER..... 42 AQUEDUCT ROAD GARRISON, NY 10524

TAX MAP NUMBER.... Sect.34.5, Block 2, Lot 6 SITE AREA..... 110,078.59 SF (2.527 Acres) CURRENT USE..... CON ED TRAINING CENTER

PROPOSED USE..... SELF-STORAGE FACILITY EXISTING FOOTPRINT...... 5,786 SF PROPOSED FOOTPRINT....... 15,000 SF

GROSS FLOOR AREA..... CELLAR.... (WITH AREA BREAKDOWN) ENTRY LEVEL.. .. 15,000 SF SECOND LEVEL.. . 15,000 SF THIRD LEVEL.... .. 15,000 SF FOURTH LEVEL...

TOTAL.....

NO. DATE BY DESCRIPTION

REVISIONS



**CIVIL ENGINEERING** 

664 BLUE POINT ROAD, UNIT B **HOLTSVILLE, NEW YORK 11742** (631) 961-0506 www.KeyCivilEngineering.com

PROJECT NAME

**PROPOSED SELF-STORAGE FACILITY** 

> 3 LOCUST AVENUE CORTLAND MANOR, NY 10567 COUNTY OF WESTCHESTER SECT.: 34.5, BLOCK: 2, LOT: 6

DRAWING TITLE

# **GRADING & DRAINAGE** PLAN

DATE:	03/22/2024
SCALE:	1" = 30'
PROJECT NUMBER:	24001
DRAWING BY:	JR
CHECKED BY:	JF
APPROVED BY:	MP

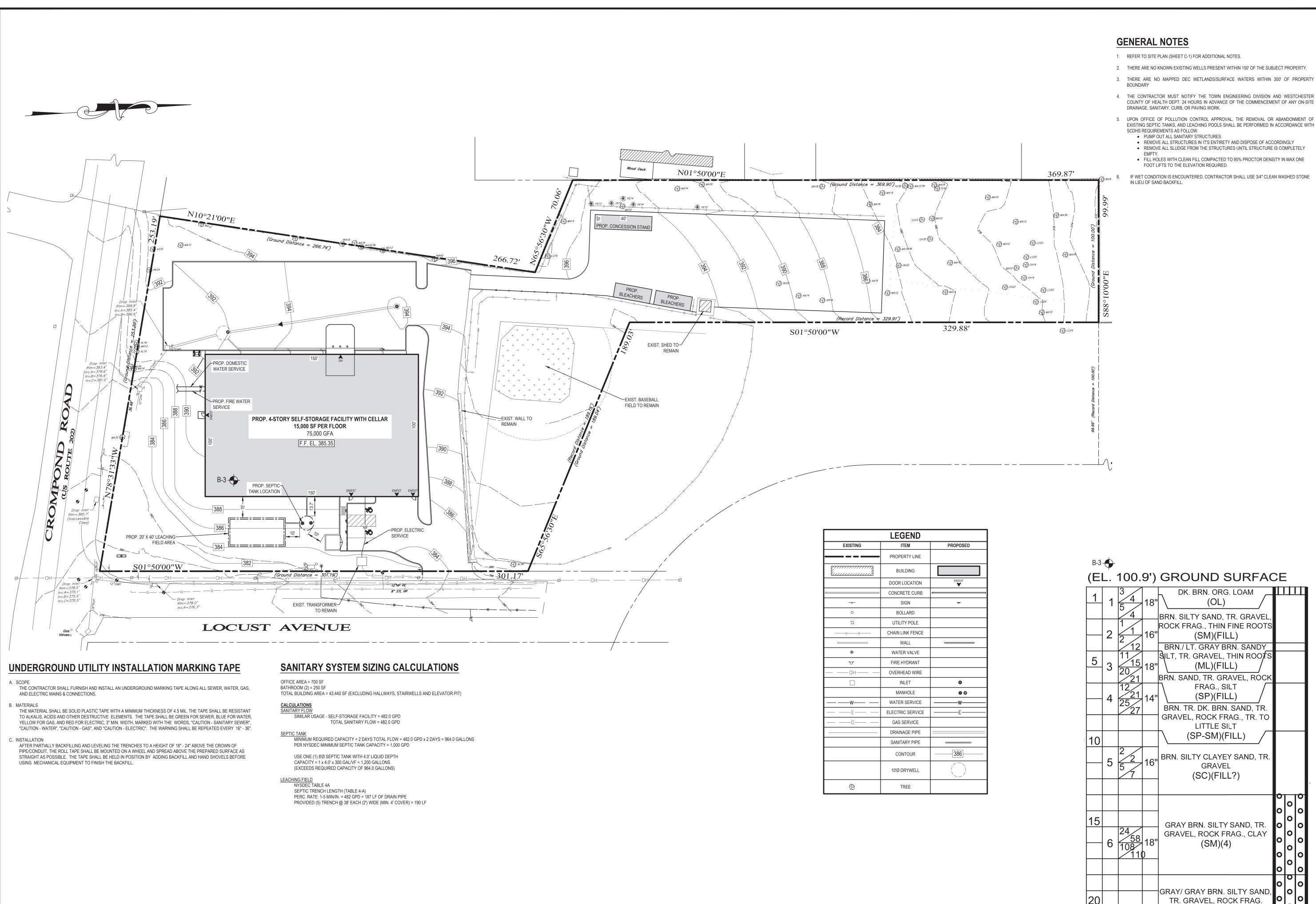


ALTERATION OR ADDITION TO THIS DOCUMENT EXCEPT BY A LICENSED PROFESSIONAL ENGINEER IS A VIOLATION OF SECTION 7209, SUB-DIVISION 2, OF THE NEW YORK STATE EDUCATION LAW. DRAWING No:

MARC PILOTTA, P.E.

NEW YORK STATE PROFESSIONAL ENGINEER #081558

PAGE No: 3 OF 9



- 1. REFER TO SITE PLAN (SHEET C-1) FOR ADDITIONAL NOTES.
- 2. THERE ARE NO KNOWN EXISTING WELLS PRESENT WITHIN 150' OF THE SUBJECT PROPERTY.
- 3. THERE ARE NO MAPPED DEC WETLANDS/SURFACE WATERS WITHIN 300' OF PROPERTY
- 4. THE CONTRACTOR MUST NOTIFY THE TOWN ENGINEERING DIVISION AND WESTCHESTER COUNTY OF HEALTH DEPT. 24 HOURS IN ADVANCE OF THE COMMENCEMENT OF ANY ON-SITE
- DRAINAGE, SANITARY, CURB, OR PAVING WORK. 5. UPON OFFICE OF POLLUTION CONTROL APPROVAL, THE REMOVAL OR ABANDONMENT OF
- SCDHS REQUIREMENTS AS FOLLOW: PUMP OUT ALL SANITARY STRUCTURES
- REMOVE ALL STRUCTURES IN IT'S ENTIRETY AND DISPOSE OF ACCORDINGLY REMOVE ALL SLUDGE FROM THE STRUCTURES UNTIL STRUCTURE IS COMPLETELY
- FILL HOLES WITH CLEAN FILL COMPACTED TO 95% PROCTOR DENSITY IN MAX ONE FOOT LIFTS TO THE ELEVATION REQUIRED.
- IF WET CONDITION IS ENCOUNTERED, CONTRACTOR SHALL USE 3/4" CLEAN WASHED STONE

(SM)(FILL)

(ML)(FILL)

FRAG., SILT

(SP)(FILL)

LITTLE SILT

GRAVEL

(SC)(FILL?)

(SM)(4)

(SM)(4)

CLASSIFICATION

AUGER REFUSAL @ 21' - 8"

出NO SB R

Owbray Rd

Map data ©2024 Terms Report a map error

PROJECT DATA

APPLICANT/OWNER..... 3 LOCUST AVENUE LLC 42 AQUEDUCT ROAD GARRISON, NY 10524 TAX MAP NUMBER..... Sect.34.5, Block 2, Lot 6 SITE AREA..... 110,078.59 SF (2.527 Acres)

CURRENT USE..... ...... CON ED TRAINING CENTER PROPOSED USE...... SELF-STORAGE FACILITY EXISTING FOOTPRINT...... 5,786 SF PROPOSED FOOTPRINT...... 15,000 SF

GROSS FLOOR AREA..... CFLLAR (WITH AREA BREAKDOWN) ENTRY LEVEL.. .. 15,000 SF SECOND LEVEL.. . 15,000 SF THIRD LEVEL.... .. 15,000 SF FOURTH LEVEL.. TOTAL.....

NO. DATE BY DESCRIPTION

**REVISIONS** 



**CIVIL ENGINEERING** 664 BLUE POINT ROAD, UNIT B

**HOLTSVILLE, NEW YORK 11742** (631) 961-0506 www.KeyCivilEngineering.com

PROJECT NAME

**PROPOSED SELF-STORAGE FACILITY** 

> 3 LOCUST AVENUE CORTLAND MANOR, NY 10567 COUNTY OF WESTCHESTER SECT.: 34.5, BLOCK: 2, LOT: 6

**DRAWING TITLE** 

UTILITY PLAN

DATE:	03/22/2024
SCALE:	1" = 30'
PROJECT NUMBER:	24001
DRAWING BY:	JR
CHECKED BY:	JF
APPROVED BY:	MP

SEAL & SIGNATURE

ALTERATION OR ADDITION TO THIS AL LERATION OR ADDITION TO THIS DOCUMENT EXCEPT BY A LICENSED PROFESSIONAL ENGINEER IS A VIOLATION OF SECTION 7209, SUB-DIVISION 2, OF THE NEW YORK STATE EDUCATION LAW. DRAWING No:

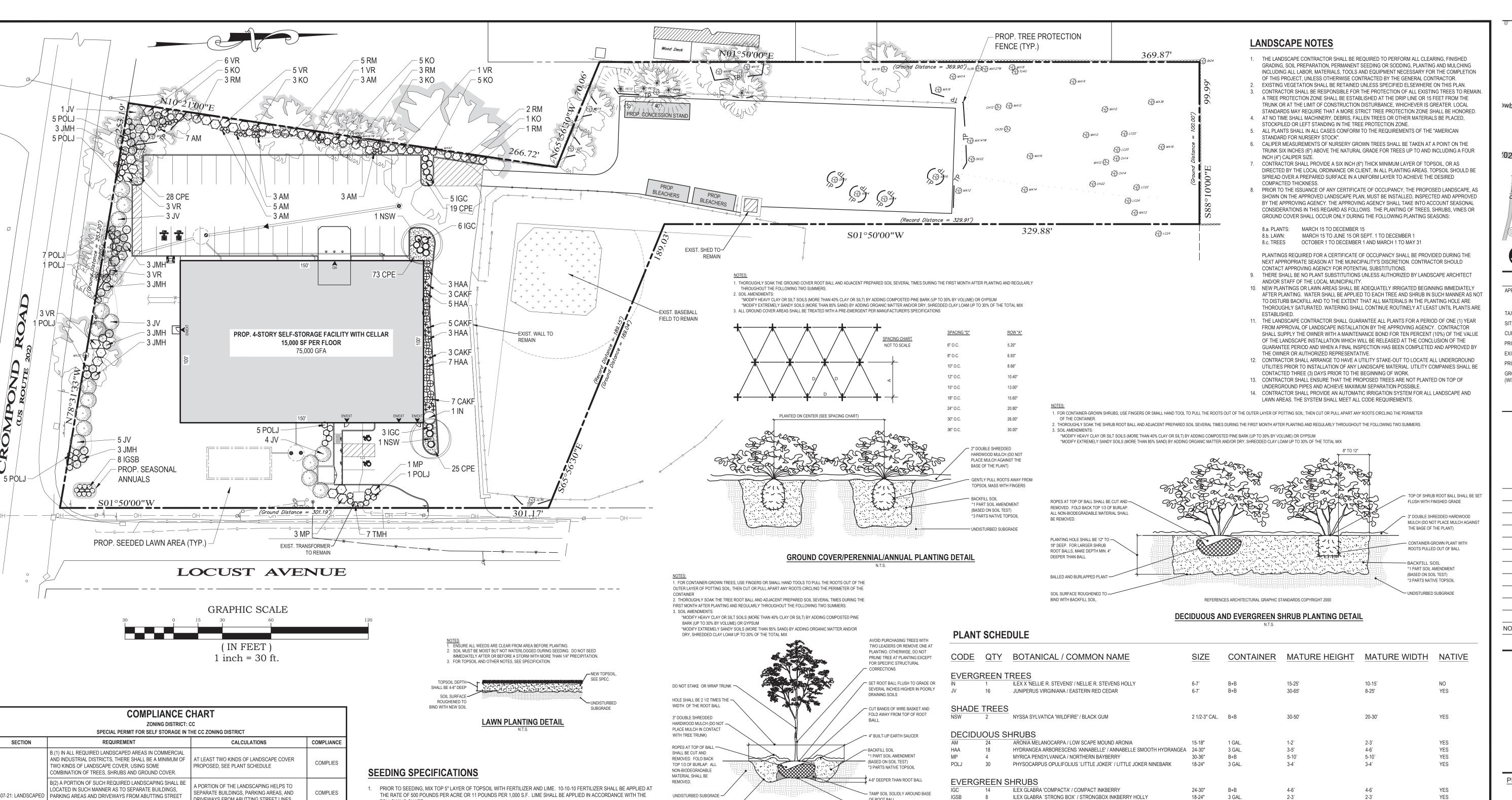
MARC PILOTTA, P.E. PAGE No: NEW YORK STATE PROFESSIONAL ENGINEER #081558

GRAPHIC SCALE (IN FEET)

www.digsafelynewyork ☐ Call Before You Dig
☐ Wait The Required Time
☐ Confirm Utility Response
☐ Respect the Marks
☐ Dig With Care 1 inch = 30 ft.

Dig Safely.

800-962-7962



	ZONING DISTRICT: ( SPECIAL PERMIT FOR SELF STORAGE IN T		
SECTION	REQUIREMENT	CALCULATIONS	COMPLIANCE
	B.(1) IN ALL REQUIRED LANDSCAPED AREAS IN COMMERCIAL AND INDUSTRIAL DISTRICTS, THERE SHALL BE A MINIMUM OF TWO KINDS OF LANDSCAPE COVER, USING SOME COMBINATION OF TREES, SHRUBS AND GROUND COVER.	AT LEAST TWO KINDS OF LANDSCAPE COVER PROPOSED, SEE PLANT SCHEDULE	COMPLIES
307-21: LANDSCAPED COVERAGE	B(2) A PORTION OF SUCH REQUIRED LANDSCAPING SHALL BE LOCATED IN SUCH MANNER AS TO SEPARATE BUILDINGS, PARKING AREAS AND DRIVEWAYS FROM ABUTTING STREET LINES.	A PORTION OF THE LANDSCAPING HELPS TO SEPARATE BUILDINGS, PARKING AREAS, AND DRIVEWAYS FROM ABUTTING STREET LINES.	COMPLIES
REQUIREMENTS	B(4) A PORTION OF THE REQUIRED LANDSCAPING SHALL BE USED TO SCREEN TRASH COLLECTION AND OUTDOOR STORAGE AREAS. SUCH SCREENING SHALL INCLUDE:  (A) STRIPS OF LAND AT LEAST FOUR FEET WIDE, DENSELY PLANTED WITH SHRUBS AND/OR TREES; AND/OR  (B) WALLS AND FENCES, NOT OF A CHAIN LINK VARIETY, SUFFICIENT TO PROVIDE VISUAL SCREENING.	TRASH COLLECTION AREA SURROUNDED BY MASONRY ENCLOSURE AND SCREENED BY EVERGREEN TREES IN A MINIMUM 4' WIDE PLANTED BED	COMPLIES
307-22: PARKING LOT LANDSCAPING	A. WHERE THE PROVISION OF OFF-STREET PARKING OF 30 OR MORE CARS IS REQUIRED BY THIS CHAPTER, LANDSCAPED AREAS SHALL BE PROVIDED WITHIN THE PERIMETER OF SAID PARKING AREAS.	MORE THAN 30 PARKING SPACES  TOTAL PARKING AREA: 11,182 S.F.	COMPLIES
REQUIREMENTS	B.(1) REQUIRED LANDSCAPED AREAS PURSUANT TO THIS SECTION SHALL COMPRISE A MINIMUM OF 5% OF THE TOTAL AREA WITHIN THE PERIMETER OF THE PARKING AREA.	REQUIRED 5%: 559 S.F. PROPOSED: 696 S.F. (6.2%)	
307-23: BUFFERING REQUIREMENTS	A. WHERE A LOT IN A NONRESIDENTIAL DISTRICT ABUTS A LOT IN A RESIDENTIAL DISTRICT, A BUFFER STRIP IN THE LOT IN THE NONRESIDENTIAL DISTRICT SHALL BE REQUIRED ALONG THE BOUNDARY OF THE LOT IN THE RESIDENTIAL DISTRICT, EXCEPT THAT NO SUCH BUFFER STRIP SHALL BE REQUIRED ALONG ANY ZONING DISTRICT BOUNDARY LINE WHICH DIVIDES A LOT INTO A RESIDENTIAL AND NONRESIDENTIAL DISTRICT.	RESIDENTIAL DISTRICTS LIE TO THE WEST AND SOUTH WEST: 5.1' SOUTH: 10.8'	VARIANCE
	B.(2) BUFFER STRIPS OF THE FOLLOWING WIDTHS SHALL BE REQUIRED (CC ZONE=25')		
MAXIMUM BUILDING COVERAGE	(3) A SCREEN THAT IS OPAQUE FROM THE GROUND TO A HEIGHT OF AT LEAST SIX FEET, WITH INTERMITTENT VISUAL OBSTRUCTION FROM ABOVE THE OPAQUE PORTION TO A HEIGHT OF AT LEAST 10 FEET, SHALL BE PROVIDED WITHIN THE BUFFER STRIP. THE OPAQUE SCREEN SHALL BE DESIGNED TO EXCLUDE ALL VISUAL CONTACT BETWEEN USES AND TO CREATE A STRONG IMPRESSION OF SPATIAL SEPARATION. THE SCREEN MAY BE COMPOSED OF A WALL, FENCE, LANDSCAPED EARTH BERM, PLANTED VEGETATION OR EXISTING VEGETATION. THE REMAINING PORTION OF THE SCREEN MAY CONTAIN DECIDUOUS PLANTS. EXAMPLES OF SCREENS MEETING THIS STANDARD INCLUDE COMBINATIONS OF THE FOLLOWING:  (A) SMALL TREES PLANTED 20 FEET ON CENTER. (B) LARGE TREES PLANTED 30 FEET ON CENTER AND SIX-FOOT-HIGH EVERGREEN SHRUBBERY PLANTED FOUR FEET ON CENTER.	WEST: EXISTING DECIDUOUS TREES SUPPLEMENTED WITH UNDERSTORY PLANTING OF 6' TALL EVERGREEN SHRUBS  SOUTH: EXISTING DECIDUOUS TREES SUPPLEMENTED WITH 6' TALL EVERGREEN TREES AND UNDERSTORY PLANTING OF 6' TALL EVERGREEN SHRUBS	COMPLIES

(C) TALL EVERGREEN TREES, STAGGER PLANTED, WITH

BRANCHES TOUCHING THE GROUND.

FOLLOWING CHART:

SOIL TEXTURE	TONS/ACRE	LBS/1,000 S.F.
CLAY, CLAY LOAM, AND HIGH ORGANIC SOIL	3	135
SANDY LOAM, LOAM, SILT LOAM	2	90
LOAMY SAND, SAND	1	45

ABOVE APPLICATION RATES FOR FERTILIZER AND LIME ARE STANDARD RATES AND SHALL BE ADJUSTED BASED ON SITE SPECIFIC SOIL TESTS.

- 2. TOPSOIL SHALL BE TILLED, FINE GRADED, AND RAKED FREE OF ALL DEBRIS LARGER THAN 1" IN DIAMETER. ALL LAWN AREAS SHALL BE SLOPED TO DRAIN OR PER THE APPROVED GRADING PLAN.
- 3. CONSULT MANUFACTURER'S RECOMMENDATIONS AND INSTRUCTIONS AND IMPLEMENT AS REQUIRED PRIOR TO
- 4. GENERAL LOW MAINTENANCE SEED MIX

	_		
SEED MIXTURE		LBS/ACRE	LBS/1,000
FINE FESCUE (BLEND)	٦		
HARD FESCUE			
CHEWING FESCUE		130	3.0
STRONG CREEPING RED FESCUE			
KENTUCKY BLUEGRASS	_	45	1.0
PERENNIAL RYEGRASS		20	0.5
WHITE CLOVER		5	0.1
(WHITE CLOVER CAN BE REMOVED WHE	EN USED 1	TO ESTABLISH L	AWNS)

ZONE 5B & 6A: 3/15-5/31 AND 8/1-10/1 ZONE 6B: 3/1-4/30 AND 8/15-10/15 ZONE 7A & 7B: 2/1-4/30 AND 8/15-10/30

NETTING, CRIMPER, OR LIQUID MULCH-BINDER.

(B) FREQUENT MOWING (4-7 DAYS), OCCASIONAL FERTILIZATION, LIME AND WEED CONTROL (C) PERIODIC MOWING (7-14 DAYS), OCCASIONAL FERTILIZATION AND LIME

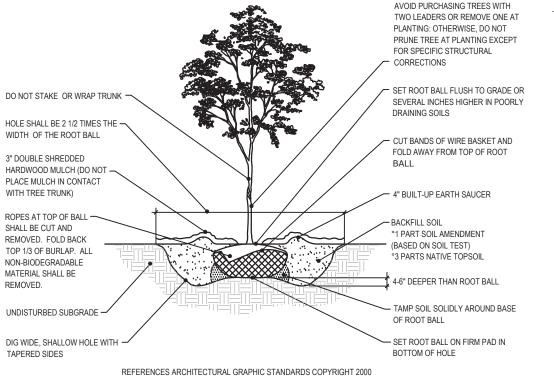
(D) INFREQUENT OR NO MOWING, FERTILIZATION AND LIME THE FIRST YEAR OF ESTABLISHMENT

- 5. SEED SHALL BE APPLIED IN TWO DIRECTIONS AT RIGHT ANGLES TO EACH OTHER. ONCE APPLIED, FIRM THE SOIL WITH A
- CORRUGATED LAWN ROLLER TO PROMOTE SEED-TO-SOIL CONTACT. 6. APPLY UNROTTED SMALL GRAIN STRAW, HAY FREE OF SEEDS, OR SALT HAY TO ALL SEEDED AREAS AT THE RATE OF 1 1/2 -2 TONS PER ACRE OR 70-90 POUNDS PER 1,000 S.F. SPREAD MULCH SO THAT APPROXIMATELY 85% OF THE SOIL

SURFACE IS COVERED. ANCHORING OF MULCH SHALL BE ACCOMPLISHED IMMEDIATELY AFTER PLACEMENT TO MINIMIZE

LOSS BY WIND OR WATER. THIS MAY BE ACCOMPLISHED BY ONE OF THE FOLLOWING METHODS: PEG AND TWINE, MULCH

IRRIGATE NEWLY SEEDED AREAS WITH A MINIMUM OF 1/4 INCH OF WATER TWICE A DAY (NOT DURING PERIODS OF INTENSE SUN) UNTIL VEGETATION IS WELL ESTABLISHED.



#### 1. FOR CONTAINER-GROWN TREES, USE FINGERS OR SMALL HAND TOOLS TO PULL THE ROOTS OUT OF THE OUTER LAYER OF POTTING SOIL; THEN CUT OR PULL APART ANY ROOTS CIRCLING THE PERIMETER OF THE

2. THOROUGHLY SOAK THE TREE ROOT BALL AND ADJACENT PREPARED SOIL SEVERAL TIMES DURING THE

**DECIDUOUS TREE PLANTING DETAIL** 

FIRST MONTH AFTER PLANTING AND REGULARLY THROUGHOUT THE FOLLOWING TWO SUMMERS. SOIL AMENDMENTS: °MODIFY HEAVY CLAY OR SILT SOILS (MORE THAN 40% CLAY OR SILT) BY ADDING COMPOSTED PINE BARK (UP TO 30% BY VOLUME) OR GYPSUM MODIFY EXTREMELY SANDY SOILS (MORE THAN 85% SAND) BY ADDING ORGANIC MATTER AND/OR AVOID PURCHASING TREES WITH DRY, SHREDDED CLAY LOAM UP TO 30% OF THE TOTAL MIX TWO LEADERS OR REMOVE ONE AT PLANTING: OTHERWISE, DO NOT PRUNE TREE AT PLANTING EXCEPT FOR SPECIFIC STRUCTURAL CORRECTIONS SET ROOT BALL FLUSH TO GRADE OR DO NOT STAKE OR WRAP TRUNK -SEVERAL INCHES HIGHER IN POORLY DRAINING SOILS 3" DOUBLE SHREDDED HARDWOOD MULCH (DO NOT-PLACE MULCH IN CONTACT CUT BANDS OF WIRE BASKET AND WITH TREE TRUNK) FOLD AWAY FROM TOP OF ROOT HOLE SHALL BE 2 1/2 TIMES THE WIDTH OF THE ROOT BALL - 4" BUILT-UP EARTH SAUCER ROPES AT TOP OF BALL -SHALL BE CUT AND °1 PART SOIL AMENDMENT REMOVED. FOLD BACK (BASED ON SOIL TEST) TOP 1/3 OF BURLAP. ALL °3 PARTS NATIVE TOPSOIL NON-BIODEGRADABLE MATERIAL SHALL BE 1-6" DEEPER THAN ROOT BAL REMOVED. - TAMP SOIL SOLIDLY AROUND BASE UNDISTURBED SUBGRADE -OF ROOT BALL

REFERENCES ARCHITECTURAL GRAPHIC STANDARDS COPYRIGHT 2000

**EVERGREEN TREE PLANTING DETAIL** 

- SET ROOT BALL ON FIRM PAD IN

BOTTOM OF HOLE

1. TREE PROTECTION FENCE SHALL BE INSTALLED TO FOLLOW TREE CANOPY DRIP LINE OR PROPOSED LIMITS OF DISTURBANCE 2. CONSTRUCTION VEHICLES TO STAY AS FAR AS POSSIBLE FROM TREE PROTECTION FENCE TO PREVENT COMPACTION OF TREE ROOTS. 4' TALL FLUORESCENT -AREA WITHIN TREE ORANGE HIGH-DENSITY PROTECTION ZONE TO CONSTRUCTION FENCE REMAIN UNDISTURBED DURING CONSTRUCTION OR APPROVED EQUAL 6' LONG WOOD OR -STEEL FENCE POSTS POSTS SHALL BE HORIZONTALLY 8' ON AREA OF SITE CONSTRUCTION AREA OF SITE

TREE PROTECTION FENCE DETAIL

JUNIPERUS X MEDIA 'HETZII' / HETZII JUNIPER

CAREX PENSYLVANICA / PENNSYLVANIA SEDGE

RHODODENDRON MAXIMUM / ROSE BAY

TAXUS X MEDIA 'HICKSII' / HICKS YEW

KALMIA LATIFOLIA 'OLYMPIC FIRE' / MOUNTAIN LAUREL

VIBURNUM RHYTIDOPHYLLUM / LEATHERLEAF VIBURNUM

CALAMAGROSTIS X ACUTIFLORA 'KARL FOERSTER' / FEATHER REED GRASS 18-24"

Dig Safely. New York 800-962-7962 ☐ Call Before You Dig

LANDSCAPE ARCHITECT CERTIFICATION

5-10



**DATED:** 03/27/24 O HEREBY CERTIFY TO THE BEST OF WAND BELIEF THAT THE LANDSCAPE

■ Wait The Required Time

Confirm Utility Respons

Respect the Marks

■ Dig With Care

YES

YES

YES

)wbray Rd Map data ©2024 Terms Report a map error

PROJECT DATA

APPLICANT/OWNER.... 3 LOCUST AVENUE LLC 42 AQUEDUCT ROAD GARRISON, NY 10524 Sect.34.5, Block 2, Lot 6 SITE AREA.... 110,078.59 SF (2.527 Acres) CON ED TRAINING CENTER

PROPOSED USE.... SELF-STORAGE FACILITY EXISTING FOOTPRINT...... 5,786 SF PROPOSED FOOTPRINT.......... 15,000 SF GROSS FLOOR AREA CFLLAR (WITH AREA BREAKDOWN) ENTRY LEVEL. . 15.000 SF SECOND LEVEL.. . 15,000 SF THIRD LEVEL... . 15,000 SF

FOURTH LEVEL.

TOTAL....

NO. DATE BY DESCRIPTION

REVISIONS



**CIVIL ENGINEERING** 664 BLUE POINT ROAD, UNIT B **HOLTSVILLE, NEW YORK 11742** (631) 961-0506

www.KeyCivilEngineering.com

PROJECT NAME

## **PROPOSED SELF-STORAGE FACILITY**

3 LOCUST AVENUE CORTLAND MANOR, NY 10567 **COUNTY OF WESTCHESTER** SECT.: 34.5, BLOCK: 2, LOT: 6

**DRAWING** TITLE

# LANDSCAPE PLAN

DATE: 03/22/2024 SCALE: 1" = 30' PROJECT NUMBER: 24001 DRAWING BY: CHECKED BY: APPROVED BY:

SEAL & SIGNATURE

LTERATION OR ADDITION TO THIS VIOLATION OF SECTION 7209, SUB-DIVISION 2, OF THE NEW YORK DRAWING No:

PAGE No:

NEW YORK STATE PROFESSIONAL ENGINEER #081558

MARC PILOTTA, P.E.

# SITE LIGHTING NOTES

- 1. REFER TO SITE PLAN (SHEET C-1) FOR ADDITIONAL NOTES.
- 2. NO REVISIONS, ALTERNATES, OR SUBSTITUTIONS TO THE CONTRACT DOCUMENTS ARE ALLOWED WITHOUT PRIOR WRITTEN APPROVAL FROM THE ENGINEER.
- 3. ILLUMINATION LEVELS SHOWN IN FOOT-CANDLES.
- 4. ILLUMINATION LEVELS ON THIS PLAN HAVE BEEN CALCULATED FOR PROPOSED SITE AREA LIGHTS ONLY. ACTUAL ILLUMINATION LEVELS IN THE FIELD MAY DIFFER FROM THOSE DEPICTED ON THE PLAN DUE TO INTERFERENCE FROM EXISTING/AMBIENT LIGHTING WHOSE ILLUMINATION LEVELS ARE NOT REFLECTED ON THIS PLAN.
- 5. LIGHT CIRCUITRY PLAN PREPARED BY OTHERS.
- 6. EXISTING AREA LIGHT SPECIFICATIONS WERE OBTAINED FROM PHASE 1 SITE PLAN REVIEW: LIGHTING PLAN PREPARED BY SIDNEY B. BOWNE & SONS, LLP, DATED DECEMBER 1, 2010 (REVISION 11).

owbray Rd

APPLICANT/OWNER.....

TAX MAP NUMBER.....

CURRENT USE...... CON ED TRAINING CENTER

PROPOSED USE...... SELF-STORAGE FACILITY

EXISTING FOOTPRINT...... 5,786 SF

PROPOSED FOOTPRINT...... 15,000 SF GROSS FLOOR AREA..... CELLAR.... (WITH AREA BREAKDOWN) ENTRY LEVEL...

NO. DATE BY DESCRIPTION

PROJECT NAME

DRAWING TITLE

DATE:

SCALE:

PROJECT NUMBER:

DRAWING BY:

CHECKED BY:

APPROVED BY:

REVISIONS

**CIVIL ENGINEERING** 

664 BLUE POINT ROAD, UNIT B **HOLTSVILLE, NEW YORK 11742** (631) 961-0506

www.KeyCivilEngineering.com

**PROPOSED** 

**SELF-STORAGE FACILITY** 

3 LOCUST AVENUE CORTLAND MANOR, NY 10567 COUNTY OF WESTCHESTER SECT.: 34.5, BLOCK: 2, LOT: 6

SITE LIGHTING PLAN

Map data ©2024 Terms Report a map error

PROJECT DATA

... 3 LOCUST AVENUE LLC

42 AQUEDUCT ROAD GARRISON, NY 10524

Sect.34.5, Block 2, Lot 6

SECOND LEVEL...

THIRD LEVEL....

FOURTH LEVEL...

TOTAL.....

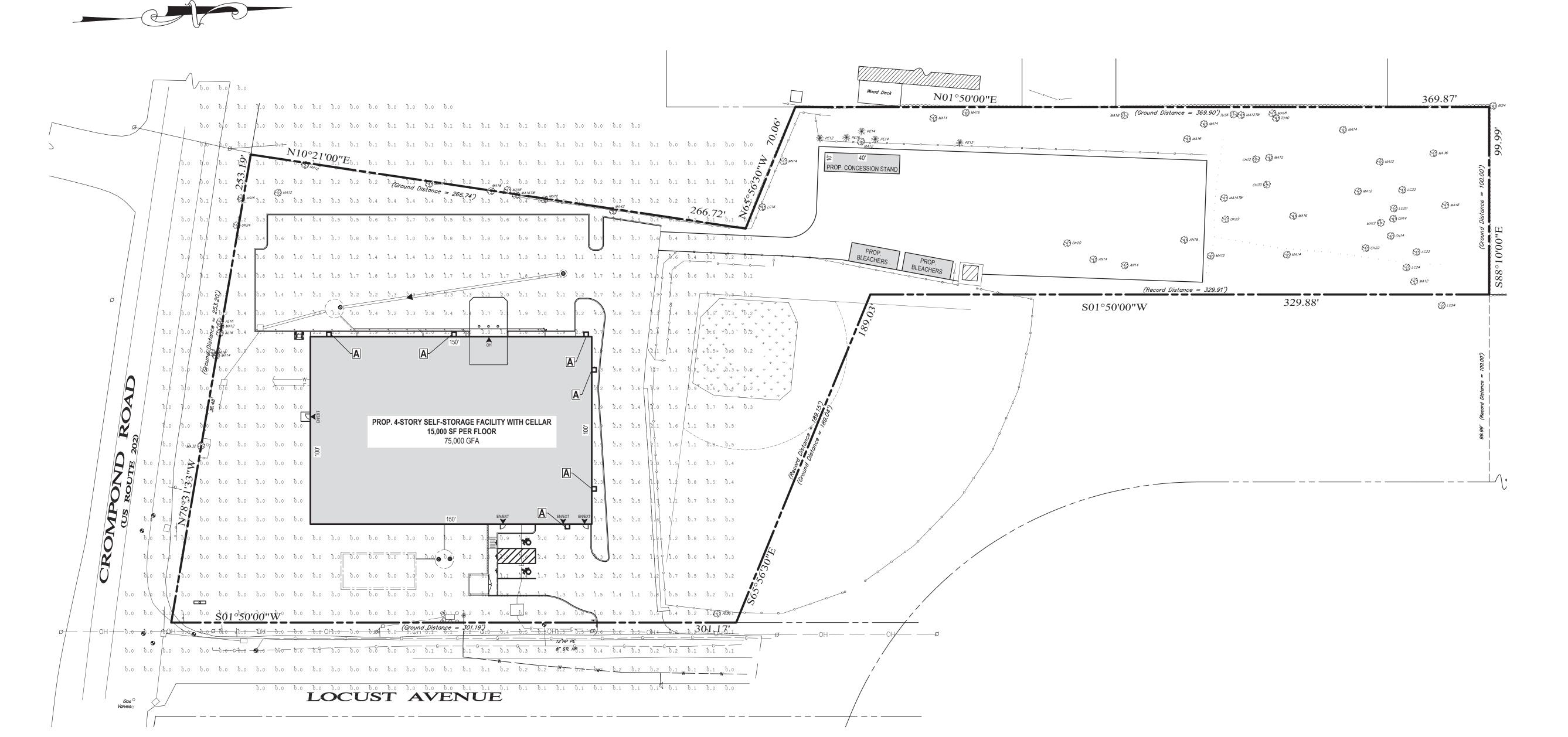
110,078.59 SF (2.527 Acres)

.. 15,000 SF

. 15,000 SF

.. 15,000 SF

7. ILLUMINATION LEVELS SHOWN ON THIS PLAN WERE CALCULATED USING AGI32 PHOTOMETRIC SOFTWARE.



NON ESSENTIAL EXTERIOR LIGHTING SHALL BE TURNED OFF NO LATER THAN 11:00 P.M. FOR BUSINESSES CLOSED BEFORE 9:00 P.M.

	LUMINAIRE SCHEDULE									
SYMBOL	QUANTITY	LABEL	FIXTURE ARRANGEMENT	FIXTURE COUNT	MANUFACTURER / FIXTURE DESCRIPTION / MOUNTING TYPE	MOUNTING HEIGHT	LLF	COLOR TEMPERATURE	ARRANGEMENT WATTS	TOTAL WATTS
0	6	A	SINGLE	1	PROPOSED / LITHONIA / DSXW2-LED-30C-1000-30K-TFTM-MVOLT / BUILDING	18'-0"	0.900	3000 K	109	654.0



d"series

# **BUILDING MOUNTED LUMINAIRE**

MANUFACTURER: LITHONIA MODEL: LABEL: COLOR: DSXW2 TBD BY OWNER

SEAL & SIGNATURE

DRAWING No:

ALTERATION OR ADDITION TO THIS

ALTERATION OR ADDITION TO THIS DOCUMENT EXCEPT BY A LICENSED PROFESSIONAL ENGINEER IS A VIOLATION OF SECTION 7209, SUB-DIVISION 2, OF THE NEW YORK STATE EDUCATION LAW.

03/22/2024

1" = 30'

MARC PILOTTA, P.E.

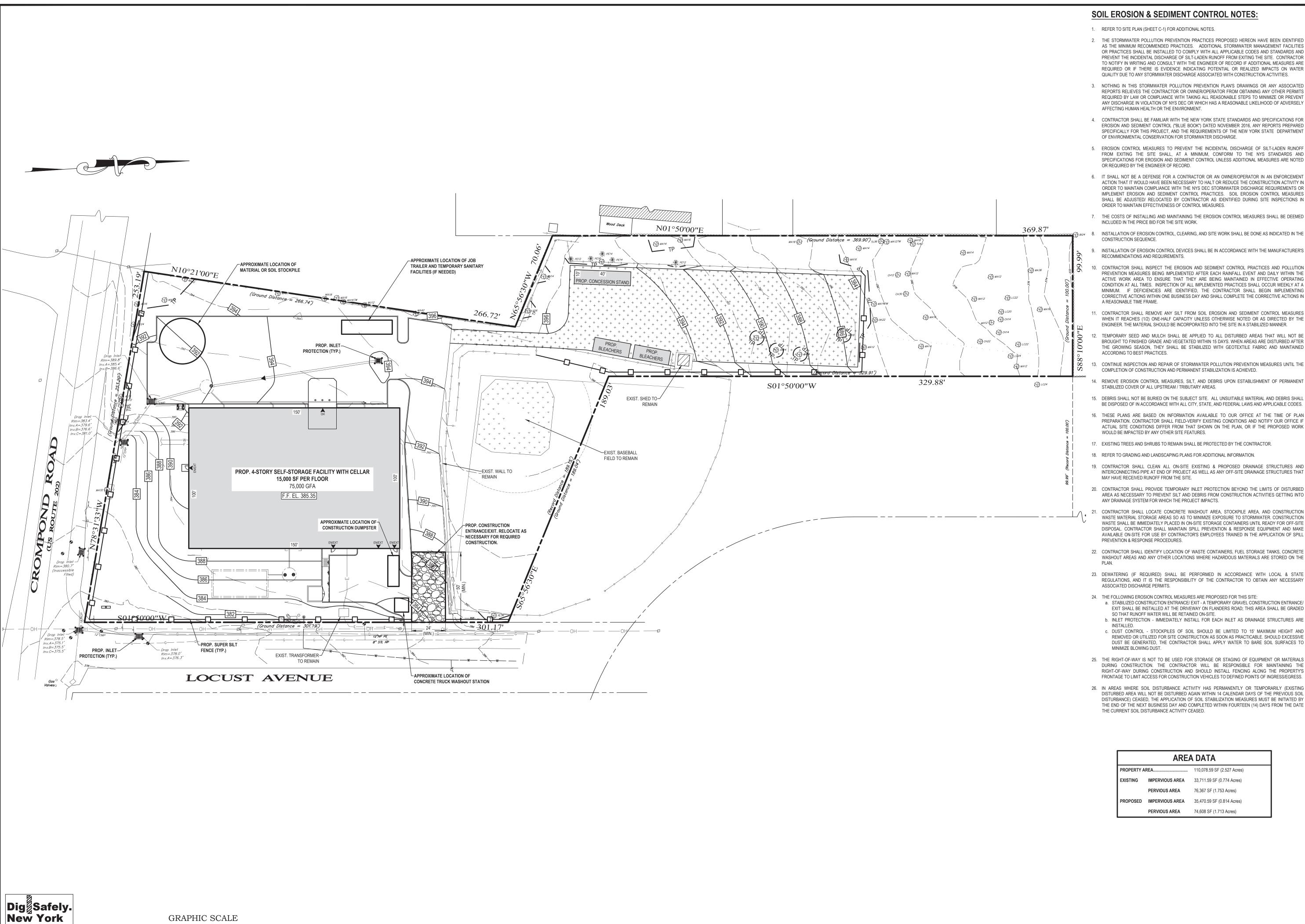
NEW YORK STATE PROFESSIONAL ENGINEER #081558

PAGE No:

Dig Safely. New York GRAPHIC SCALE 800-962-7962 www.digsafelynewyork ☐ Call Before You Dig
☐ Wait The Required Time
☐ Confirm Utility Response
☐ Respect the Marks
☐ Dig With Care (IN FEET)

**CALCULATION SUMMARY** CALC TYPE UNITS AVG MAX MIN AVG/MIN MAX/MIN PARKING LOT | ILLUMINANCE | Fc | 1.73 | 3.80 | 0.40 | 4.33 | 9.50

1 inch = 30 ft.



#### **SOIL EROSION & SEDIMENT CONTROL NOTES:**

- 1. REFER TO SITE PLAN (SHEET C-1) FOR ADDITIONAL NOTES.
- 2. THE STORMWATER POLLUTION PREVENTION PRACTICES PROPOSED HEREON HAVE BEEN IDENTIFIED AS THE MINIMUM RECOMMENDED PRACTICES. ADDITIONAL STORMWATER MANAGEMENT FACILITIE OR PRACTICES SHALL BE INSTALLED TO COMPLY WITH ALL APPLICABLE CODES AND STANDARDS AND PREVENT THE INCIDENTAL DISCHARGE OF SILT-LADEN RUNOFF FROM EXITING THE SITE. CONTRACTOR TO NOTIFY IN WRITING AND CONSULT WITH THE ENGINEER OF RECORD IF ADDITIONAL MEASURES ARE REQUIRED OR IF THERE IS EVIDENCE INDICATING POTENTIAL OR REALIZED IMPACTS ON WATER QUALITY DUE TO ANY STORMWATER DISCHARGE ASSOCIATED WITH CONSTRUCTION ACTIVITIES.
- 3. NOTHING IN THIS STORMWATER POLLUTION PREVENTION PLAN'S DRAWINGS OR ANY ASSOCIATED REPORTS RELIEVES THE CONTRACTOR OR OWNER/OPERATOR FROM OBTAINING ANY OTHER PERMIT REQUIRED BY LAW OR COMPLIANCE WITH TAKING ALL REASONABLE STEPS TO MINIMIZE OR PREVENT ANY DISCHARGE IN VIOLATION OF NYS DEC OR WHICH HAS A REASONABLE LIKELIHOOD OF ADVERSELY AFFECTING HUMAN HEALTH OR THE ENVIRONMENT.
- 4. CONTRACTOR SHALL BE FAMILIAR WITH THE NEW YORK STATE STANDARDS AND SPECIFICATIONS FOR EROSION AND SEDIMENT CONTROL ("BLUE BOOK") DATED NOVEMBER 2016, ANY REPORTS PREPARED SPECIFICALLY FOR THIS PROJECT, AND THE REQUIREMENTS OF THE NEW YORK STATE DEPARTMENT OF ENVIRONMENTAL CONSERVATION FOR STORMWATER DISCHARGE.
- 5. EROSION CONTROL MEASURES TO PREVENT THE INCIDENTAL DISCHARGE OF SILT-LADEN RUNOFF FROM EXITING THE SITE SHALL, AT A MINIMUM, CONFORM TO THE NYS STANDARDS AND SPECIFICATIONS FOR EROSION AND SEDIMENT CONTROL UNLESS ADDITIONAL MEASURES ARE NOTED OR REQUIRED BY THE ENGINEER OF RECORD.
- 6. IT SHALL NOT BE A DEFENSE FOR A CONTRACTOR OR AN OWNER/OPERATOR IN AN ENFORCEMENT ACTION THAT IT WOULD HAVE BEEN NECESSARY TO HALT OR REDUCE THE CONSTRUCTION ACTIVITY I ORDER TO MAINTAIN COMPLIANCE WITH THE NYS DEC STORMWATER DISCHARGE REQUIREMENTS OF
- 7. THE COSTS OF INSTALLING AND MAINTAINING THE EROSION CONTROL MEASURES SHALL BE DEEME
- INSTALLATION OF EROSION CONTROL, CLEARING, AND SITE WORK SHALL BE DONE AS INDICATED IN TH
- INSTALLATION OF EROSION CONTROL DEVICES SHALL BE IN ACCORDANCE WITH THE MANUFACTURER'S
- . CONTRACTOR SHALL INSPECT THE EROSION AND SEDIMENT CONTROL PRACTICES AND POLLUTION PREVENTION MEASURES BEING IMPLEMENTED AFTER EACH RAINFALL EVENT AND DAILY WITHIN TH ACTIVE WORK AREA TO ENSURE THAT THEY ARE BEING MAINTAINED IN EFFECTIVE OPERATING CONDITION AT ALL TIMES. INSPECTION OF ALL IMPLEMENTED PRACTICES SHALL OCCUR WEEKLY AT A MINIMUM. IF DEFICIENCIES ARE IDENTIFIED, THE CONTRACTOR SHALL BEGIN IMPLEMENTING CORRECTIVE ACTIONS WITHIN ONE BUSINESS DAY AND SHALL COMPLETE THE CORRECTIVE ACTIONS IN
- 11. CONTRACTOR SHALL REMOVE ANY SILT FROM SOIL EROSION AND SEDIMENT CONTROL MEASURES WHEN IT REACHES (1/2) ONE-HALF CAPACITY UNLESS OTHERWISE NOTED OR AS DIRECTED BY THE ENGINEER. THE MATERIAL SHOULD BE INCORPORATED INTO THE SITE IN A STABILIZED MANNER.
- . TEMPORARY SEED AND MULCH SHALL BE APPLIED TO ALL DISTURBED AREAS THAT WILL NOT BE BROUGHT TO FINISHED GRADE AND VEGETATED WITHIN 15 DAYS. WHEN AREAS ARE DISTURBED AFTER THE GROWING SEASON, THEY SHALL BE STABILIZED WITH GEOTEXTILE FABRIC AND MAINTAINED ACCORDING TO BEST PRACTICES.
- COMPLETION OF CONSTRUCTION AND PERMANENT STABILIZATION IS ACHIEVED.
- STABILIZED COVER OF ALL UPSTREAM / TRIBUTARY AREAS.
- 15. DEBRIS SHALL NOT BE BURIED ON THE SUBJECT SITE. ALL UNSUITABLE MATERIAL AND DEBRIS SHALI BE DISPOSED OF IN ACCORDANCE WITH ALL CITY, STATE, AND FEDERAL LAWS AND APPLICABLE CODES.
- 16. THESE PLANS ARE BASED ON INFORMATION AVAILABLE TO OUR OFFICE AT THE TIME OF PLAN PREPARATION. CONTRACTOR SHALL FIELD-VERIFY EXISTING CONDITIONS AND NOTIFY OUR OFFICE IF ACTUAL SITE CONDITIONS DIFFER FROM THAT SHOWN ON THE PLAN, OR IF THE PROPOSED WORK WOULD BE IMPACTED BY ANY OTHER SITE FEATURES.
- 17. EXISTING TREES AND SHRUBS TO REMAIN SHALL BE PROTECTED BY THE CONTRACTOR.
- 18. REFER TO GRADING AND LANDSCAPING PLANS FOR ADDITIONAL INFORMATION.
- 19. CONTRACTOR SHALL CLEAN ALL ON-SITE EXISTING & PROPOSED DRAINAGE STRUCTURES AND INTERCONNECTING PIPE AT END OF PROJECT AS WELL AS ANY OFF-SITE DRAINAGE STRUCTURES THAT MAY HAVE RECEIVED RUNOFF FROM THE SITE.
- 20. CONTRACTOR SHALL PROVIDE TEMPORARY INLET PROTECTION BEYOND THE LIMITS OF DISTURBED AREA AS NECESSARY TO PREVENT SILT AND DEBRIS FROM CONSTRUCTION ACTIVITIES GETTING INTO ANY DRAINAGE SYSTEM FOR WHICH THE PROJECT IMPACTS.
- WASTE MATERIAL STORAGE AREAS SO AS TO MINIMIZE EXPOSURE TO STORMWATER. CONSTRUCTION WASTE SHALL BE IMMEDIATELY PLACED IN ON-SITE STORAGE CONTAINERS UNTIL READY FOR OFF-SIT DISPOSAL. CONTRACTOR SHALL MAINTAIN SPILL PREVENTION & RESPONSE EQUIPMENT AND MAKE AVAILABLE ON-SITE FOR USE BY CONTRACTOR'S EMPLOYEES TRAINED IN THE APPLICATION OF SP
- 22. CONTRACTOR SHALL IDENTIFY LOCATION OF WASTE CONTAINERS, FUEL STORAGE TANKS, CONCRETE WASHOUT AREAS AND ANY OTHER LOCATIONS WHERE HAZARDOUS MATERIALS ARE STORED ON THE
- 23. DEWATERING (IF REQUIRED) SHALL BE PERFORMED IN ACCORDANCE WITH LOCAL & STATE REGULATIONS, AND IT IS THE RESPONSIBILITY OF THE CONTRACTOR TO OBTAIN ANY NECESSAR ASSOCIATED DISCHARGE PERMITS.
- 24. THE FOLLOWING EROSION CONTROL MEASURES ARE PROPOSED FOR THIS SITE:
- EXIT SHALL BE INSTALLED AT THE DRIVEWAY ON FLANDERS ROAD; THIS AREA SHALL BE GRADED SO THAT RUNOFF WATER WILL BE RETAINED ON-SITE.
- b. INLET PROTECTION IMMEDIATELY INSTALL FOR EACH INLET AS DRAINAGE STRUCTURES ARE c. DUST CONTROL - STOCKPILES OF SOIL SHOULD BE LIMITED TO 15' MAXIMUM HEIGHT AN
- REMOVED OR UTILIZED FOR SITE CONSTRUCTION AS SOON AS PRACTICABLE. SHOULD EXCESSIVE DUST BE GENERATED, THE CONTRACTOR SHALL APPLY WATER TO BARE SOIL SURFACES TO MINIMIZE BLOWING DUST.
- 25. THE RIGHT-OF-WAY IS NOT TO BE USED FOR STORAGE OR STAGING OF EQUIPMENT OR MATERIALS DURING CONSTRUCTION. THE CONTRACTOR WILL BE RESPONSIBLE FOR MAINTAINING TH RIGHT-OF-WAY DURING CONSTRUCTION AND SHOULD INSTALL FENCING ALONG THE PROPERTY FRONTAGE TO LIMIT ACCESS FOR CONSTRUCTION VEHICLES TO DEFINED POINTS OF INGRESS/EGRESS
- 26. IN AREAS WHERE SOIL DISTURBANCE ACTIVITY HAS PERMANENTLY OR TEMPORARILY (EXISTIN DISTURBED AREA WILL NOT BE DISTURBED AGAIN WITHIN 14 CALENDAR DAYS OF THE PREVIOUS SOIL DISTURBANCE) CEASED, THE APPLICATION OF SOIL STABILIZATION MEASURES MUST BE INITIATED BY THE END OF THE NEXT BUSINESS DAY AND COMPLETED WITHIN FOURTEEN (14) DAYS FROM THE DAT

AREA DATA					
DPERTY AREA		110,078.59 SF (2.527 Acres)			
STING	IMPERVIOUS AREA	33,711.59 SF (0.774 Acres)			
	PERVIOUS AREA	76,367 SF (1.753 Acres)			
OPOSED	IMPERVIOUS AREA	35,470.59 SF (0.814 Acres)			
	PERVIOUS AREA	74,608 SF (1.713 Acres)			





## PROJECT DATA

APPLICANT/OWNER..... 3 LOCUST AVENUE LLC 42 AQUEDUCT ROAD GARRISON, NY 10524 TAX MAP NUMBER.... Sect.34.5, Block 2, Lot 6 SITE AREA..... 110,078.59 SF (2.527 Acres) CURRENT USE..... CON ED TRAINING CENTER SELF-STORAGE FACILITY PROPOSED USE..... EXISTING FOOTPRINT...... 5,786 SF

PROPOSED FOOTPRINT.......... 15,000 SF GROSS FLOOR AREA..... CFLLAR (WITH AREA BREAKDOWN) ENTRY LEVEL.. .. 15,000 SF SECOND LEVEL.. . 15,000 SF THIRD LEVEL.... .. 15,000 SF FOURTH LEVEL.. TOTAL.....

NO. DATE BY DESCRIPTION

**REVISIONS** 



664 BLUE POINT ROAD, UNIT B

**HOLTSVILLE, NEW YORK 11742** (631) 961-0506 www.KeyCivilEngineering.com

PROJECT NAME

# **PROPOSED SELF-STORAGE FACILITY**

3 LOCUST AVENUE CORTLAND MANOR, NY 10567 COUNTY OF WESTCHESTER SECT.: 34.5, BLOCK: 2, LOT: 6

**DRAWING** TITLE

# **SOIL EROSION &** SEDIMENT CONTROL PLAN

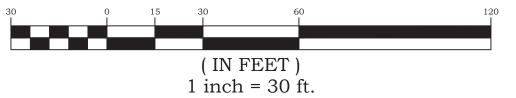
DATE: SCALE: 1" = 30' PROJECT NUMBER: 24001 DRAWING BY: CHECKED BY: APPROVED BY:

SEAL & SIGNATURE

VIOLATION OF SECTION 7209, SUB-DIVISION 2, OF THE NEW YORK STATE EDUCATION LAW. DRAWING No:

ALTERATION OR ADDITION TO THIS

MARC PILOTTA, P.E. PAGE No: NEW YORK STATE PROFESSIONAL ENGINEER #081558



800-962-7962 www.digsafelynewyork ☐ Call Before You Dig

☐ Wait The Required Time
☐ Confirm Utility Response
☐ Respect the Marks

☐ Dig With Care

BMP IMPLE	MENTATION AND MAINTENANCE	BMP IMPLEMENTATION AND MAINTENANCE SEQUENCE				
SEQUENCE DESCRIPTION	BMP ACTIVITIES	MAINTENANCE FREQUENCY				
PRE-CONSTRUCTION	INSTALL INLET PROTECTION ON EXISTING INLETS					
	INSTALL PERIMETER SEDIMENT CONTROL / SILT FENCE					
	INSTALL STABILIZED CONSTRUCTION ACCESS	WEEKLY OR AS REQUIRED				
	INSTALL WORK TRAILER OR MAILBOX FOR CONSTRUCTION PERMIT PAPERWORK STORAGE					
	IDENTIFY THE SOIL STOCKPILE STORAGE AND CONSTRUCTION STAGING AREAS					
EARTHWORK	APPLY DUST CONTROL					
	INSTALL TEMPORARY RUN-OFF AND DRAINAGE CONTROL	DAILY				
	SWEEP THE SOIL ON ROADWAYS	1				
BUILDING CONSTRUCTION	MATERIAL STOCKPILE PERIMETER CONTROL & STABILIZATION	AS REQUIRED				
RUN-OFF AND DRAINAGE	INSTALL NEW DRAINAGE SYSTEM	- WEEKLY OR AS REQUIRED				
CONTROL	INSTALL INLET PROTECTION FOR NEW SYSTEM					
GRADING, DRAINAGE, &	GRADE SITE AREAS					
UTILITY INSTALLATION AND STABILIZATION	STABILIZE EXPOSED AREAS	AS REQUIRED				
	INSTALL EROSION CONTROL MEASURES	]				
FINALIZE GRADING	REMOVE TEMPORARY ESC MEASURES	MONTHLY OR AS REQUIRED				
POST CONSTRUCTION STORMWATER MANAGEMENT AND INTERCONNECTING PIPE	CLEAN ALL DRAINAGE STRUCTURES AND PIPE THAT MAY HAVE RECEIVED RUNOFF	ANNUALLY OR AS REQUIRED				
INSPECTION REQUIRED						
PRE-CONSTRUCTION						
TRAINED CONTRACTOR: DAILY	UPDATE SWPPP AS					
QUALIFIED INSPECTOR: 1/WK	CONTROLS, STABILIZED CONSTRUCTION ACCESS, INLET PROTECTION, AND OTHER BMPS	REQUIRED				
POST FINAL STABILIZATION						

TYPE OF SOIL DISTURBANCE	SOIL RESTORATION	ON REQUIREMENT	COMMENTS/EXAMPLES
NO SOIL DISTURBANCE	RESTORATION NOT PER	RMITTED	PRESERVATION OF NATURAL FEATURES
MINIMAL SOIL DISTURBANCE	RESTORATION NOT REC	QUIRED	CLEARING AND GRUBBING
AREAS WHERE TOPSOIL IS STRIPPED ONLY -	HYDROLOGIC SOIL GROUP A & B	HYDROLOGIC SOIL GROUP C & D	PROTECT AREA FROM ANY ONGOING
NO CHANGE IN GRADE	APPLY 6 INCHES OF TOPSOIL	AERATE* AND APPLY 6 INCHES OF TOPSOIL	CONSTRUCTION ACTIVITIES.
ADEAG OF OUT OR FILL	HYDROLOGIC SOIL GROUP A & B	HYDROLOGIC SOIL GROUP C & D	
AREAS OF CUT OR FILL	AERATE* AND APPLY 6 INCHES OF TOPSOIL	APPLY FULL SOIL RESTORATION**	-
HEAVY TRAFFIC AREAS ON SITE (ESPECIALLY IN A ZONE 5-25 FEET AROUND BUILDINGS BUT NOT WITHIN A 5 FOOT PERIMETER AROUND FOUNDATION WALLS)	APPLY FULL SOIL RESTORATION (DECOMPACTION AND COMPOST ENHANCEMENT)		-
AREAS WHERE RUNOFF REDUCTION AND/OR INFILTRATION PRACTICES ARE APPLIED	RESTORATION NOT REQUIRED, BUT MAY BE APPLIED TO ENHANCE THE REDUCTION SPECIFIED FOR APPROPRIATE PRACTICES.		KEEP CONSTRUCTION EQUIPMENT FROM CROSSING THESE AREAS. TO PROTECT NEWLY INSTALLED BMP FROM ANY ONGOING CONSTRUCTION ACTIVITIES. CONSTRUCT A FENCE AROUND BMP.
REDEVELOPMENT PROJECTS	SOIL RESTORATION IS F REDEVELOPMENT PRO. EXISTING IMPERVIOUS CONVERTED TO PERVIO	IECTS IN AREAS WHERE AREA WILL BE	

I. IMPLEMENTATION OF BMP ACTIVITIES SHALL IN NO WAY RELIEVE THE CONTRACTOR OF OBLIGATIONS REGARDING

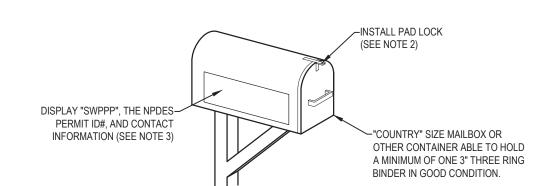
AND BE MAINTAINED UNTIL PERMANENT STABILIZATION IS ACHIEVED.

OTHER CONSTRUCTION ACTIVITIES AND TIME FRAMES.

SOIL RESTORATION IS TO BE APPLIED TO PROPOSED VEGETATED AREAS WHERE ANY HEAVY CONSTRUCTION VEHICLE HAS BEEN OR OVER COMPACTION HAS OCCURRED AND FINAL STABILIZATION IS TO BEGIN. THIS IS GENERALLY APPLIED IN THE CLEANUP, SITE RESTORATION, AND LANDSCAPING PHASE OF CONSTRUCTION FOLLOWED BY THE PERMANENT ESTABLISHMENT OF AN APPROPRIATE GROUND COVER TO MAINTAIN THE SOIL STRUCTURE. SOIL RESTORATION MEASURES SHOULD BE APPLIED OVER AND ADJACENT TO ANY RUNOFF REDUCTION PRACTICES TO ACHIEVE DESIGN PERFORMANCE.

- 2. AT THE END OF THE PROJECT AN INSPECTOR SHOULD BE ABLE TO PUSH A 3/8" METAL BAR 12 INCHES INTO THE SOIL JUST WITH BODY WEIGHT. THIS SHOULD NOT BE PERFORMED WITHIN THE DRIP LINE OF ANY EXISTING TREES OR OVER UTILITY INSTALLATIONS THAT ARE WITHIN 24 INCHES OF THE SURFACE.
- 3. TO MAINTAIN SOIL RESTORATION, KEEP THE SITE FREE OF VEHICULAR AND FOOT TRAFFIC OR OTHER WEIGHT LOADS.

- URING PERIODS OF RELATIVELY LOW TO MODERATE SUBSOIL MOISTURE, THE DISTURBED SUBSOILS ARE RETURNED TO ROUGH GRADE AND THE FOLLOWING SOIL RESTORATION STEPS APPLIED: 1. APPLY 3 INCHES OF COMPOST OVER SUBSOIL. THE COMPOST SHALL BE WELL DECOMPOSED (MATURED AT LEAST 3 MONTHS), WEED-FREE, ORGANIC MATTER. IT SHALL BE AEROBICALLY COMPOSTED, POSSESS NO OBJECTIONABLE ODORS, AND CONTAIN LESS THAN 1%, BY DRY WEIGHT, OF MAN-MADE FOREIGN MATTER. THE PHYSICAL PARAMETERS OF THE COMPOST SHALL MEET THE STANDARDS LISTED IN TABLE 5.2 - COMPOST STANDARDS TABLE OF THE NYS STANDARDS AND SPECIFICATIONSFOR EROSION AND SEDIMENT CONTROL, EXCEPT FOR "PARTICLE SIZE" 100% WILL PASS THE 1/2" SIEVE.
- 1.1. NOTE: ALL BIOSOLIDS COMPOST PRODUCED IN NEW YORK STATE (OR APPROVED FOR IMPORTATION) MUST MEET NYS DEC'S 6 NYCRR PART 360 (SOLID WASTE MANAGEMENT FACILITIES) REQUIREMENTS. THE PART 360 REQUIREMENTS ARE EQUAL TO OR MORE STRINGENT THAN 40 CFR PART 503 WHICH ENSURE SAFE STANDARDS FOR PATHOGEN REDUCTION AND HEAVY METALS
- 2. TILL COMPOST INTO SUBSOIL TO A DEPTH OF AT LEAST 12 INCHES USING A CAT-MOUNTED RIPPER, TRACTOR MOUNTED DISC, OR TILLER, TO MIX AND CIRCULATE AIR AND COMPOST INTO THE SUBSOIL.
- 3. ROCK-PICK UNTIL UPLIFTED STONE/ROCK MATERIALS OF FOUR INCHES AND LARGER SIZE ARE CLEANED OFF THE SITE.
- 4. APPLY TOPSOIL TO A DEPTH OF 6 INCHES.
- 5. VEGETATE AS REQUIRED BY THE SEEDING PLAN. USE APPROPRIATE GROUND COVER WITH DEEP ROOTS TO MAINTAIN THE SOIL
- 6. TOPSOIL MAY BE MANUFACTURED AS A MIXTURE OR A MINERAL COMPONENT AND ORGANIC MATERIAL SUCH AS COMPOST.



- CONSTRUCTION PERMIT PAPERWORK STORAGE NOTES:

  1. CONTRACTOR MUST MAINTAIN THE SWPPP BINDER IN A SECURE LOCATION, SUCH AS A JOB TRAILER, ON-SITE CONSTRUCTION OFFICE, OR MAILBOX WITH LOCK. THE SECURE LOCATION MUST BE ACCESSIBLE DURING
- NORMAL BUSINESS HOURS TO AN INDIVIDUAL PERFORMING COMPLIANCE INSPECTION. PROVIDE A DIGIT OR CHARACTER PAD LOCK (MINIMUM FOUR DIGITS OR CHARACTERS) AND PROVIDE
- COMBINATION TO TRAINED CONTRACTOR AND QUALIFIED INSPECTOR. A KEY SHALL NOT BE REQUIRED. 3. CONTACT INFORMATION SHALL INCLUDE THE NAME AND PHONE NUMBER OF EACH OF THE TRAINED
- CONTRACTOR, QUALIFIED INSPECTOR, AND OWNER / OPERATOR. 4. PAPERWORK SHALL NOT BE TAKEN OFF SITE (SUCH AS STORED IN A WORK VEHICLE).

## CONSTRUCTION PERMIT PAPERWORK INCLUDES: A. SWPPP (STORMWATER POLLUTION PREVENTION PLAN).

- B. NOI (NOTICE OF INTENT) ACKNOWLEDGEMENT LETTER FROM DEC.
- NOI SIGNED BY OWNER AND SWPPP PREPARER. MS4 SWPPP ACCEPTANCE FORM.
- NYS DEC GENERAL PERMIT No. GP-0-15-002.
- F. SITE LOG BOOK INCLUDING CERTIFICATIONS, SITE INSPECTION REPORTS, AND SWPPP UPDATES.

## CONSTRUCTION PERMIT PAPERWORK STORAGE

GEOTEXTILE, FILTER FABRIC, OR SILT FENCE FABRIC PLACED UNDER INLET GRATE IS NOT AN ACCEPTABLE STORMWATER MANAGEMENT PRACTICE

	NYS STANDARD INLET PROTECTION TYPES AND USES						
TYPE	EXAMPLE	USAGE	NOTES				
0	FABRIC PLACED UNDER INLET GRATE	NOT PERMITTED	THIS METHOD OF INLET PROTECTION IS NOT ACCEPTABLE.				
I	EXCAVATED DROP INLET PROTECTION	DURING INITIAL OVERLOT GRADING AFTER THE STORM DRAIN TRUNK IS INSTALLED	MAXIMUM SIDE SLOPES OF 2:1. MINIMUM DEPTH 1 FOOT. MAXIMUM DEPTH 2 FEET. CONTAIN 900 CF PER TRIBUTARY ACRE.				
II	FABRIC DROP INLET PROTECTION	DURING FINAL ELEVATION GRADING PHASES AFTER THE STORM DRAIN SYSTEM IS COMPLETED	MAX SLOPE OF 1% OF SURROUNDING AREA.  1.5' MAX UN-REINFORCED HEIGHT OF FABRIC.  MAINTAIN OVERFLOW TO DROP INTO THE DROP INLET.				
III	STONE & BLOCK DROP INLET PROTECTION	DURING THE INITIAL AND INTERMEDIATE OVERLOT GRADING OF A CONSTRUCTION SITE	MINIMUM STONE BARRIER HEIGHT OF 1'.  MAXIMUM STONE BARRIER HEIGHT OF 2'.  DO NOT USE MORTAR.  LIMIT HEIGHT TO PREVENT PONDING OR BYPASS FLOW.				
IV	PAVED SURFACE INLET PROTECTION	USED AFTER PAVEMENT CONSTRUCTION HAS BEEN DONE WHILE FINAL GRADING AND SOIL STABILIZATION IS OCCURRING	USE WITH UPSTREAM BUFFER STRIPS AND WITH TEMPORARY SURFACE STABILIZATION. PLACE AT INLET PERIMETER OR BEYOND. INTEGRATE TRAFFIC SAFETY. DO NOT CAUSE FLOODING OR BYPASS FLOW.				
V	MANUFACTURE D INSERT INLET PROTECTION	INSTALLED AND ANCHORED IN ACCORDANCE WITH THE MANUFACTURERS RECOMMENDATIONS AND DESIGN DETAILS	FABRIC WILL EQUAL OR EXCEED THE PERFORMANCE STANDARD FOR THE SILT FENCE FABRIC. THE INSERTS WILL BE INSTALLED TO PRESERVE A MINIMUM OF 50% OF THE OPEN UNOBSTRUCTED DESIGN FLOW AREA OF THE STORM DRAIN INLET OPENING.				

- CONTRACTOR MAY USE THE TYPE SUITABLE FOR THE SITUATION AND THEIR MEANS AND METHODS UNLESS NOTED OTHERWISE ON PLAN. CONTRACTOR MUST SUBMIT SPECIFICATION OF ANY TYPE V TO ENGINEER BEFORE USE.
- THE DRAINAGE AREA FOR A STORM DRAIN INLET WITH INLET PROTECTION SHALL NOT EXCEED 1 ACRE IMMEDIATELY INSTALL INLET PROTECTION WHEN A STORM DRAIN INLET IS CONSTRUCTED.
- EROSION CONTROL/TEMPORARY STABILIZATION MEASURES MUST BE IMPLEMENTED ON THE DISTURBED DRAINAGE AREA TRIBUTARY TO THE INLET. TYPE IV INLET PROTECTION PRACTICES INCLUDE COMPOST FILTER SOCKS, GEO-TUBES FILLED WITH BALLAST, AND
- OTHER APPROVED EQUAL MANUFACTURED SURFACE BARRIERS. TYPE V INLET PROTECTION PRACTICES INCLUDE DANDY SACK, FLEXSTORM CATCH-IT, ULTRATECH ULTRA-DRAIN GUARD, AND OTHER APPROVED EQUAL MANUFACTURED INLET INSERT.

# DEFINITION THE CONTROL OF DUST RESULTING FROM LAND-DISTURBING ACTIVITIES.

TO PREVENT SURFACE AND AIR MOVEMENT OF DUST FROM DISTURBED SOIL SURFACES THAT MAY CAUSE OFF-SITE DAMAGE, HEALTH HAZARDS, AND TRAFFIC SAFETY PROBLEMS.

CONDITIONS WHERE PRACTICE APPLIES
ON CONSTRUCTION ROADS, ACCESS POINTS, AND OTHER DISTURBED AREAS SUBJECT TO SURFACE DUST MOVEMENT AND DUST BLOWING WHERE OFF-SITE DAMAGE MAY OCCUR IF DUST IS NOT CONTROLLED.

#### CONSTRUCTION OPERATIONS SHOULD BE SCHEDULED TO MINIMIZE THE AMOUNT OF AREA DISTURBED AT ONE TIME. BUFFER AREAS OF VEGETATION SHOULD BE LEFT WHERE PRACTICAL. TEMPORARY OR PERMANENT STABILIZATION MEASURES SHALL BE INSTALLED. NO SPECIFIC DESIGN CRITERIA IS GIVEN; SEE CONSTRUCTION SPECIFICATIONS BELOW FOR COMMON

WATER QUALITY SHOULD BE CONSIDERED WHEN MATERIALS ARE SELECTED FOR DUST CONTROL. WHERE THER IS A POTENTIAL FOR THE MATERIAL TO WASH OFF TO A STREAM. INGREDIENT INFORMATION MUST BE PROVIDED TO THE NYSDEC. NO POLYMER APPLICATION SHALL TAKE PLACE WITHOUT WRITTEN APPROVAL FROM THE NYSDEC.

**RESIN IN WATER** 

<u>VEGETATIVE COVER</u> - TEMPORARY SEEDING SHALL BE AS FOLLOWS: A) RYE GRASS (ANNUAL OR PERENNIAL) AT 30 LBS. PER ACRE (0.7LBS/100OSF)

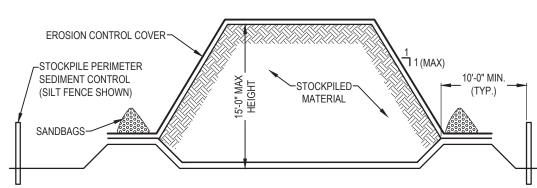
B) CERTIFIED "AROOSTOOK" WINTER BYE (CEREAL BYE) AT 100 LBS, PER ACRE (2.5 LBS/SE). USE WINTER RYE IF SEEDING IN OCTOBER/NOVEMBER. NULCH (INCLUDING GRAVEL MULCH) - MULCH OFFERS A FAST EFFECTIVE MEANS OF CONTROLLING DUST.

<u>SPRAY ADHESIVES</u> - EXAMPLES OF SPRAY ADHESIVES FOR USE ON MINERAL SOILS ARE SHOWN IN THE						
FOLLOWING TABLE:						
MATERIAL	WATER DILUTION	NOZZLE TYPE	APPLY GALLONS/ACRE			
ACRYLIC POLYMER	8:1	COURSE SPRAY	500			
LATEY EMILI SION	12 5.1	FINE SDDAV	235			

- B DRIVING AREAS: SPRINKLING - THE SITE MAY BE SPRAYED UNTIL THE SURFACE IS WET. THIS IS ESPECIALLY EFFECTIVE ON HAUL ROADS AND ACCESS ROUTES TO PROVIDE SHORT TERM LIMITED DUST CONTROL. POLYMER ADDITIVES - POLYMERS ARE MIXED WITH WATER AND APPLIED TO THE DRIVING SURFACE IN ACCORDANCE WITH THE MANUFACTURER'S RECOMMENDATION.
- BARRIERS WOVEN GEO-TEXTILES CAN BE PLACED ON THE DRIVING SURFACE. STONE CAN ALSO BE USED FOR CONSTRUCTION ROADS
- WINDBREAK A SILT FENCE OR SIMILAR BARRIER CAN CONTROL AIR CURRENTS AT INTERVALS EQUAL TO TEN TIMES THE BARRIER HEIGHT. PRESERVE EXISTING WIND BARRIER VEGETATION AS MUCH AS PRACTICAL.

MAINTAIN DUST CONTROL MEASURES THROUGH DRY WEATHER PERIODS UNTIL ALL DISTURBED AREAS ARE STABILIZED.

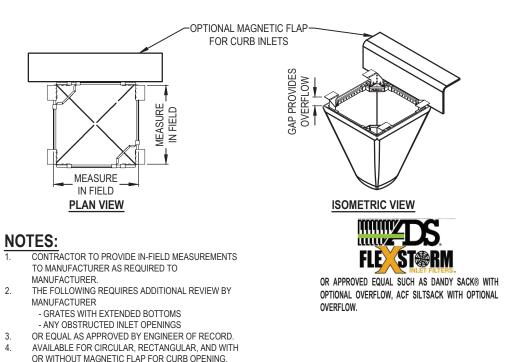
# **DUST CONTROL**



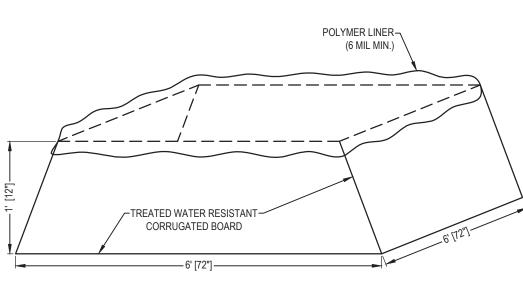
. STOCKPILE MANAGEMENT INCLUDES MEASURES TO MINIMIZE EROSION AND SEDIMENT TRANSPORT FROM SOILS OR OTHER ERODIBLE MATERIALS STORED AT THE CONSTRUCTION SITE. SPECIAL ATTENTION SHOULD BE GIVEN TO STOCKPILES IN CLOSE PROXIMITY TO NATURAL OR MANMADE STORM SYSTEMS. PROTECTION OF STOCKPILES IS A YEAR-ROUND REQUIREMENT

- 2. THIS DETAIL DOES NOT APPLY TO CONTAMINATED MATERIALS WHICH REQUIRE ADDITIONAL MEASURES. 3. LOCATE STOCKPILES AS FAR AWAY FROM BODIES OF WATER, INFILTRATION AREAS, INLETS, AND OTHER DRAINAGE
- SYSTEM COMPONENTS AS POSSIBLE SO AS NOT TO OBSTRUCT NATURAL DRAINAGE OR CAUSE OFF-SITE ENVIRONMENTAL
- 4. WEEDS SHOULD NOT BE ALLOWED TO GROW ON STOCKPILES. 5. WHEN THE STOCKPILE IS NO LONGER NEEDED, PROPERLY DISPOSE OF EXCESS MATERIALS AND RE-VEGETATE OR OTHERWISE STABILIZE THE GROUND SURFACE WHERE THE STOCKPILE WAS LOCATED.
- 6. FOR STOCKPILES MAINTAINED FOR MORE THAN ONE DAY, A SEDIMENT CONTROL SYSTEM, CONSISTING OF SILT FENCING OR COIR LOG, SHALL BE INSTALLED AND MAINTAINED ON DOWNHILL SIDES TO CONTAIN MATERIAL. 6.1. FOR TEMPORARY STOCKPILES ON THE INTERIOR PORTION OF A CONSTRUCTION SITE, WHERE OTHER
- DOWN-GRADIENT CONTROLS, INCLUDING PERIMETER CONTROL, ARE IN PLACE, STOCKPILE PERIMETER CONTROLS 6.2. PROTECT ALL STOCKPILES FROM STORMWATER RUN-ON.
- 6.3. FOR STOCKPILES IN ACTIVE USE, PROVIDE A STABILIZED DESIGNATED ACCESS POINT ON THE UPGRADIENT SIDE OF
- 6.4. SEDIMENTS SHALL BE REMOVED WHEN SEDIMENT ACCUMULATION REACHES ONE-THIRD (1/3) OF THE BARRIER
- 6.5. INSPECT STOCKPILE SEDIMENT CONTROL SYSTEM IMMEDIATELY AFTER MODIFYING STOCKPILE. 6.6. REPAIR AND/OR REPLACE PERIMETER CONTROLS AND COVERS AS NEEDED, OR AS DIRECTED BY THE ENGINEER, TO
- 7. FOR STOCKPILES INACTIVE FOR MORE THAN 14 DAYS, STABILIZE THE STOCKPILE TO PREVENT SEDIMENT TRANSPORT USING AN EROSION CONTROL SYSTEM, CONSISTING OF TEMPORARY SEEDING AND MULCHING, PLASTIC / GEOTEXTILE COVERING, SOIL BINDERS, OR EROSION CONTROL BLANKETS. USE OF MULCH OR SOIL BINDERS ONLY IS ACCEPTABLE IF
- THE STOCKPILE WILL BE IN PLACE FOR NO MORE THAN 60 DAYS. 8. IMPLEMENT DUST CONTROL PRACTICES AS APPROPRIATE ON ALL STOCKPILED MATERIAL

# MATERIAL STOCKPILE

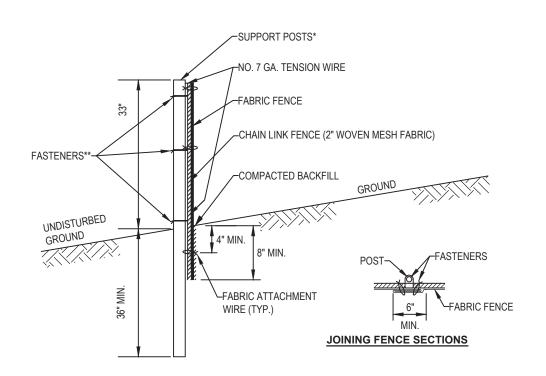


# TYPE V EXAMPLE - SACK INLET PROTECTION



- . THE CONCRETE WASHOUT(S) SHALL BE INSTALLED PRIOR TO THE DELIVERY OR PLACEMENT OF CONCRETE.
- 2. WHEN DEEMED NECESSARY BY THE ENGINEER THE CONTRACTOR SHALL PLACE SIGNS THROUGHOUT THE SITE TO INDICATE THE LOCATION OF THE CONCRETE WASHOUT(S).
- 3. THE CONCRETE WASHOUT AREA SHALL BE REPLACED AS NECESSARY AND/OR AOBE TO MAINTAIN CAPACITY FOR LIQUID
- 4. CONCRETE WASHOUT RESIDUE SHALL BE REMOVED FROM THE SITE AND DISPOSED OF AT AN APPROVED FACILITY.
- 5. UNDER NO CIRCUMSTANCES ARE DRAINAGE STRUCTURES, OPEN DITCHES, STREETS, OR STREAMS TO BE USED FOR CONCRETE WASHOUT LOCATIONS.
- 6. LOCATE CONCRETE WASHOUT AT LEAST 50' FROM ALL DRAINAGE FACILITIES, OPEN DITCHES, AND OTHER WATER BODIES.
- 7. THE CONCRETE WASHOUT SHALL BE USED FOR THE WASHING OF PORTLAND CEMENT CONCRETE RELATED ITEMS (TRANSIT-MIX TRUCKS, TOOLS, MIXERS, ETC.) ONLY.

# CONCRETE TRUCK/MIXER WASHOUT AND GROUT WASTE



\* POSTS SPACED @ 10' MAX. USE 2 1/2" DIA. GALVANIZED OR ALUMINUM POSTS.

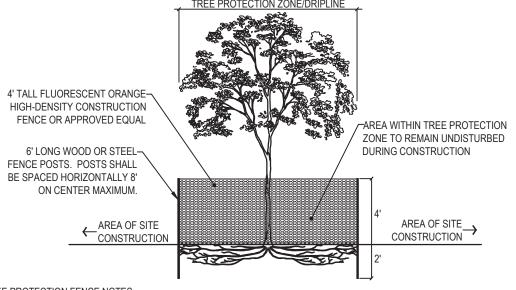
\*\* CHAIN LINK TO POST FASTENERS SPACED @ 14" MAX. USE NO. 6 GA. ALUMINUM WIRE OR NO. 9 GALVANIZED STEEL PRE-FORMED CLIPS. CHAIN LINK TO TENSION WIRE FASTENERS SPACED @ 60" MAX. USE NO. 10 GA. GALVANIZED STEEL WIRE. FABRIC TO CHAIN FASTENERS SPACED @ 24" MAX. C

- NO. 7 GA. TENSION WIRE INSTALLED HORIZONTALLY AT TOP AND BOTTOM OF CHAIN-LINK FENCE. 2. FENCE MUST BE PLACED AT EXISTING LEVEL GRADE. BOTH ENDS OF THE BARRIER MUST BE EXTENDED AT LEAST 8
- FEET UPSLOPE AT 45 DEGREES TO THE MAIN BARRIER ALIGNMENT. 3. FABRIC ATTACHMENT WIRES SHALL ONLY BE PLACED ABOVE 17" ABOVE GRADE AND BELOW 4" BELOW GRADE.

#### **SUPER SILT FENCE (33" HIGH)**

# NOTES FOR ALL TYPES OF SILT FENCE

- PLACE SILT FENCE AT LOCATIONS AS SHOWN ON PLANS AS WELL AS DETAILS.
- . SILT FENCE SHALL BE INSTALLED SO WATER CANNOT BYPASS THE FENCE AROUND THE ENDS. . SILT FENCE SHALL REMAIN IN PLACE FOR THE DURATION OF THE PROJECT UNLESS OTHERWISE DIRECTED BY
- THE GOVERNING AGENCY. 4. DO NOT PLACE MATERIAL AGAINST SILT FENCE.
- 5. INSPECT SILT FENCE IMMEDIATELY AFTER PLACING ANY MATERIAL NEARBY. 6. REPAIR OR REPLACEMENT SHALL BE MADE PROMPTLY.

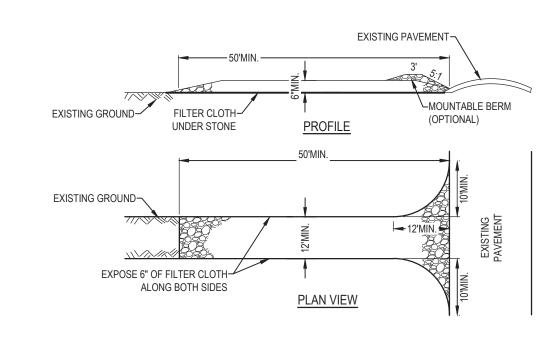


TREE ROOTS.

TREE PROTECTION FENCE NOTES:

1. TREE PROTECTION FENCE SHALL BE INSTALLED TO FOLLOW TREE CANOPY DRIP LINE OR PROPOSED LIMITS OF 2. CONSTRUCTION VEHICLES TO STAY AS FAR AS POSSIBLE FROM TREE PROTECTION FENCE TO PREVENT COMPACTION OF

## TREE PROTECTION FENCE



- STONE SIZE USE 1-4 INCH STONE.
- 2. LENGTH NOT LESS THAN 50 FEET (EXCEPT ON A SINGLE RESIDENCE LOT WHERE A 30 FOOT MINIMUM LENGTH WOULD APPLY). THICKNESS - NOT LESS THAN SIX (6) INCHES
- 4. WIDTH TWELVE (12) FOOT MINIMUM, BUT NOT LESS THAN THE FULL WIDTH AT POINTS WHERE INGRESS OR EGRESS OCCURS. TWENTY-FOUR (24) FOOT IF SINGLE ENTRANCE TO SITE.
- 5. GEOTEXTILE WILL BE PLACED OVER THE ENTIRE AREA PRIOR TO PLACING OF STONE.
- 6. SURFACE WATER ALL SURFACE WATER FLOWING OR DIVERTED TOWARD CONSTRUCTION ACCESS SHALL BE PIPED BENEATH THE ENTRANCE. IF PIPING IS IMPRACTICAL, A MOUNTABLE BERM WITH 5:1 SLOPES WILL BE PERMITTED. THIS AREA SHALL BE GRADED SO THAT RUNOFF WATER WILL BE RETAINED ON-SITE. 7. MAINTENANCE - THE ENTRANCE SHALL BE MAINTAINED IN A CONDITION WHICH WILL PREVENT TRACKING OR
- FLOWING OF SEDIMENT ONTO PUBLIC RIGHTS-OF-WAY, ALL SEDIMENT SPILLED, DROPPED, WASHED OR TRACKED ONTO PUBLIC RIGHTS-OF-WAY MUST BE REMOVED IMMEDIATELY. 8. WHEN WASHING IS REQUIRED, IT SHALL BE DONE ON AN AREA STABILIZED WITH STONE AND WHICH DRAINS INTO AN
- APPROVED SEDIMENT TRAPPING DEVICE.
- 9. PERIODIC INSPECTION AND NEEDED MAINTENANCE SHALL BE PROVIDED AFTER EACH RAIN. 10. CONTRACTOR TO ENSURE THAT THE TRACKING PREVENTION REMAINS EFFECTIVE DURING ALL CONSTRUCTION
- 11. ALL SEDIMENT SHALL BE PREVENTED FROM ENTERING STORM DRAINS, DITCHES, OR WATERCOURSES. 12. CONTRACTOR TO RELOCATE TRACKING PADS AS NECESSARY. 13. EXPOSE 6" END OF FILTER CLOTH ON BOTH OF THE LONGER SIDES FOR THE ENTIRE LENGTH.

#### STABILIZED CONSTRUCTION ACCESS



PROJECT DATA 3 LOCUST AVENUE LLC APPLICANT/OWNER....

42 AQUEDUCT ROAD GARRISON, NY 10524 TAX MAP NUMBER.... Sect.34.5, Block 2, Lot 6 SITE AREA....

110,078.59 SF (2.527 Acres ..... CON ED TRAINING CENTER CURRENT USE.... EXISTING FOOTPRINT...... 5,786 SF

PROPOSED USE...... SELF-STORAGE FACILITY PROPOSED FOOTPRINT....... 15,000 SF GROSS FLOOR AREA CFLLAR (WITH AREA BREAKDOWN) ENTRY LEVEL. . 15.000 SF SECOND LEVEL.. . 15,000 SF

THIRD LEVEL...

FOURTH LEVEL. TOTAL....

. 15,000 SF

REVISIONS

NO. DATE BY DESCRIPTION



664 BLUE POINT ROAD, UNIT B **HOLTSVILLE, NEW YORK 11742** (631) 961-0506

**CIVIL ENGINEERING** 

www.KeyCivilEngineering.com

PROJECT NAME

## **PROPOSED SELF-STORAGE FACILITY**

3 LOCUST AVENUE CORTLAND MANOR, NY 10567 COUNTY OF WESTCHESTER SECT.: 34.5, BLOCK: 2, LOT: 6

#### DRAWING TITLE

# SOIL EROSION & SEDIMENT **CONTROL DETAILS**

DATE: SCALE: N.T.S. PROJECT NUMBER: 24001 DRAWING BY: CHECKED BY: APPROVED BY:



Know what's below.

Call before you dig.

1-800-272-4480

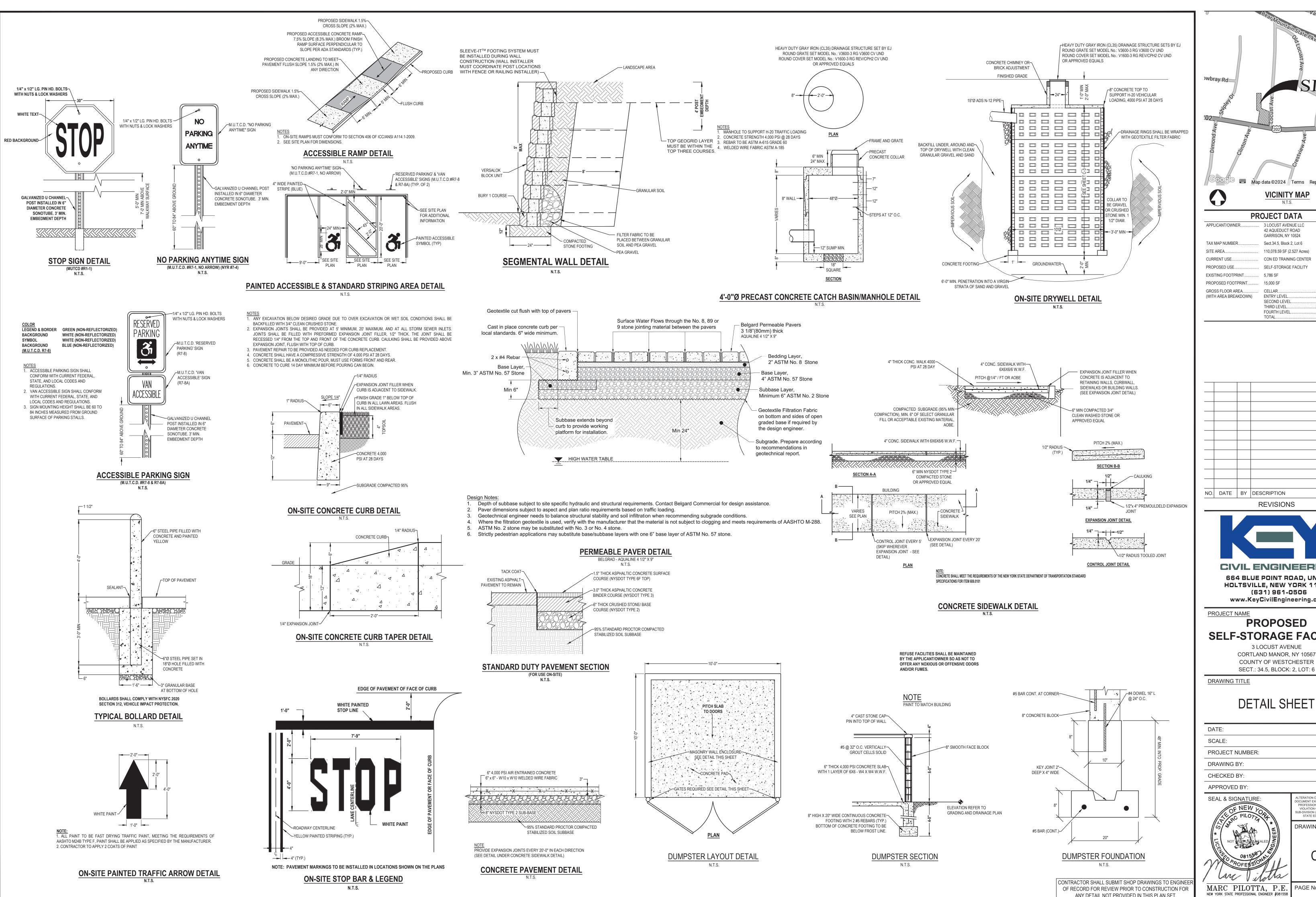
VIOLATION OF SECTION 7209, SUB-DIVISION 2, OF THE NEW YORK STATE EDUCATION LAW. DRAWING No:

LTERATION OR ADDITION TO THIS

MARC PILOTTA, P.E. PAGE No:

NEW YORK STATE PROFESSIONAL ENGINEER #081558

<sup>\*</sup> AERATION INCLUDES THE USE OF MACHINES SUCH AS TRACTOR-DRAWN IMPLEMENTS WITH COULTERS MAKING A NARROW SLIT IN THE SOIL, A \*\* PER "DEEP RIPPING AND DE-COMPACTION, DEC 2008".



Map data ©2024 Terms Report a map error

PROJECT DATA 3 LOCUST AVENUE LLC

42 AQUEDUCT ROAD GARRISON, NY 10524 Sect.34.5, Block 2, Lot 6 110,078.59 SF (2.527 Acres

CON ED TRAINING CENTER SELF-STORAGE FACILITY EXISTING FOOTPRINT...... 5,786 SF

PROPOSED FOOTPRINT....... 15,000 SF GROSS FLOOR AREA CFLLAR (WITH AREA BREAKDOWN) ENTRY LEVEL.

. 15,000 SF SECOND LEVEL.. . 15,000 SF THIRD LEVEL.... . 15,000 SF 15,000 SF 75,000 SF FOURTH LEVEL. TOTAL....

NO. DATE BY DESCRIPTION

**REVISIONS** 



**CIVIL ENGINEERING** 664 BLUE POINT ROAD, UNIT B


**HOLTSVILLE, NEW YORK 11742** (631) 961-0506 www.KeyCivilEngineering.com

**PROPOSED SELF-STORAGE FACILITY** 

3 LOCUST AVENUE CORTLAND MANOR, NY 10567 COUNTY OF WESTCHESTER

**DETAIL SHEET** 

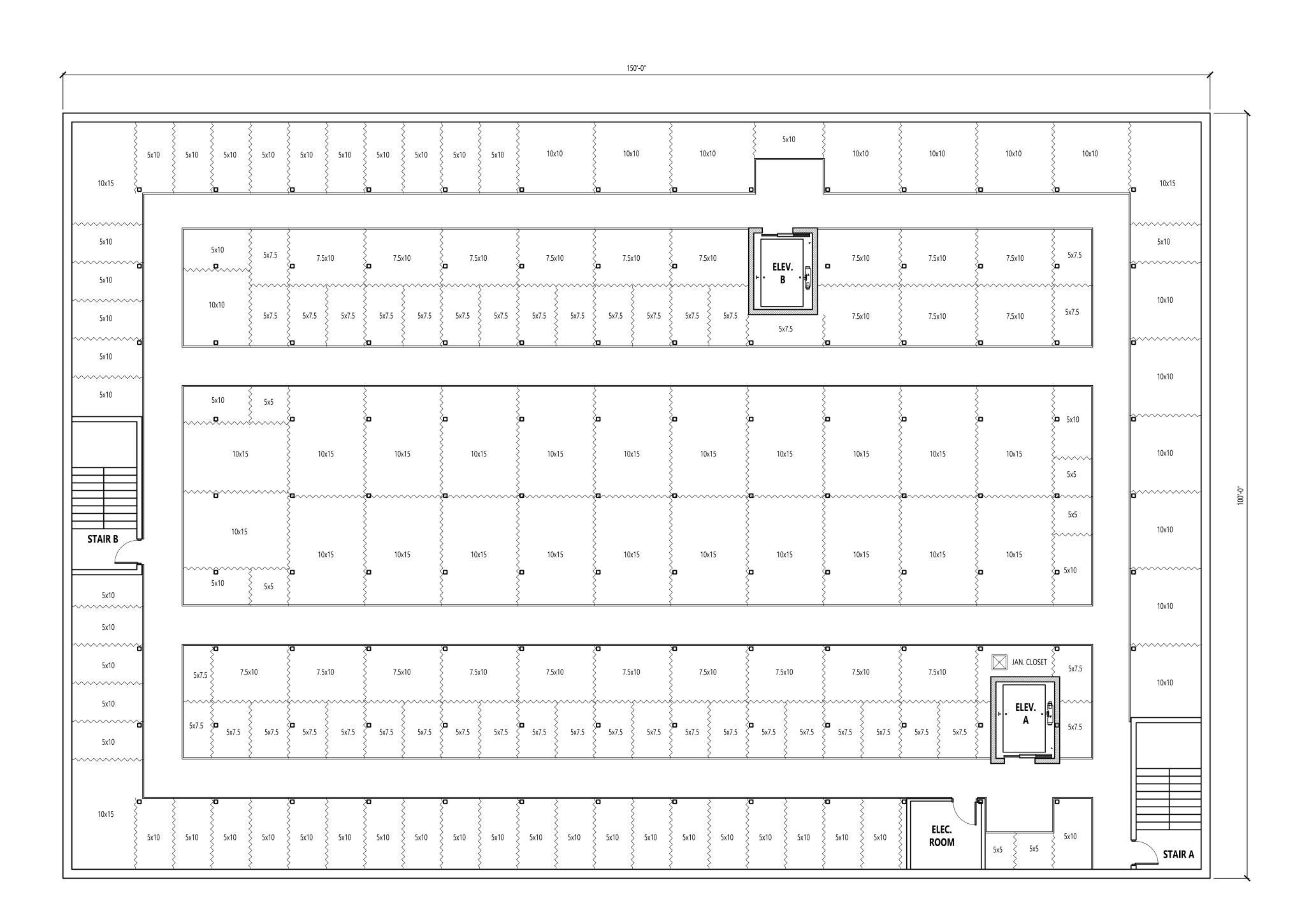
DATE:	03/22/2024
SCALE:	N.T.S.
PROJECT NUMBER:	24001
DRAWING BY:	JR
CHECKED BY:	JF
ADDDOVED BV:	MD



VIOLATION OF SECTION 7209, SUB-DIVISION 2, OF THE NEW YORK STATE EDUCATION LAW. DRAWING No:

MARC PILOTTA, P.E. PAGE No: NEW YORK STATE PROFESSIONAL ENGINEER #081558

ANY DETAIL NOT PROVIDED IN THIS PLAN SET.





(631) 862-8095 JMN-Architecture.com

THIS DRAWING, PREPARED FOR THE SPECIFIC PROJECT INDICATED, IS AN INSTRUMENT OF SERVICE, AND THE PROPERTY OF THE ARCHITECT.
INFRINGEMENT OR ANY USE OF THIS PROJECT IS PROHIBITED. ANY ALTERATION, OR REPRODUCTION OF THIS DOCUMENT IS ALSO PROHIBITED WITHOUT THE WRITTEN CONSENT OF THE ARCHITECT.

ISSUE DATE	COMMENT
02/02/24 03/27/24	TOWN BOARD SUBMISSION PLANNING BOARD

LILINI.

**KPB PROPERTIES LLC** 

)JECT:

CORTLANDT SELF STORAGE
3 LOCUST AVENUE
CORTLANDT, NY

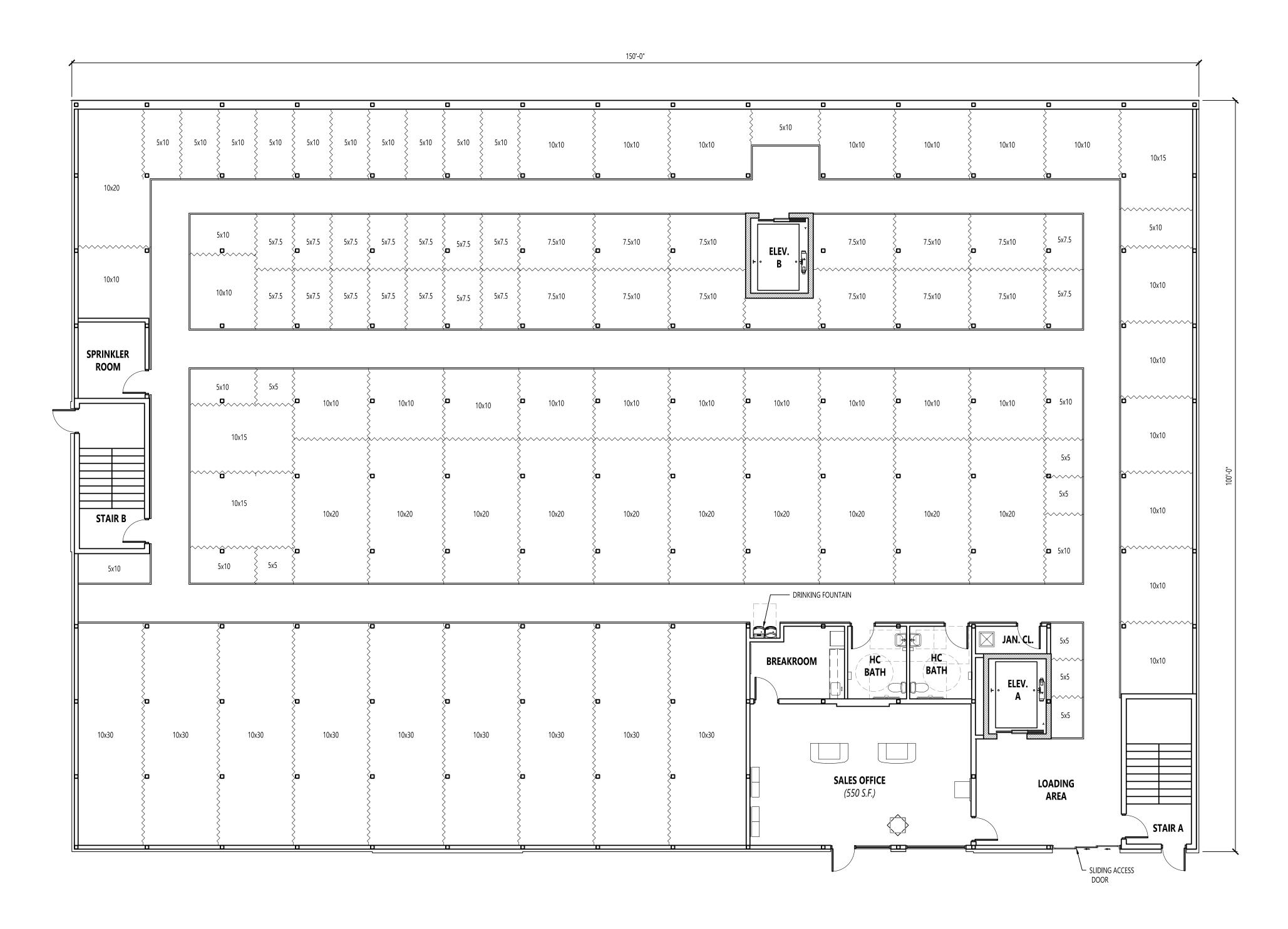
SEAL & SIGNATURE



DATE:	05/8	8/2
PROJECT No.	230	)32
DRAWING BY:		D.F
CHK BY:	,	J.N
SHEET NUMBER:		

TITLE DRAWING:

CELLAR CONSTRUCTION PLAN





(631) 862-8095 JMN-Architecture.com

THIS DRAWING, PREPARED FOR THE SPECIFIC PROJECT INDICATED, IS AN INSTRUMENT OF SERVICE, AND THE PROPERTY OF THE ARCHITECT. INFRINGEMENT OR ANY USE OF THIS PROJECT IS PROHIBITED. ANY ALTERATION, OR REPRODUCTION OF THIS DOCUMENT IS ALSO PROHIBITED WITHOUT THE WRITTEN CONSENT OF THE ARCHITECT.

ISSUE DATE	COMMENT
02/02/24 03/27/24	TOWN BOARD SUBMISSION PLANNING BOARD

CLIENT:

**KPB PROPERTIES LLC** 

JECT:

CORTLANDT SELF STORAGE
3 LOCUST AVENUE
CORTLANDT, NY

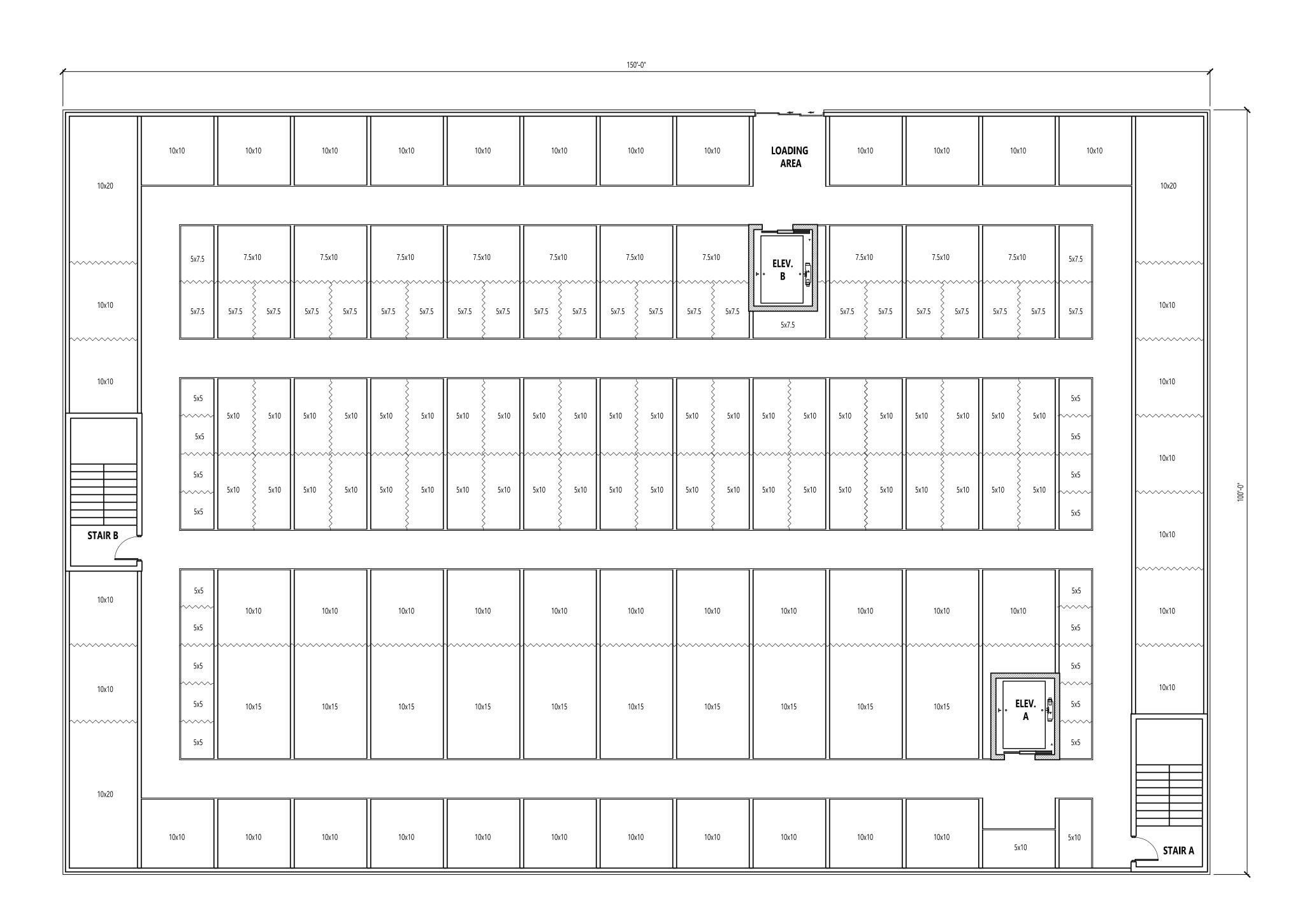
SEAL & SIGNATURE



DATE:	05/8/23
PROJECT No.	230320
DRAWING BY:	D.R
CHK BY:	J.N.
SHEET NUMBER:	

TITLE DRAWING:

FIRST FLOOR CONSTRUCTION PLAN





(631) 862-8095 JMN-Architecture.com

THIS DRAWING, PREPARED FOR THE SPECIFIC
PROJECT INDICATED, IS AN INSTRUMENT OF SERVICE,
AND THE PROPERTY OF THE ARCHITECT.
INFRINGEMENT OR ANY USE OF THIS PROJECT IS
PROHIBITED. ANY ALTERATION, OR REPRODUCTION
OF THIS DOCUMENT IS ALSO PROHIBITED WITHOUT
THE WRITTEN CONSENT OF THE ARCHITECT.

ISSUE DATE	COMMENT
02/02/24 03/27/24	TOWN BOARD SUBMISSION PLANNING BOARD

OLILINI.

**KPB PROPERTIES LLC** 

) IECT:

CORTLANDT SELF STORAGE
3 LOCUST AVENUE
CORTLANDT, NY

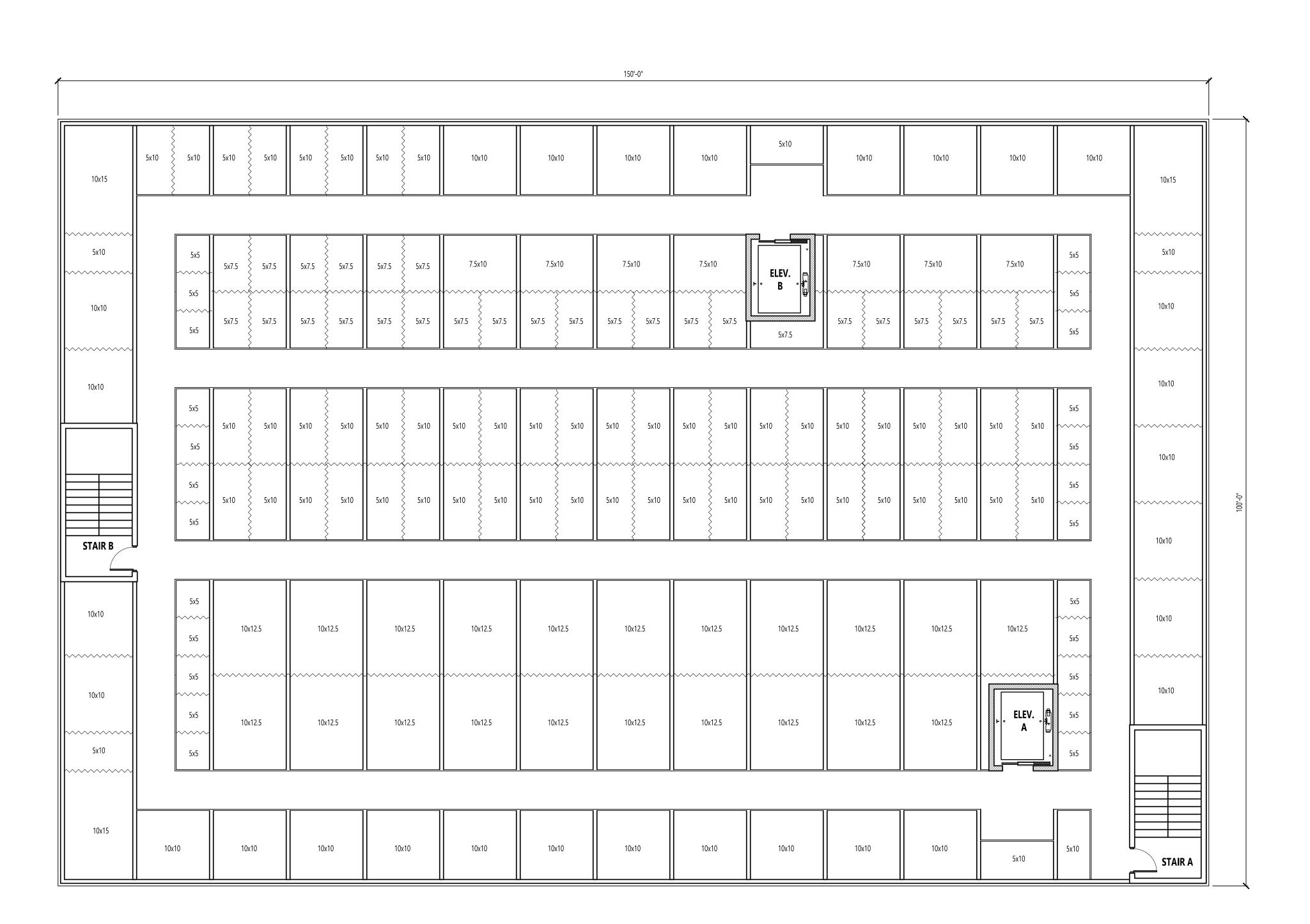
SEAL & SIGNATURE



DATE:	C	5/8/23
PROJECT No.	2	230320
DRAWING BY:		D.R.
CHK BY:		J.N.
SHEET NUMBER:		

TITLE DRAWING:

SECOND FLOOR CONSTRUCTION PLAN





JMN-Architecture.com

THIS DRAWING, PREPARED FOR THE SPECIFIC
PROJECT INDICATED, IS AN INSTRUMENT OF SERVICE,
AND THE PROPERTY OF THE ARCHITECT.
INFRINGEMENT OR ANY USE OF THIS PROJECT IS
PROHIBITED. ANY ALTERATION, OR REPRODUCTION
OF THIS DOCUMENT IS ALSO PROHIBITED WITHOUT
THE WRITTEN CONSENT OF THE ARCHITECT.

ISSUE DATE	COMMENT
02/02/24 03/27/24	TOWN BOARD SUBMISSION PLANNING BOARD

OLILINI.

**KPB PROPERTIES LLC** 

) IECT:

CORTLANDT SELF STORAGE
3 LOCUST AVENUE
CORTLANDT, NY

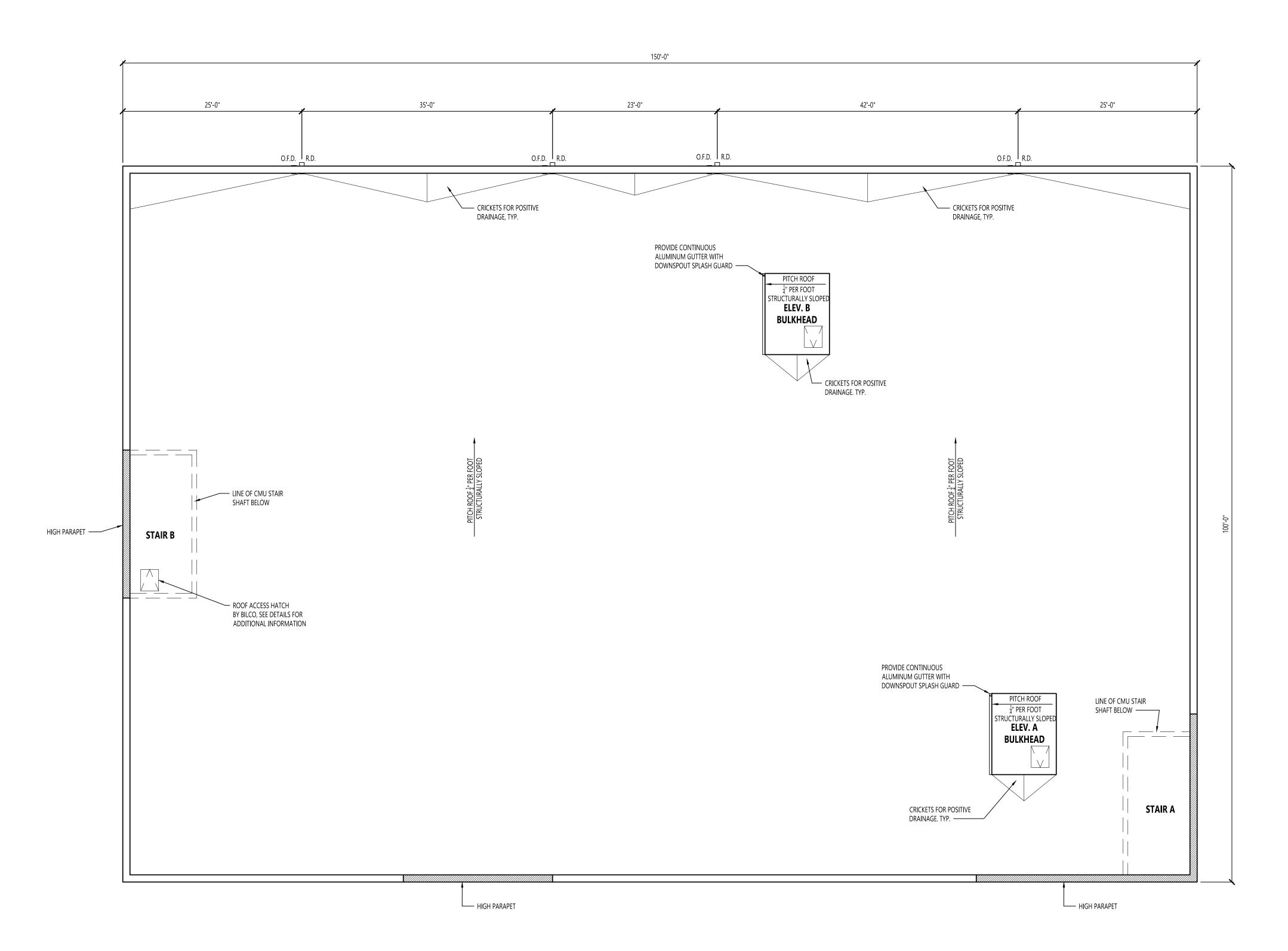
SEAL & SIGNATURE



DATE:	05	/8/23
PROJECT No.	23	30320
DRAWING BY:		D.R.
CHK BY:		J.N.
SHEET NUMBER:		

TITLE DRAWING:

THIRD & FOURTH
FLOOR CONSTRUCT.
PLAN





THIS DRAWING, PREPARED FOR THE SPECIFIC
PROJECT INDICATED, IS AN INSTRUMENT OF SERVICE,
AND THE PROPERTY OF THE ARCHITECT.
INFRINGEMENT OR ANY USE OF THIS PROJECT IS
PROHIBITED. ANY ALTERATION, OR REPRODUCTION
OF THIS DOCUMENT IS ALSO PROHIBITED WITHOUT
THE WRITTEN CONSENT OF THE ARCHITECT.

ISSUE DATE	COMMENT
02/02/24 03/27/24	TOWN BOARD SUBMISSION PLANNING BOARD

OLILINI.

**KPB PROPERTIES LLC** 

)JECT:

CORTLANDT SELF STORAGE
3 LOCUST AVENUE
CORTLANDT, NY

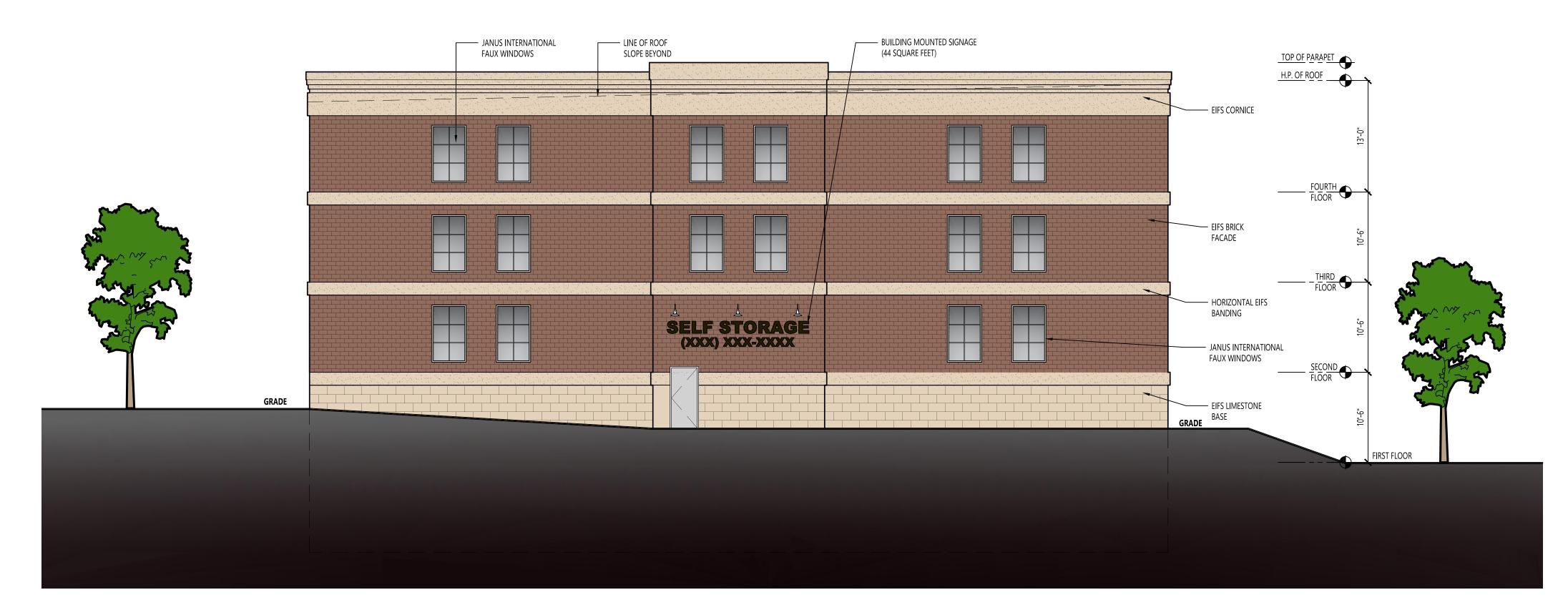
SEAL & SIGNATURE



DATE:	05/8/23
PROJECT No.	23032C
DRAWING BY:	D.R.
CHK BY:	J.N.

SHEET NUMBER: TITLE DRAWING:

> ROOF CONSTRUCTION PLAN



PROPOSED SOUTH EXTERIOR ELEVATION (ROUTE 202)

JANUS INTERNATIONAL FAUX WINDOWS — BUILDING MOUNTED SIGNAGE (44 SQUARE FEET) H.P. OF ROOF H.P. OF ROOF — EIFS CORNICE — JANUS INTERNATIONAL FAUX WINDOWS FOURTH FLOOR FOURTH FLOOR — EIFS BRICK Facade — HORIZONTAL EIFS BANDING SELF STORAGE (XXX) XXX-XXXX — METAL CANOPY — EIFS LIMESTONE BASE SECOND FLOOR GRADE FIRST FLOOR FIRST FLOOR

PROPOSED EAST EXTERIOR ELEVATION (LOCUST AVENUE)

SCALE: 1/8" = 1'-0"

Architecture Planning Design

Architecture Planning Design 406 North Country Road Saint James, NY 11780 (631) 862-8095 JMN-Architecture.com

THIS DRAWING, PREPARED FOR THE SPECIFIC
PROJECT INDICATED, IS AN INSTRUMENT OF SERVICE,
AND THE PROPERTY OF THE ARCHITECT.
INFRINGEMENT OR ANY USE OF THIS PROJECT IS
PROHIBITED. ANY ALTERATION, OR REPRODUCTION
OF THIS DOCUMENT IS ALSO PROHIBITED WITHOUT
THE WRITTEN CONSENT OF THE ARCHITECT.

ISSUE DATE	COMMENT
02/02/24	TOWN BOARD SUBMISSION
03/27/24	PLANNING BOARD

LIENT:

KPB PROPERTIES LLC

CORTLANDT SELF STORAGE
3 LOCUST AVENUE
CORTLANDT, NY

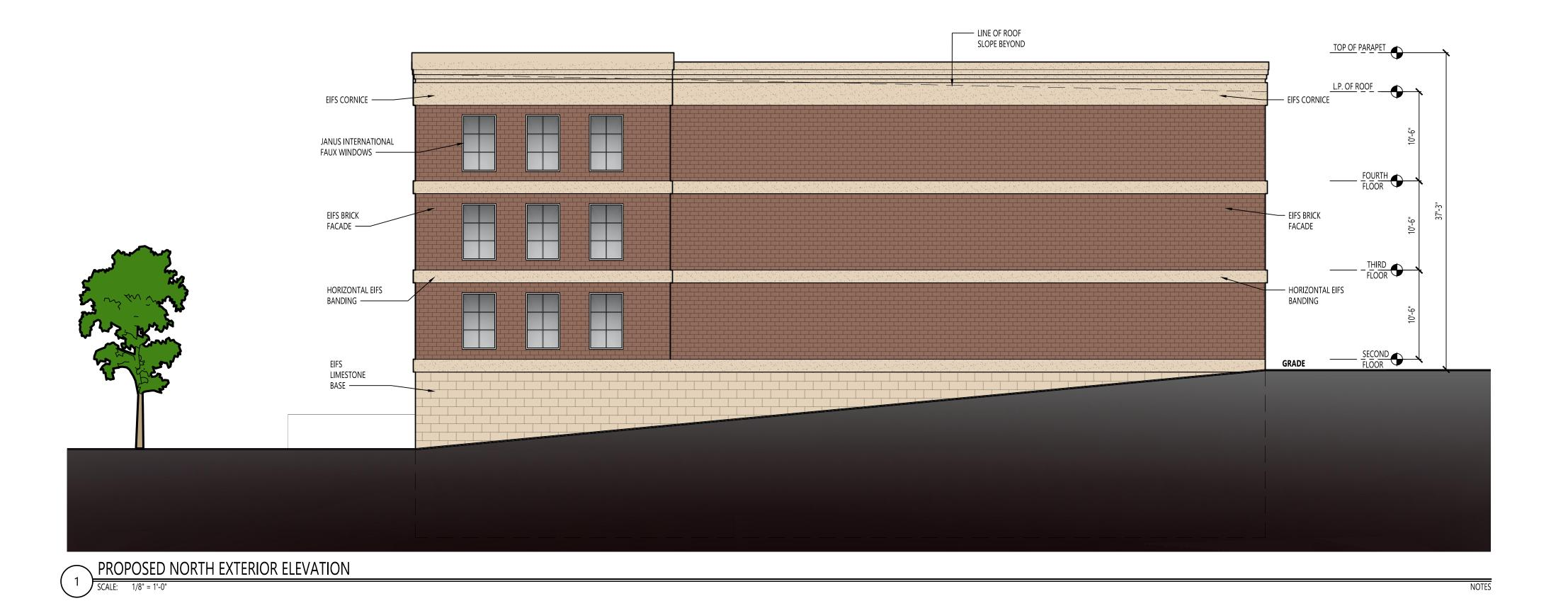
SEAL & SIGNATURE

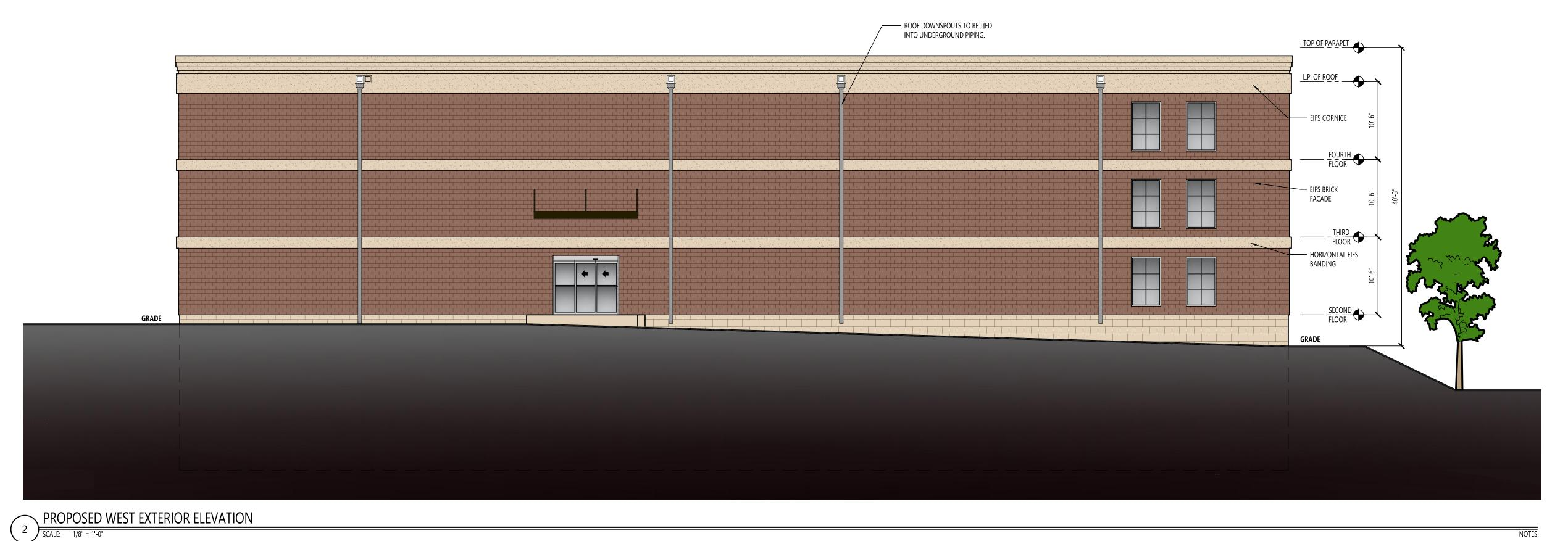


DATE:	05/8/23
PROJECT No.	23032C
DRAWING BY:	D.R.
CHK BY:	J.N.
SHEET NUMBER:	

TITLE DRAWING:

EXTERIOR ELEVATIONS





Architecture P.C.

Architecture Planning Design
406 North Country Road
Saint James, NY 11780
(631) 862-8095

JMN-Architecture.com

THIS DRAWING, PREPARED FOR THE SPECIFIC
PROJECT INDICATED, IS AN INSTRUMENT OF SERVICE,
AND THE PROPERTY OF THE ARCHITECT.
INFRINGEMENT OR ANY USE OF THIS PROJECT IS
PROHIBITED. ANY ALTERATION, OR REPRODUCTION
OF THIS DOCUMENT IS ALSO PROHIBITED WITHOUT
THE WRITTEN CONSENT OF THE ARCHITECT.

ISSUE DATE	COMMENT
02/02/24 03/27/24	TOWN BOARD SUBMISSION PLANNING BOARD

OLILINI.

**KPB PROPERTIES LLC** 

PROJECT:

CORTLANDT SELF STORAGE
3 LOCUST AVENUE
CORTLANDT, NY

SEAL & SIGNATURE



DATE:	05/8/2
PROJECT No.	23032
DRAWING BY:	D.F
CHK BY:	J.N
SHEET NUMBER:	

TITLE DRAWING:

EXTERIOR

A-201

**ELEVATIONS** 

TOWN OF CORTLANDT: TOWN BOARD
WESTCHESTER COUNTY: STATE OF NEW YORK
In the Application of:

3 LOCUST AVENUE LLC

3 LOCUST AVENUE LLC

FOR ZONING
FOR ZONING
TEXT AMENDMENT

For an Amendment to the Zoning Law of the
Town of Cortlandt Pursuant to Article XVI of the
Code of the Town of Cortlandt

Petitioner 3 Locust Avenue LLC ("Petitioner"), by its attorneys Zarin & Steinmetz LLP, 81 Main Street, Suite 415, White Plains, New York 10601, as and for its Petition requesting an amendment of Chapter 307 of the Code of the Town of Cortlandt (the "Zoning Law") (the "Text Amendment," copy annexed hereto as Exhibit "A") to the Honorable Town of Cortlandt (the "Town") Supervisor and Council Members (the "Town Board"), respectfully alleges as follows:

#### INTRODUCTION

- 1. Petitioner respectfully proposes the instant Text Amendment to permit, by Planning Board special permit, Self-Storage Facility use in the Community Commercial District (the "CC District").
- 2. Petitioner proposes to only allow Self-Storage Facility use, as the term is defined in Exhibit "A", on lots that have frontage on either US Route 202/NYS Route 35 or US Route 6. This limitation is proposed to ensure that adjacent residential districts maintain their residential character and to limit traffic flow in adjacent residential districts, while providing an important service to residents in a convenient location.
- 3. By way of background, Petitioner is a limited liability company organized under the laws of the State of New York, with offices at 42 Aqueduct Road, Garrison, New York 10524, and submits this Petition pursuant to Section 307-97 of the Zoning Law.

- 4. The Petitioner is the contract vendee of real property located at 3 Locust Avenue, Cortlandt, New York and described in metes and bounds in the Deed recorded in the Office of the Westchester Clerk in Book 63072 at Page 3681, annexed **Exhibit "B"** (the "Property").
- 5. KPB Properties LLC, a limited liability company organized under the laws of the State of New York, with offices at 42 Aqueduct Road, Garrison, New York 10524, is the Property owner.
- 6. The Property is split zoned, with the southerly portion of the lot (approximately 56,890 square feet) being in the Town's CC District and the northerly portion of the lot (approximately 53,151 square feet) being in the Town's R-20 Single-Family Residential District ("R-20 District"). The applicable portion of the Town Zoning Map is annexed hereto as **Exhibit** "C".
- 7. The Property consists of approximately 110,055 square feet / 2.526 acres and is designated on the Town Tax Map as Section 34.5 Block 2 Lot 6. (*See* Town Tax Map Section 34.5, annexed hereto as **Exhibit "D"**).
- 8. The Property is the former location of the Toddville Elementary School, which closed in 1976, and is also the location of a baseball field (the Old Toddville School LL Field) used by the residents of the Town.
- 9. The currently vacant school building and adjacent parking area are located within the CC District. The baseball field, which utilizes the aforementioned parking area, is located in the R-20 District.
- 10. The Property is located at the corner lot of US Route 202/Crompond Road and Locust Avenue, with a single curb cut on Locust Avenue.

11. The Property is bounded to the north by Bear Mountain State Parkway, to the west by a Multifamily Dwelling use in the R-20 District, to the east by Locust Avenue and a commercial multi-tenant use in the CC District, and to the south by Single-Family Dwelling uses in the R-20 District and a Gasoline Service Station use (Crompond Auto Repair) in the CC District.

#### **PROPOSED USE**

- 12. Petitioner seeks to demolish the existing school building and construct a four-story 75,000 square-foot Self-Storage Facility and additional site improvements, including parking area and access drive replacement and repairs, and additional site landscaping. (*See* Architectural Site Plan and Zoning Info (Drawing No. ASP-100) and Exterior Elevations (Drawing No. A-200), prepared by JMN Architecture PC, last revised February 2, 2024, annexed hereto as **Exhibit "E"**) (the "Proposed Use").
- 13. Not only would the Proposed Use satisfy the demand of Town and Westchester County residents for quality self-storage, but the additional proposed improvements would also provide new and improved recreational facilities and further the Town's sustainability goals.
- 14. Recreational improvements proposed by Petitioner include new bleachers, concession stand, and other field improvements for the existing baseball field, as well as the addition of a children's play area and dog park, all of which will be available to the community.
- 15. The limited parking needs of the proposed Self-Storage Facility will allow the public to continue using the parking area when visiting the Property in connection with the baseball field and other proposed recreational improvements. (*See* Table No. 1 Hourly Trip Generation Rates (HTGR) and Anticipated Site Generated Traffic Volumes, prepared by Colliers Engineering & Design, annexed hereto as **Exhibit "F"**) ("Trip Generation Report").

- 16. The sustainability improvements proposed by Petitioner include electronic vehicle (EV) charging stations, which further the Town's sustainability goals as set forth in its comprehensive plan. (*See* Envision Cortlandt -2018 Sustainable Comprehensive Plan, Land Use Policy 86, p. 80) ("Encourage new commercial developers to provide charging stations for electronic vehicles").
- 17. Further, the proposed building has been carefully designed to best retain the neighborhood character while providing residents with a high quality, energy efficient Self-Storage Facility. Specifically, the Petitioner proposes to construct a building similar in appearance to the existing Toddville Elementary school building by utilizing EIFS brick façade, EIFS limestone base, horizontal EIFS banding between floor levels, and faux windows. This design creates a smooth transition from the more commercial and retail-oriented uses in the CC District to the adjacent residential R-20 District uses and structures.

#### PROPOSED TEXT AMENDMENT

- 18. The CC District is "designed to provide shopping facilities and services for persons residing in immediately adjacent areas," and the Code's limit on business sizes in the CC District are "restricted in order to limit traffic volumes to a level appropriate to the character of the districts." (Zoning Law § 307-5(B)(1)).
- 19. Because the Town's existing CC Districts abut residential districts, the Text Amendment has been drafted to mitigate development that would adversely impact residentially zoned properties and their owners/users.

- 20. First, Self-Storage Facilities would be limited to properties in the CC District that front either US Route 202/NYS Route 35 or US Route 6, as the Comprehensive Plan defines both roads as key east-west transportation routes and as the Town's primary arterial roadways. (*See* Comprehensive Plan, p. 41 & 72).
- 21. Second, Self-Storage Facilities would be prohibited from storing any items outdoors, such as boats, equipment, or motor vehicles, preventing adverse visual impacts for neighboring property owners and passersby.
- 22. Third, in addition to the proposed fifteen-percent maximum building coverage limitation, only a single Self-Storage Facility building would be permitted on each lot, thereby preventing large structures from crowding adjacent properties.
- 23. Lastly, the dimensional requirements provide that a minimum lot area of 100,000 square feet would be required, limiting developments to a larger-sized lots with sufficient space for landscaping or community improvements, as Petitioner proposes herein.
  - 24. Accordingly, Petitioner's proposed Text Amendment would:
    - a. Add to Zoning Law Section 307-4 (Definitions) "SELF-STORAGE FACILITY A fully enclosed commercial and/or business establishment providing varying sizes of individual compartmentalized and/or controlled access to stalls or lockers for the storage of business, recreation and/or household goods."
    - b. Amend Zoning Law Section 307-29 (Table of Required Off-Street Parking Spaces; Rules for Interpretation) to add a "Self Storage Facility" use requiring the following number of spaces: "1 per 10,000 square feet of Gross Floor Area, plus 1 per employee on maximum work shift."

- c. Add new Section 307-65.11 to the Zoning Law, stating: "Self-Storage Facility. A. Purpose. The Town wishes to permit Self-Storage Facility use in the CC District by Planning Board Special Permit, subject to the standards and conditions set forth in Subsection (B), below. B. Standards and conditions: (1) Self-Storage Facility use is limited to tax lots within the CC District with frontage on US Route 202/NYS Route 35 or US Route 6. This provision may not be satisfied through the merger of tax lots subsequent to the date that this provision was adopted. (2) No more than one Self-Storage Facility building per lot. (3) Outdoor storage, including boats, equipment, and motor vehicles, is prohibited. (4) All Self-Storage Facility uses shall comply with the following dimensional requirements: (a) Minimum Lot Area: 60,000 square feet, (b) Minimum Lot Width: 250 feet, (c) Maximum Building Height: 50 feet / 4 stories, (d) Minimum Front Yard: 30 feet, (e) Minimum Side Yard: 10 feet, (f) Maximum Building Coverage: 15% of lot area, (g) Minimum Landscaped Area: 18% of lot area, (h) Maximum Building Floor Area: 75,000 square feet. (5) All Self-Storage Facility units shall be accessible only from the interior of the building. (6) Self-Storage Facilities shall comply with all other requirements of this Chapter, unless specifically modified by this Section."
- d. Amend Zoning Law 307 Attachment 2 (Table of Permitted Uses) to add a "Self Storage Facility" that is only permitted in the CC District by Special Permit (SP).

(See Exhibit "A").

25. The requested Text Amendment would enable Petitioner to construct the proposed Self-Storage Facility, inclusive of the parking area and recreational space improvements, on the Property.

#### BENEFITS OF THE PROPOSED USE

- 26. Petitioner respectfully submits that the adoption of the Text Amendment would be beneficial to all residents in the Town, living and working, by providing Self-Storage services in the Town, improving and maintaining recreational facilities in the Town, and creating a transitional use between nonresidential and residential uses and zones.
- 27. First, the Proposed Use provides a benefit to both current and future residents by providing quality storage options where their residence does not have sufficient storage, allowing such residents to remain in the community for longer periods of time. Importantly, the Petitioner's proposal also provides the Town's resident's much needed recreation improvements on private property.
- 28. Second, the Proposed Use benefits the Town by increasing the tax base and by ensuring that highly visible properties continue to be maintained.
- 29. Third, the Proposed Use has minimal impact on community infrastructure, including roads, schools, sewers, and water.
- 30. Fourth, as evidenced by the enclosed Traffic Generation Report, Self-Storage Facilities do not generate a significant amount of traffic and will not adversely impact nearby traffic. (*See* Exhibit G). Nonetheless, the proposed Text Amendment limits the location of such use to lots located on already existing arterial roadways to allow for convenient access outside of residential neighborhoods.

31. In sum, the granting of the proposed Text Amendment would permit development that is consistent with the Town's overall planning and land use goals and will benefit the community as a whole.

#### **SEQRA**

32. The requested Zoning Text Amendment will not have a significant adverse impact on the environment as defined by the New York State Environmental Quality Review Act ("SEQRA"), as reflected in the accompanying Environmental Assessment Form ("EAF"), annexed hereto as **Exhibit "G"**.

#### **REQUESTED RELIEF**

33. Petitioner respectfully requests that the Honorable Town Board take the following administrative and legislative steps: (a) accept this Petition; (b) place Petitioner on the Town Board's next available agenda for an initial presentation; (c) initiate SEQRA review of the proposed Zoning Law Text Amendment and Concept Plan, including by circulating Notice of Intent to Declare the Town Board as Lead Agency; (d) refer the Zoning Law Text Amendment to the Planning Board for its review and recommendations; (d) refer the Zoning Law Text Amendment to the Westchester County Department of Planning for its recommendations; (e) schedule, notice, and conduct a Public Hearing on the Zoning Law Text Amendment; and (f) adopt the Zoning Law Text Amendment.

[ REMAINDER OF THIS PAGE INTENTIONALLY LEFT BLANK ]

**WHEREFORE**, it is respectfully requested that the instant matter be placed on the next available agenda of the Town Board and be, in all respects, granted.

Dated: February 7, 2024

White Plains, New York

ZARIN & STEINMETZ LLP

By:

David S. Steinmetz Brian T. Sinsabaugh Attorneys for Petitioner 3 Locust Avenue LLC 81 Main Street, Suite 415 White Plains, NY 10601 (914) 682-7800

# EXHIBIT A

(Proposed Zoning Law Text Amendment)

§ 307-4. Definitions.

SELF-STORAGE FACILITY A fully enclosed commercial and/or business establishment providing varying sizes of individual compartmentalized and/or controlled access to stalls or lockers for the storage of business, recreation and/or household goods.

§ 307-29. Table of Required Off-Street Parking Spaces; Rules for Interpretation.

C. The Planning Board will fix the appropriate number of parking spaces required for a particular use by considering the suggested standards herein, as well as information provided by the applicant as to the requirements of the use, as well as generally accepted standards of the planning and engineering professions. The ability to exercise flexibility is further provided for in § 307-34.1.

TABLE OF REQUIRED OFF-STREET PARKING SPACES		
Use	Required Number of Spaces	
Self-Storage Facility	1 per 10,000 square feet of Gross	
	Floor Area, plus 1 per employee	
	on maximum work shift	

#### § 307-65.11. Self-Storage Facility.

- A. <u>Purpose. The Town wishes to permit Self-Storage Facility use in the CC District by Planning Board Special Permit, subject to the standards and conditions set forth in Subsection (B), below.</u>
- **B.** Standards and conditions:
  - (1) Self-Storage Facility use is limited to tax lots within the CC District with frontage on US Route 202/NYS Route 35 or US Route 6. This provision may not be satisfied through the merger of tax lots subsequent to the date that this provision was adopted.
  - (2) No more than one Self-Storage Facility building per lot.
  - (3) Outdoor storage, including boats, equipment, and motor vehicles, is prohibited.
  - (4) All Self-Storage Facility uses shall comply with the following dimensional requirements:
    - (a) Minimum Lot Area: 60,000 square feet
    - (b) Minimum Lot Width: 250 feet
    - (c) Maximum Building Height: 50 feet / 4 stories
    - (d) Minimum Front Yard: 30 feet
    - (e) Minimum Side Yard: 10 feet
    - (f) Maximum Building Coverage: 15% of lot area
    - (g) Minimum Landscaped Area: 18% of lot area

- (h) Maximum Building Floor Area: 75,000 square feet
- (5) <u>All Self-Storage Facility units shall be accessible only from the interior of the building.</u>
- (6) Self-Storage Facilities shall comply with all other requirements of this Chapter, unless specifically modified by this Section.

307 Attachment 2. Table of Permitted Uses.

	CROS	PROS	R-160	R-80	R-40	R-40A	R-20	R-15	R-10	RG	CC	HC	CD	MD	M-1	HC-9A
SELF- STORAGE FACILITY	<u>N</u>	N	<u>N</u>	SP	<u>N</u>	<u>N</u>	<u>N</u>	<u>N</u>	<u>N</u>							

# **EXHIBIT B**

(Deed)

The Office of the Westchester County Clerk: This page is part of the instrument; the County Clerk will rely on the information provided on this page for purposes of indexing this instrument. To the best of submitter's knowledge, the information contained on this Recording and Endorsement Cover Page is consistent with the information contained in the attached document.



\*630723681DFD0050\*

Westchester County Reco	ording & Endorsement Page
Submitter	Information
Name: Elite Real Estate Services Address 1: 1900 Grand Ave Address 2: City/State/Zip: baldwin NY 11510	Phone: (516) 319-8377  Fax: (555) 555-5555  Email: higgins.tj@gmail.com  Reference for Submitter: 6251800-Elite Real Estate Services
	nt Details
	Type: Deed (DED)
Package ID: 2023050100076001002 Documen	Page Count: 4 Total Page Count: 5
Par	ties Additional Parties on Continuation page
1st PARTY  1: HUDSON VALLEY HOSPITAL CENTER - Other  2:	2nd PARTY  1: KPB PROPERTIES LLC - Other  2:
	Derty Additional Properties on Continuation page
Street Address: 3 LOCUST AVENUE	Tax Designation: 34.5-2-6
City/Town: CORTLANDT	Village:
Cross- R	eferences Additional Cross-Refs on Continuation page 3: 4:
	Documents
1: RP-5217 2: TP-584	
Recording Fees	Mortgage Taxes
Statutory Recording Fee: \$40.00	Document Date:
Page Fee: \$25.00	Mortgage Amount:
Cross-Reference Fee: \$0.00  Mortgage Affidavit Filing Fee: \$0.00	Basic: \$0.00
RP-5217 Filing Fee: \$250.00	Westchester: \$0.00
TP-584 Filing Fee: \$5.00	Additional: \$0.00
RPL 291 Notice Fee: \$0.00	MTA: \$0.00
Total Recording Fees Paid: \$320.00	Special: \$0.00
Transfer Taxes	Yonkers: \$0.00
Consideration: \$325,000.00	Total Mortgage Tax: \$0.00
Transfer Tax: \$1,300.00	
Mansion Tax: \$0.00	Dwelling Type: Exempt:
Transfer Tax Number: 11431	Serial #:
RECORDED IN THE OFFICE OF THE WESTCHESTER COUNTY CLERK	Record and Return To
Recorded: 05/01/2023 at 04:12 PM Control Number: 630723681 Witness my hand and official seal  Timothy C.Idoni Westchester County Clerk	Pick-up at County Clerk's office  Catalina Law Firm 1013 Brown Street  Peekskill, NY 10566

#### **QUITCLAIM DEED**

#### **HUDSON VALLEY HOSPITAL CENTER**

TO

#### **KPB PROPERTIES LLC**

COUNTY: WESTCHESTER

TOWN/CITY: CORTLANDT

PROPERTY ADDRESS: **3 LOCUST AVENUE** 

**CORTLANDT MANOR, NY 10567** 

SECTION: 34.5 BLK BLOCK: 2 2

SEC

LOT

6 LOT:

Record and Return to:

Andrea N. Catalina, Esq. Catalina Law Firm 1013 Brown Street Peekskill, NY 10566

THIS INDENTURE, made the 17<sup>th</sup> day of April, 2023

BETWEEN

**HUDSON VALLEY HOSPITAL CENTER**, having an address at 1980 Crompond Road, Cortlandt Manor, NY 10567, party of the first part, and

**KPB PROPERTIES LLC**, having an address at 42 Aqueduct Road, Garrison, NY 10524, party of the second part,

WITNESSETH, that the party of the first part, in consideration of ten dollars and other valuable consideration paid by the party of the second part, does hereby remise, release and quitclaim unto the party of the second part, the heirs or successors and assigns of the party of the second part forever,

9EC 34,5 ALL that certain plot, piece or parcel of land, with the buildings and improvements thereon erected, situate, lying and being in in Section 34.5, Block 2, Lot 6 in the Town of Cortlandt, County of Westchester and State of New York that is bounded and described as follows:

BLK 2

101

6

BEGINNING at the point formed by the intersection of the northerly line of Crompond Road (U.S. Route 202), as widened, and the westerly line of Locust Avenue, which point occupies coordinate position

N 896,354.80 (y)

S 662,280.30 (x)

of the New York State Coordinate System, East Zone (NAD 83).

·

THENCE from the said point of beginning, westerly along the said northerly line of Crompond Road

N 78°31'33" W 253.19 feet (253.20 feet)

to a point on the easterly line of Lot 5 shown on that certain map entitled "Map No. 2 Shipley Park ...," which was filed in the Westchester County Clerk's office on May 15, 1930 as Map No. 3608.

THENCE along the easterly and northerly lines of said Lot 5

N 10°21'00" E 266.72 feet (266.74 feet) and

N 65°56'30" W 70.06 feet (70.07 feet)

to a point at the line of other lands formerly of Shipley Park and now or formerly of Portes.

THENCE along the said Portes land and along the easterly and southerly lines of lands shown on that certain map entitled "Section 2 – Shipley Park North ...," which was filed in the Westchester County Clerk's office on February 7, 1974 as Map No. 18130

N 01°50'00" E 369.87 feet (369.90 feet) and

S 88°10'00" E 99.99 feet (100.00 feet)

to a point at the line of other lands of the City of New York (Catskill Aqueduct).

THENCE along said other lands of the City of New York

S 01°50'00" W 329.88 feet (329.91 feet) and

S 65°56'30" E 189.03 feet (189.04 feet)

to a point at the westerly line of Locust Avenue.

THENCE southerly along the said westerly line of Locust Avenue

S 01°50'00" W 301.17 feet (301.19 feet)

to the northerly line of Crompond Road and the point or place of beginning, containing 2.527 acres, more or less.

Note: The distances in this description have been scaled by 0.9999144 to make them conform to the New York State Plane Coordinate System, East Zone (NAD 83). Values shown parenthetically are ground distances which can be achieved by multiplying the distances used in this description by 1.0000856. This note should appear in any document into which this description is incorporated.

All in accordance with the survey of Badey & Watson Surveying and Engineering, P.C., dated August 13, 2008, as revised May 7, 2009.

BEING the same premises conveyed to the party of the first part by Real Estate Donation Deed dated June 8, 2009 and recorded on August 14, 2009 in Control Number 492220177 and Quitclaim Deed dated March 3, 2023, delivered March 15, 2023 and recorded on April 5, 2023 in Control Number 630543523.

TOGETHER with all right, title and interest, if any, of the party of the first part, in and to any streets and roads abutting the above described premises to the center lines thereof: TOGETHER with the appurtenances and all the estate and rights of the party of the first part in and to said premises; TO HAVE AND TO HOLD the premises herein granted unto the party of the second part, the heirs or successors and assigns of the party of the second part forever.

AND the party of the first part, in compliance with Section 13 of the Lien Law, covenants that the party first part will receive the consideration for this conveyance and will hold the right to receive such consideration as a trust fund to be applied first for the purpose of paying the cost of the improvement and will apply the same first to the payment of the cost of the improvement before using any part of the total of the same for any other purpose.

The word "party" shall be construed as if it read "parties" whenever the sense of this indenture so requires.

IN WITNESS WHEREOF, the party of the first part has duly executed this deed the day and year first above written.

IN PRESENCE OF

Grantor:

**HUDSON VALLEY HOSPITAL CENTER** 

Stacev Petrower

President

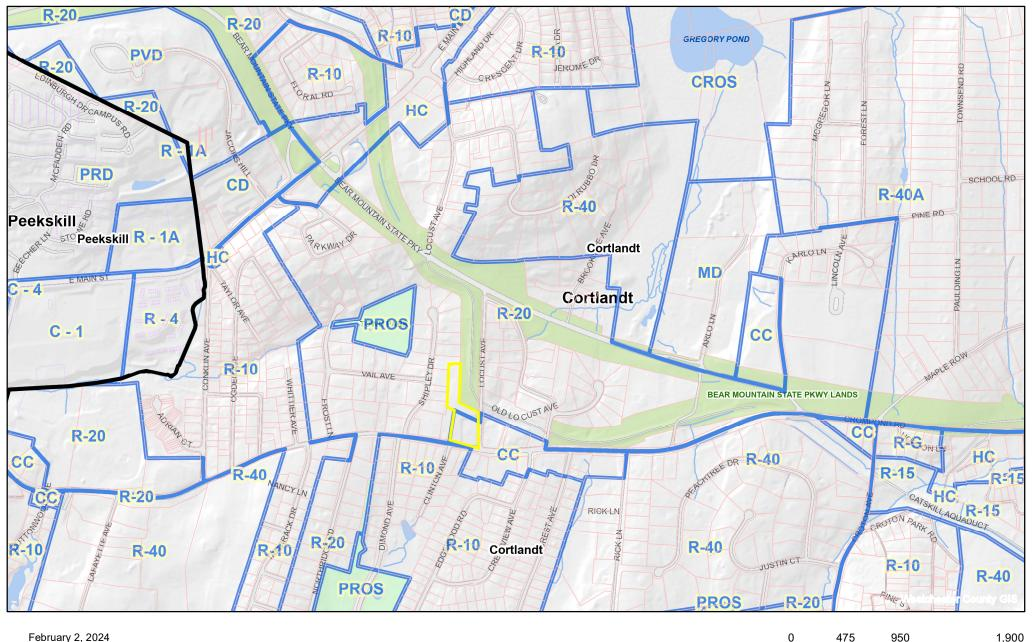
## Acknowledgment Taken Within New York State (RPL 309(a)) State of New York : ss.: County of Westchester On the 17th day of April in the year 2023 before me, the undersigned, personally appeared Stacey Petrower , personally known to me or proved to me on the basis of satisfactory evidence to be the individual(s) whose name(s) is (are) subscribed to the within instrument and acknowledged to me that he/she/they executed the same in his/her/their capacity(ies), and that by his/her/their signature(s) on the instrument, the individual(s), or the person upon behalf of which the individual(s) acted, executed the instrument. MELINDA POON Notary Public, State of New York Reg. No. 02PO6017938 Qualified in New York County Commission Expires December 21, 2026 Acknowledgment Taken Outside New York State State : SS.: County On the \_\_\_\_\_ day of \_\_\_\_ in the year \_\_\_\_ before me, the undersigned, personally appeared \_\_\_\_\_, personally known to me or proved to me on the basis of satisfactory evidence to be the individual(s) whose name(s) is (are) subscribed to the within instrument and acknowledged to me that he/she/they executed the same in his/her/their capacity(ies), and that by his/her/their signature(s) on the instrument, the individual(s), or the person upon behalf of which the individual(s) acted, executed the instrument, and that such individual make such appearance before the undersigned in the (add the city or political subdivision and the state or country or other place the acknowledgment was taken)

Notary Public

# EXHIBIT C

(Town Zoning Map)

## 3 LOCUST AVE. ID: 34.5-2-6 (Cortlandt)



Tax parcel data was provided by local municipality. This map is generated as a public service to Westchester County residents for general information and planning purposes only, and should not be relied upon as a sole informational source. The County of Westchester hereby disclaims any liability from the use of this GIS mapping system by any person or entity. Tax parcel boundaries represent approximate property line location and should NOT be interpreted as or used in lieu of a survey or property boundary description. Property descriptions must be obtained from surveys or deeds. For more information please contact local municipality assessor's office.

1:10,000

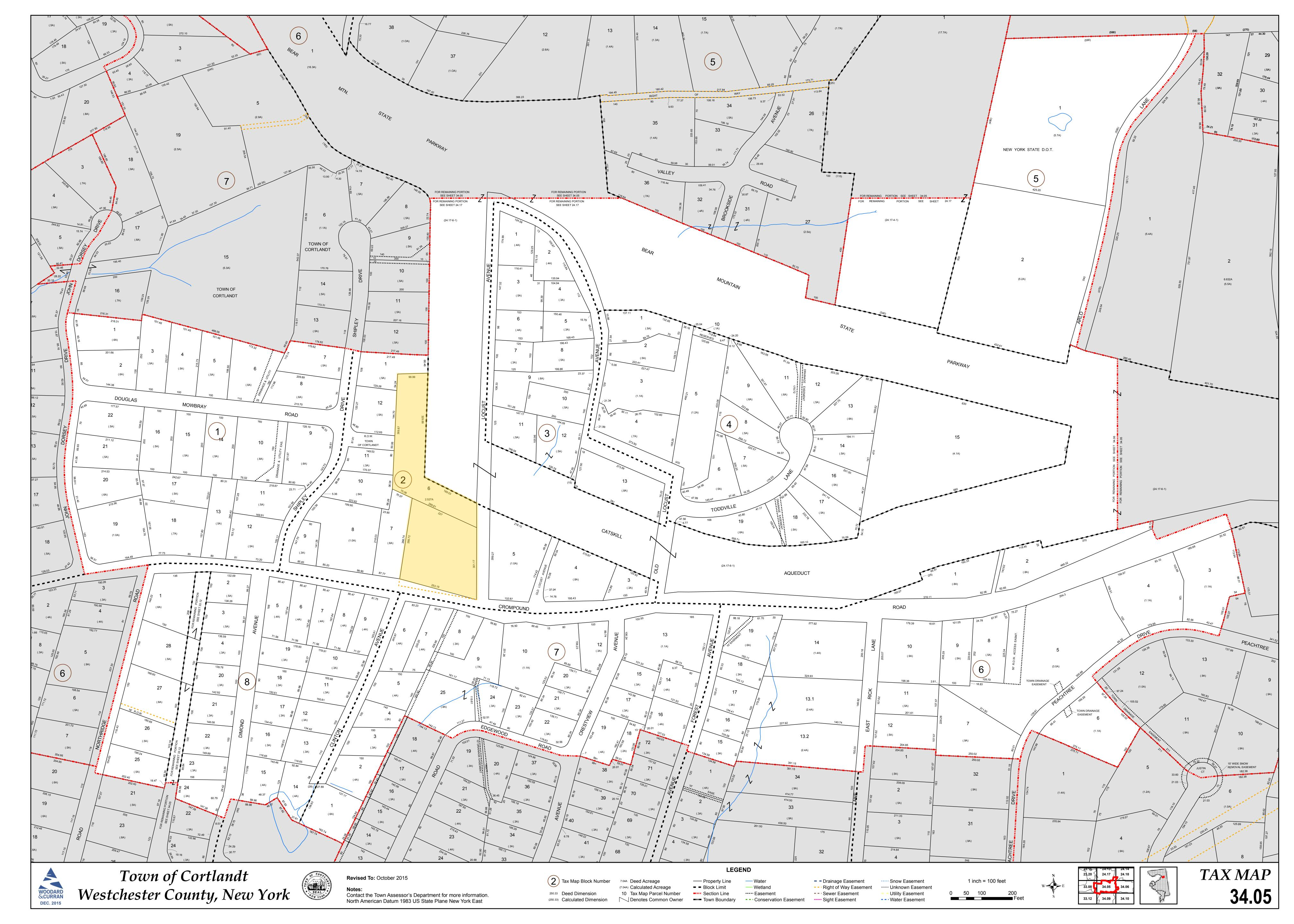
Westchester County GIS

N

Michaelian Office Building
148 Martine Avenue Rm 214
White Plains, New York 10601

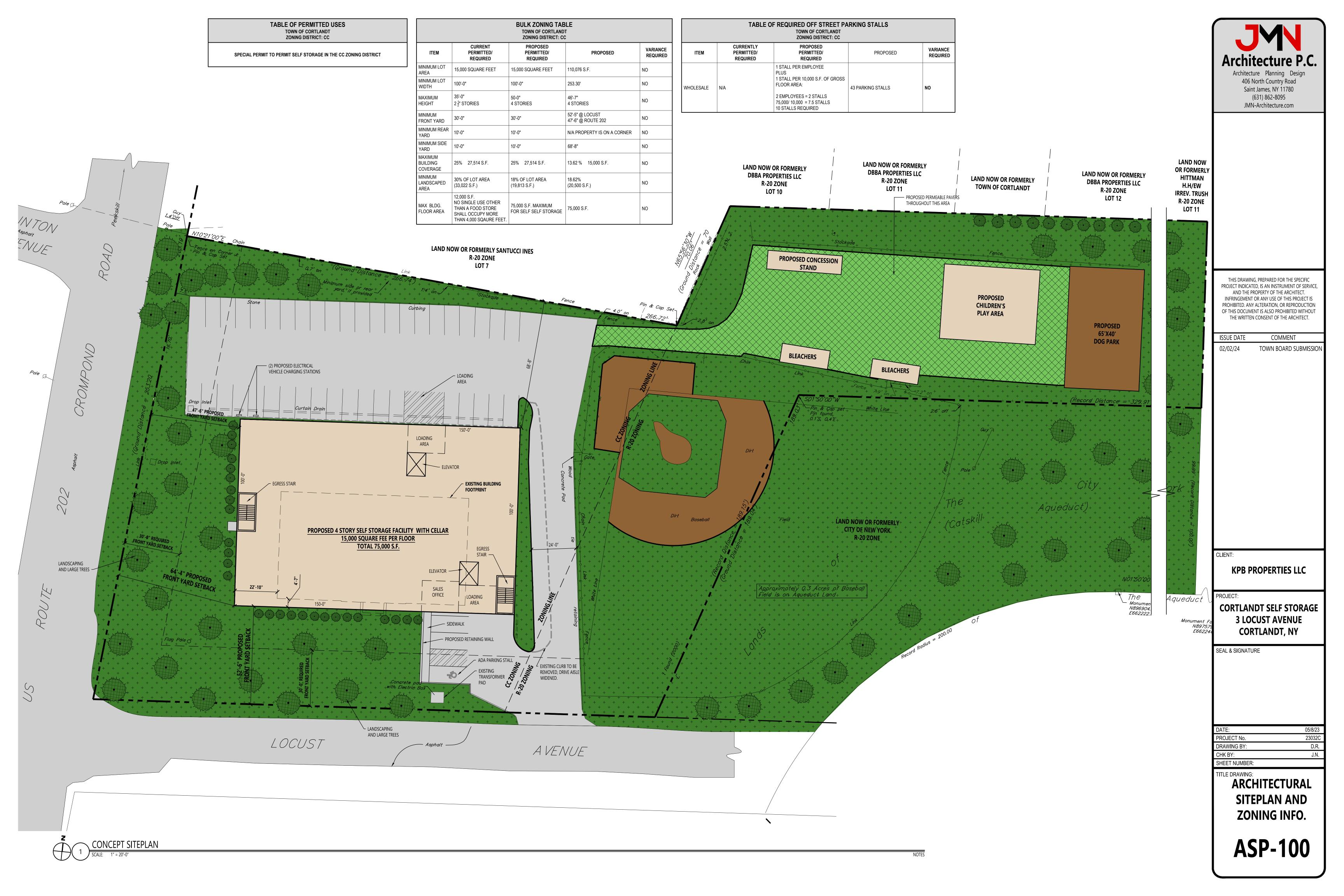
## **EXHIBIT D**

(Town Tax Map - Section 34.5)



## **EXHIBIT E**

(Site Plan and Elevation)





PROPOSED SOUTH EXTERIOR ELEVATION (ROUTE 202)

ISSUE DATE COMMENT



PROPOSED EAST EXTERIOR ELEVATION (LOCUST AVENUE)

SCALE: 1/8" = 1'-0"

Architecture P.C.

Architecture Planning Design

406 North Country Road

Saint James, NY 11780

(631) 862-8095

JMN-Architecture.com

AND THE PROPERTY OF THE ARCHITECT.
INFRINGEMENT OR ANY USE OF THIS PROJECT IS
PROHIBITED. ANY ALTERATION, OR REPRODUCTION
OF THIS DOCUMENT IS ALSO PROHIBITED WITHOUT
THE WRITTEN CONSENT OF THE ARCHITECT.

THIS DRAWING, PREPARED FOR THE SPECIFIC PROJECT INDICATED, IS AN INSTRUMENT OF SERVICE

02/02/24 TOWN BOARD SUBMISSION

CLIENT:

**KPB PROPERTIES LLC** 

PROJECT:

CORTLANDT SELF STORAGE
3 LOCUST AVENUE
CORTLANDT, NY

SEAL & SIGNATURE

DATE:	05/8/23
PROJECT No.	230320
DRAWING BY:	D.R
CHK BY:	J.N.

SHEET NUMBER:

TITLE DRAWING: **EXTERIOR** 

**A-200** 

**ELEVATIONS** 

## **EXHIBIT F**

(Table No. 1 - Hourly Trip Generation Rates (HTGR) and Anticipated Site Generated Traffic Volumes)



Table No. 1
Hourly Trip Generation Rates (HTGR) and
Anticipated Site Generated Traffic Volumes

Cortlandt Self Storage		En	try			Ex	kit		
3 Locust Avenue		Passenger		Total Entry		Passenger		Total Exit	Total
Town of Cortlandt, New York	HTGR <sup>1</sup>	Cars	Trucks	Volume	HTGR <sup>1</sup>	Cars	Trucks	Volume	Volume
Self Storage (56,000 sq. ft. Net Leaseable Area)									
Peak AM Hour	0.07	5	0	5	0.07	4	1	5	10
Peak PM Hour	0.08	6	0	6	0.07	4	1	5	11
Weekday Daily Trips	0.61	44	2	46	0.61	45	1	46	92
Saturday Peak Hour	0.07	4	1	5	0.08	5	1	6	11
Saturday Daily Trips	0.44	31	2	33	0.44	31	2	33	66

#### NOTES:

<sup>1)</sup> THE HOURLY TRIP GENERATION RATES (HTGR) ARE BASED ON DATA PUBLISHED BY THE INSTITUTE OF TRANSPORTATION ENGINEERS (ITE) AS CONTAINED IN THE TRIP GENERATION HANDBOOK, 11TH EDITION, 2021. ITE LAND USE CODE - 151 - MINI-WAREHOUSE NET LEASEABLE AREA RATES.

# **EXHIBIT G**

(Full Environmental Assessment Form)

### Full Environmental Assessment Form Part 1 - Project and Setting

### **Instructions for Completing Part 1**

**Part 1 is to be completed by the applicant or project sponsor.** Responses become part of the application for approval or funding, are subject to public review, and may be subject to further verification.

Complete Part 1 based on information currently available. If additional research or investigation would be needed to fully respond to any item, please answer as thoroughly as possible based on current information; indicate whether missing information does not exist, or is not reasonably available to the sponsor; and, when possible, generally describe work or studies which would be necessary to update or fully develop that information.

Applicants/sponsors must complete all items in Sections A & B. In Sections C, D & E, most items contain an initial question that must be answered either "Yes" or "No". If the answer to the initial question is "Yes", complete the sub-questions that follow. If the answer to the initial question is "No", proceed to the next question. Section F allows the project sponsor to identify and attach any additional information. Section G requires the name and signature of the applicant or project sponsor to verify that the information contained in Part 1 is accurate and complete.

#### A. Project and Applicant/Sponsor Information.

Name of Action or Project: Cortlandt Self Storage					
Project Location (describe, and attach a general location map):					
3 Locust Avenue, Cortlandt, NY					
Brief Description of Proposed Action (include purpose or need):					
The demolition of the existing 2-story building and constructing a new 4-story self-storage Amenities.	facility. Also includes the fol	llowing Proposed Community			
<ul> <li>(1) - Proposed bleachers for the existing baseball field</li> <li>(2) - Proposed Children's Play Area</li> <li>(3) - Proposed Dog Park</li> <li>(4) - Proposed Concession Stand</li> </ul>					
The proposed items above will be located around the existing baseball field, located at the	Northwest corner of the site	e.			
Name of Applicant/Sponsor: Telephone: 914-450-4536					
Sean Barton / 3 locust Avenue, LLC	E-Mail: BarPorcorp@gmail.com				
Address: 42 Aqueduct Road					
City/PO: Garrison	State: NY	Zip Code: 10524			
Project Contact (if not same as sponsor; give name and title/role):	Telephone: 914-220-	9806			
Bryan Sinsabaugh, Esq.	E-Mail: bsinsabaugh@zarin-steinmetz.com				
Address: 81 Main Street, Suite 415	•				
City/PO: White Plains	State: Ny	Zip Code: 10601			
Property Owner (if not same as sponsor):	Telephone: 914-450-	-4536			
Sean Barton / KPB Properties LLC	E-Mail: BarPorcorp@	gmail.com			
Address: 42 Aqueduct Road	1				
City/PO: Garrison	State: NY	Zip Code: <sub>10524</sub>			

### **B.** Government Approvals

B. Government Approvals, Funding, or Sponassistance.)	nsorship. ("Funding" includes grants, loans, ta	x relief, and any othe	r forms of financial
Government Entity	If Yes: Identify Agency and Approval(s) Required	Applicati (Actual or )	
a. City Council, Town Board, ✓Yes ☐No or Village Board of Trustees	Town Board - Zoning Text Admendment		
b. City, Town or Village   ✓ Yes   No  Planning Board or Commission	Town of Cortlandt - Site Plan		
c. City, Town or ☐Yes ☑No Village Zoning Board of Appeals			
d. Other local agencies  ✓Yes□No	Town of Cortlandt Water Services and RPZ		
e. County agencies ✓ Yes□No	Westchester Health Department		
f. Regional agencies ☐Yes ☑No			
g. State agencies □Yes ☑No			
h. Federal agencies ☐Yes ☑No			
<ul><li>i. Coastal Resources.</li><li>i. Is the project site within a Coastal Area, or</li></ul>	or the waterfront area of a Designated Inland W	aterway?	□Yes ✓No
<ul><li>ii. Is the project site located in a community</li><li>iii. Is the project site within a Coastal Erosion</li></ul>	with an approved Local Waterfront Revitalizat Hazard Area?	ion Program?	□ Yes <b>≥</b> No □ Yes <b>≥</b> No
C. Planning and Zoning			
C.1. Planning and zoning actions.			
<ul> <li>Will administrative or legislative adoption, or a only approval(s) which must be granted to enal</li> <li>If Yes, complete sections C, F and G.</li> <li>If No, proceed to question C.2 and con</li> </ul>			□Yes <b>☑</b> No
C.2. Adopted land use plans.			
a. Do any municipally- adopted (city, town, vil where the proposed action would be located? If Yes, does the comprehensive plan include spe would be located?			□Yes <b>☑</b> No
b. Is the site of the proposed action within any I Brownfield Opportunity Area (BOA); design or other?)  If Yes, identify the plan(s):	ocal or regional special planning district (for exated State or Federal heritage area; watershed r		□Yes <b>☑</b> No
c. Is the proposed action located wholly or part or an adopted municipal farmland protection If Yes, identify the plan(s):		pal open space plan,	□Yes ☑No

C.3. Zoning	
a. Is the site of the proposed action located in a municipality with an adopted zoning law or ordinance.  If Yes, what is the zoning classification(s) including any applicable overlay district?  CC (Community Commercial) Zoning District  R-20 (Single Family Residential) Zoning District	✓ Yes No
b. Is the use permitted or allowed by a special or conditional use permit?	<b>∠</b> Yes <b>N</b> o
c. Is a zoning change requested as part of the proposed action?  If Yes,  i. What is the proposed new zoning for the site?	□Yes <b>☑</b> No
C.4. Existing community services.	
a. In what school district is the project site located? 555401 - School District 4	
b. What police or other public protection forces serve the project site?  Cortlandt Manor PD	
c. Which fire protection and emergency medical services serve the project site?  lake Mohegan Fire District	
d. What parks serve the project site? Old Toddville School LL Field	
D. Project Details	
D.1. Proposed and Potential Development	
a. What is the general nature of the proposed action (e.g., residential, industrial, commercial, recreational; if mixed components)? (Mixed Use) - Commercial and Recreational Community use	d, include all
b. a. Total acreage of the site of the proposed action?  b. Total acreage to be physically disturbed?  c. Total acreage (project site and any contiguous properties) owned or controlled by the applicant or project sponsor?  2.526 acres  2.526 acres  2.526 acres	
c. Is the proposed action an expansion of an existing project or use?  i. If Yes, what is the approximate percentage of the proposed expansion and identify the units (e.g., acres, miles square feet)? % Units:	☐ Yes No s, housing units,
square feet)? % Units:  d. Is the proposed action a subdivision, or does it include a subdivision?  If Yes,  i. Purpose or type of subdivision? (e.g., residential, industrial, commercial; if mixed, specify types)	□Yes <b>☑</b> No
<ul><li>ii. Is a cluster/conservation layout proposed?</li><li>iii. Number of lots proposed?</li></ul>	□Yes <b>☑</b> No
e. Will the proposed action be constructed in multiple phases?  i. If No, anticipated period of construction:  ii. If Yes:  Total number of phases anticipated  Anticipated commencement date of phase 1 (including demolition)  Anticipated completion date of final phase  Generally describe connections or relationships among phases, including any contingencies where progred determine timing or duration of future phases:	

f. Does the project incl					□Yes☑No
If Yes, show numbers			m	Maria En 11 (C	
One	e <u>Family</u>	Two Family	Three Family	Multiple Family (four or more)	
Initial Phase					
At completion					
of all phases				<del></del>	
g. Does the proposed a	action include n	ew non-residentia	l construction (incl	uding expansions)?	<b>∠</b> Yes <b>N</b> o
If Yes,					
i. Total number of st	ructures		46'-7" 1 • 1	100'0" 111 1 150'-0" 1	
ii. Approximate exten	et) of largest pro	oposed structure: _	height;	width; and150'-0" length square feet	
				Il result in the impoundment of any lagoon or other storage?	□Yes <b>☑</b> No
If Yes,	ation of a water	suppry, reservoir,	poliu, iake, waste	lagoon of other storage?	
	oundment:				
<ul><li>i. Purpose of the imperior</li><li>ii. If a water impound</li></ul>	ment, the princi	pal source of the	water:	☐ Ground water ☐ Surface water strea	ms Other specify:
iii. If other than water,	, identify the typ	e of impounded/o	contained liquids ar	nd their source.	
	C.1 1		X7.1	:11: 11 6	
				million gallons; surface area: _ height; length	acres
				neight, hength tructure (e.g., earth fill, rock, wood, con	crete):
- <del></del>					<u>,                                      </u>
D.2. Project Operation	ons				
				during construction, operations, or both?	Yes <b>✓</b> No
		ion, grading or in	stallation of utilities	s or foundations where all excavated	
materials will remain	n onsite)				
If Yes:	a of the average	ion or dradging?			
i. What is the purpose	e of the excavat	on or dreaging?	etc ) is proposed	to be removed from the site?	
				lged, and plans to use, manage or dispos	e of them.
iv. Will there be onsit	to downtoring of	nrocessing of ov	anyatad matariala?		Yes No
If yes, describe.					
v. What is the total ar	rea to be dredge	d or excavated?		acres	
vi. What is the maxim	num area to be w	orked at any one	time?	acres	
			or dredging?	feet	
viii. Will the excavation					□Yes □No
ix. Summarize site rec	lamation goals a	and plan:			
h Would the proposed	l action cause of	result in alteration	on of increase or de	ecrease in size of, or encroachment	☐ Yes ✓ No
into any existing w					
If Yes:	,	2, 200	-J		
				water index number, wetland map numb	er or geographic
description):					

<i>ii.</i> Describe how the proposed action would affect that waterbody or wetland, e.g. excavation, fill, placem alteration of channels, banks and shorelines. Indicate extent of activities, alterations and additions in sq	
<i>iii.</i> Will the proposed action cause or result in disturbance to bottom sediments?  If Yes, describe:	□Yes□No
<ul><li>iv. Will the proposed action cause or result in the destruction or removal of aquatic vegetation?</li><li>If Yes:</li></ul>	☐ Yes☐No
acres of aquatic vegetation proposed to be removed:	
expected acreage of aquatic vegetation remaining after project completion:	
• purpose of proposed removal (e.g. beach clearing, invasive species control, boat access):	
proposed method of plant removal:	
if chemical/herbicide treatment will be used, specify product(s):	
v. Describe any proposed reclamation/mitigation following disturbance:	
c. Will the proposed action use, or create a new demand for water?	<b>∠</b> Yes <b>N</b> o
If Yes:	
i. Total anticipated water usage/demand per day:580 gallons/day	
ii. Will the proposed action obtain water from an existing public water supply?	<b>∠</b> Yes <b>□</b> No
If Yes:	
Name of district or service area:	
Does the existing public water supply have capacity to serve the proposal?	✓ Yes No
• Is the project site in the existing district?	✓ Yes ☐ No
• Is expansion of the district needed?	☐ Yes  No
• Do existing lines serve the project site?	✓ Yes ☐ No
iii. Will line extension within an existing district be necessary to supply the project? If Yes:	☐Yes <b>Z</b> No
Describe extensions or capacity expansions proposed to serve this project:	
Source(s) of supply for the district:	
<i>iv.</i> Is a new water supply district or service area proposed to be formed to serve the project site? If, Yes:	☐ Yes <b>Z</b> No
Applicant/sponsor for new district:	
Date application submitted or anticipated:	
Proposed source(s) of supply for new district:	
v. If a public water supply will not be used, describe plans to provide water supply for the project:	
vi. If water supply will be from wells (public or private), what is the maximum pumping capacity:	gallons/minute.
d. Will the proposed action generate liquid wastes?	<b>∠</b> Yes □No
If Yes:	
i. Total anticipated liquid waste generation per day: gallons/day	
<i>ii.</i> Nature of liquid wastes to be generated (e.g., sanitary wastewater, industrial; if combination, describe all approximate volumes or proportions of each):	I components and
approximate volumes or proportions of each):  Sanitary Sewer waste from small employee restroom, to be used during business operations only, not for public use	
iii. Will the proposed action use any existing public wastewater treatment facilities?  If Yes:	☐ Yes <b>∠</b> No
Name of wastewater treatment plant to be used:	
Name of district:	
Does the existing wastewater treatment plant have capacity to serve the project?      Is the project site in the existing district?	☐ Yes ☐ No
<ul><li> Is the project site in the existing district?</li><li> Is expansion of the district needed?</li></ul>	□Yes□No □Yes□No
• 18 expansion of the district needed?	

Do existing sewer lines serve the project site?	□Yes□No
Will a line extension within an existing district be necessary to serve the project?	□Yes□No
If Yes:	
Describe extensions or capacity expansions proposed to serve this project:	
:. Will a many most and the format district has formed to some the major site?	
<ul><li>iv. Will a new wastewater (sewage) treatment district be formed to serve the project site?</li><li>If Yes:</li></ul>	□Yes□No
Applicant/sponsor for new district:	
Date application submitted or anticipated:	<del></del>
What is the receiving water for the wastewater discharge?	
• What is the receiving water for the wastewater discharge?	ifying proposed
receiving water (name and classification if surface discharge or describe subsurface disposal plans):	
vi. Describe any plans or designs to capture, recycle or reuse liquid waste:	
vi. Describe any plans of designs to capture, recycle of feuse fiquid waste.	
e. Will the proposed action disturb more than one acre and create stormwater runoff, either from new point	<b>∠</b> Yes <b>□</b> No
sources (i.e. ditches, pipes, swales, curbs, gutters or other concentrated flows of stormwater) or non-point source (i.e. sheet flow) during construction or post construction?	
If Yes:	
<i>i.</i> How much impervious surface will the project create in relation to total size of project parcel?	
Square feet or 0.812 acres (impervious surface)	
Square feet or screen (parcel size)  ii. Describe types of new point sources. N/A, proposed will match existing flow characteristics during construction and post con	
ii. Describe types of new point sources. N/A, proposed will match existing flow characteristics during construction and post con	struction
::: When will the common of the direct of the common of the direct of the common of th	
<i>iii.</i> Where will the stormwater runoff be directed (i.e. on-site stormwater management facility/structures, adjacent progroundwater, on-site surface water or off-site surface waters)?	roperties,
existing on-site stormwater management facility/structures	
If to surface waters, identify receiving water bodies or wetlands:	
<del></del>	
Will stormwater runoff flow to adjacent properties?	☐ Yes ☑ No
iv. Does the proposed plan minimize impervious surfaces, use pervious materials or collect and re-use stormwater?	✓ Yes No
f. Does the proposed action include, or will it use on-site, one or more sources of air emissions, including fuel	□Yes <b>☑</b> No
combustion, waste incineration, or other processes or operations?  If Yes, identify:	
<i>i.</i> Mobile sources during project operations (e.g., heavy equipment, fleet or delivery vehicles)	
ii. Stationary sources during construction (e.g., power generation, structural heating, batch plant, crushers)	
<del></del>	
iii. Stationary sources during operations (e.g., process emissions, large boilers, electric generation)	
g. Will any air emission sources named in D.2.f (above), require a NY State Air Registration, Air Facility Permit,	□Yes <b>☑</b> No
or Federal Clean Air Act Title IV or Title V Permit? If Yes:	
<i>i.</i> Is the project site located in an Air quality non-attainment area? (Area routinely or periodically fails to meet	□Yes□No
ambient air quality standards for all or some parts of the year)	
ii. In addition to emissions as calculated in the application, the project will generate:	
•Tons/year (short tons) of Carbon Dioxide (CO <sub>2</sub> )	
•Tons/year (short tons) of Nitrous Oxide (N <sub>2</sub> O)	
•Tons/year (short tons) of Perfluorocarbons (PFCs)	
•Tons/year (short tons) of Sulfur Hexafluoride (SF <sub>6</sub> )	
•Tons/year (short tons) of Carbon Dioxide equivalent of Hydroflourocarbons (HFCs)	
• Tons/year (short tons) of Hazardous Air Pollutants (HAPs)	

h. Will the proposed action generate or emit methane (included landfills, composting facilities)?  If Yes:		□Yes <b>☑</b> No
<ul><li>i. Estimate methane generation in tons/year (metric):</li><li>ii. Describe any methane capture, control or elimination me electricity, flaring):</li></ul>	easures included in project design (e.g., combustion to g	enerate heat or
Will the proposed action result in the release of air polluta quarry or landfill operations?  If Yes: Describe operations and nature of emissions (e.g., di		□Yes <b>☑</b> No
<ul> <li>j. Will the proposed action result in a substantial increase in new demand for transportation facilities or services?</li> <li>If Yes: <ul> <li>i. When is the peak traffic expected (Check all that apply)</li> <li>Randomly between hours of</li></ul></li></ul>	: ☐ Morning	Yes
<ul> <li>iii. Parking spaces: Existing</li></ul>	sting roads, creation of new roads or change in existing available within ½ mile of the proposed site? ortation or accommodations for use of hybrid, electric	✓Yes□No
<ul> <li>k. Will the proposed action (for commercial or industrial profor energy?</li> <li>If Yes: <ul> <li>i. Estimate annual electricity demand during operation of the commercial or industrial proformers.</li> </ul> </li> <li>ii. Anticipated sources/suppliers of electricity for the project other):</li> </ul>	he proposed action:	
iii. Will the proposed action require a new, or an upgrade, to	o an existing substation?	∏Yes∏No
Hours of operation. Answer all items which apply.     i. During Construction:	<ul> <li>ii. During Operations:</li> <li>Monday - Friday:</li> <li>Saturday:</li> <li>Sunday:</li> <li>Holidays:</li> <li>TBD</li> </ul>	

operation, or both?  If yes:  i. Provide details including sources, time of day and duration:  ii. Will the proposed action remove existing natural barriers that could act as a noise barrier or screen?  Describe:  n. Will the proposed action have outdoor lighting?  If yes:  i. Describe source(s), location(s), height of fixture(s), direction/aim, and proximity to nearest occupied structures:  ii. Will proposed action remove existing natural barriers that could act as a light barrier or screen?  Describe:  O. Does the proposed action have the potential to produce odors for more than one hour per day?  If Yes, describe possible sources, potential frequency and duration of odor emissions, and proximity to nearest occupied structures:  p. Will the proposed action include any bulk storage of petroleum (combined capacity of over 1,100 gallons) or chemical products 185 gallons in above ground storage or any amount in underground storage?  If Yes:  i. Product(s) to be stored  ii. Volume(s) per unit time (e.g., month, year)	·□No
ii. Will the proposed action remove existing natural barriers that could act as a noise barrier or screen?  Describe:  n. Will the proposed action have outdoor lighting?  If yes:  i. Describe source(s), location(s), height of fixture(s), direction/aim, and proximity to nearest occupied structures:  ii. Will proposed action remove existing natural barriers that could act as a light barrier or screen?  Describe:  O. Does the proposed action have the potential to produce odors for more than one hour per day?  If Yes, describe possible sources, potential frequency and duration of odor emissions, and proximity to nearest occupied structures:  p. Will the proposed action include any bulk storage of petroleum (combined capacity of over 1,100 gallons) or chemical products 185 gallons in above ground storage or any amount in underground storage?  If Yes:  i. Product(s) to be stored  ii. Volume(s) per unit time (e.g., month, year)	·□No
n. Will the proposed action have outdoor lighting?  If yes:  i. Describe source(s), location(s), height of fixture(s), direction/aim, and proximity to nearest occupied structures:  ii. Will proposed action remove existing natural barriers that could act as a light barrier or screen?  Describe:  O. Does the proposed action have the potential to produce odors for more than one hour per day?  If Yes, describe possible sources, potential frequency and duration of odor emissions, and proximity to nearest occupied structures:  p. Will the proposed action include any bulk storage of petroleum (combined capacity of over 1,100 gallons) or chemical products 185 gallons in above ground storage or any amount in underground storage?  If Yes:  i. Product(s) to be stored  ii. Volume(s) per unit time (e.g., month, year)	·□No
n. Will the proposed action have outdoor lighting?  If yes:  i. Describe source(s), location(s), height of fixture(s), direction/aim, and proximity to nearest occupied structures:  ii. Will proposed action remove existing natural barriers that could act as a light barrier or screen?  Describe:  O. Does the proposed action have the potential to produce odors for more than one hour per day?  If Yes, describe possible sources, potential frequency and duration of odor emissions, and proximity to nearest occupied structures:  p. Will the proposed action include any bulk storage of petroleum (combined capacity of over 1,100 gallons) or chemical products 185 gallons in above ground storage or any amount in underground storage?  If Yes:  i. Product(s) to be stored  ii. Volume(s) per unit time (e.g., month, year)	·□No
n. Will the proposed action have outdoor lighting?  i. Describe source(s), location(s), height of fixture(s), direction/aim, and proximity to nearest occupied structures:  ii. Will proposed action remove existing natural barriers that could act as a light barrier or screen?  Describe:  o. Does the proposed action have the potential to produce odors for more than one hour per day?  If Yes, describe possible sources, potential frequency and duration of odor emissions, and proximity to nearest occupied structures:  p. Will the proposed action include any bulk storage of petroleum (combined capacity of over 1,100 gallons) or chemical products 185 gallons in above ground storage or any amount in underground storage?  If Yes:  i. Product(s) to be stored  ii. Volume(s) per unit time (e.g., month, year)	
If yes:  i. Describe source(s), location(s), height of fixture(s), direction/aim, and proximity to nearest occupied structures:  ii. Will proposed action remove existing natural barriers that could act as a light barrier or screen?  Describe:  o. Does the proposed action have the potential to produce odors for more than one hour per day?  If Yes, describe possible sources, potential frequency and duration of odor emissions, and proximity to nearest occupied structures:  p. Will the proposed action include any bulk storage of petroleum (combined capacity of over 1,100 gallons) or chemical products 185 gallons in above ground storage or any amount in underground storage?  If Yes:  i. Product(s) to be stored  ii. Volume(s) per unit time (e.g., month, year)	
If yes:  i. Describe source(s), location(s), height of fixture(s), direction/aim, and proximity to nearest occupied structures:  ii. Will proposed action remove existing natural barriers that could act as a light barrier or screen?  Describe:  o. Does the proposed action have the potential to produce odors for more than one hour per day?  If Yes, describe possible sources, potential frequency and duration of odor emissions, and proximity to nearest occupied structures:  p. Will the proposed action include any bulk storage of petroleum (combined capacity of over 1,100 gallons) or chemical products 185 gallons in above ground storage or any amount in underground storage?  If Yes:  i. Product(s) to be stored  ii. Volume(s) per unit time (e.g., month, year)	
<ul> <li>i. Describe source(s), location(s), height of fixture(s), direction/aim, and proximity to nearest occupied structures:   </li></ul>	✓No
ii. Will proposed action remove existing natural barriers that could act as a light barrier or screen?  Describe:  O. Does the proposed action have the potential to produce odors for more than one hour per day?  If Yes, describe possible sources, potential frequency and duration of odor emissions, and proximity to nearest occupied structures:  Describe:  Describe:  O. Does the proposed action have the potential to produce odors for more than one hour per day?  Describe:  Describe	✓No
Describe:  O. Does the proposed action have the potential to produce odors for more than one hour per day?  If Yes, describe possible sources, potential frequency and duration of odor emissions, and proximity to nearest occupied structures:  Describe:  O. Does the proposed action have the potential to produce odors for more than one hour per day?  Per da	✓No
Describe:  O. Does the proposed action have the potential to produce odors for more than one hour per day?  If Yes, describe possible sources, potential frequency and duration of odor emissions, and proximity to nearest occupied structures:  Describe:  O. Does the proposed action have the potential to produce odors for more than one hour per day?  Per da	<b>Z</b> INO
o. Does the proposed action have the potential to produce odors for more than one hour per day?  If Yes, describe possible sources, potential frequency and duration of odor emissions, and proximity to nearest occupied structures:  p. Will the proposed action include any bulk storage of petroleum (combined capacity of over 1,100 gallons) or chemical products 185 gallons in above ground storage or any amount in underground storage?  If Yes:  i. Product(s) to be stored  ii. Volume(s) per unit time (e.g., month, year)	
p. Will the proposed action include any bulk storage of petroleum (combined capacity of over 1,100 gallons) or chemical products 185 gallons in above ground storage or any amount in underground storage?  If Yes:  i. Product(s) to be stored  ii. Volume(s) per unit time (e.g., month, year)	
p. Will the proposed action include any bulk storage of petroleum (combined capacity of over 1,100 gallons) or chemical products 185 gallons in above ground storage or any amount in underground storage?  If Yes:  i. Product(s) to be stored  ii. Volume(s) per unit time (e.g., month, year)	No
p. Will the proposed action include any bulk storage of petroleum (combined capacity of over 1,100 gallons) or chemical products 185 gallons in above ground storage or any amount in underground storage?  If Yes:  i. Product(s) to be stored  ii. Volume(s) per unit time (e.g., month, year)	<b>2</b> 110
or chemical products 185 gallons in above ground storage or any amount in underground storage?  If Yes:  i. Product(s) to be stored	
or chemical products 185 gallons in above ground storage or any amount in underground storage?  If Yes:  i. Product(s) to be stored	
or chemical products 185 gallons in above ground storage or any amount in underground storage?  If Yes:  i. Product(s) to be stored	
If Yes:  i. Product(s) to be stored  ii. Volume(s) per unit time (e.g., month, year)	✓No
<ul><li>i. Product(s) to be stored</li><li>ii. Volume(s) per unit time (e.g., month, year)</li></ul>	
iii. Generally, describe the proposed storage facilities:	
q. Will the proposed action (commercial, industrial and recreational projects only) use pesticides (i.e., herbicides,	s 🗹 No
insecticides) during construction or operation?	s <b>Z</b> INO
If Yes:	
i. Describe proposed treatment(s):	
	s □No s □No
of solid waste (excluding hazardous materials)?	, <u>П</u> ио
If Yes:	
i. Describe any solid waste(s) to be generated during construction or operation of the facility:	
<ul> <li>Construction:</li></ul>	
ii. Describe any proposals for on-site minimization, recycling or reuse of materials to avoid disposal as solid waste:	
• Construction: none	
O	
• Operation:	
iii. Proposed disposal methods/facilities for solid waste generated on-site:	
Construction: private carter in accordance with regulations	
Oneration: private carter in accordance with regulations	
Operation:private carter in accordance with regulations	
Operation:	

s. Does the proposed action include construction or mod	lification of a solid waste m	nanagement facility?	Yes 🗹 No
<ul><li>If Yes:</li><li>i. Type of management or handling of waste proposed</li></ul>	I for the cite (e.g. recycling	or transfor station, composting	a landfill or
other disposal activities):			
<i>ii.</i> Anticipated rate of disposal/processing:			
• Tons/month, if transfer or other non-	-combustion/thermal treatm	ent, or	
• Tons/hour, if combustion or thermal			
iii. If landfill, anticipated site life:	years		
t. Will the proposed action at the site involve the comme	ercial generation, treatment,	, storage, or disposal of hazard	lous □Yes ✓ No
waste?			
<ul><li>If Yes:</li><li>i. Name(s) of all hazardous wastes or constituents to b</li></ul>	a ganaratad handlad or ma	nagad at facility:	
i. Ivalle(s) of all liazardous wastes of constituents to b	e generated, nandied of ma	naged at facility.	
ii. Generally describe processes or activities involving	hazardous wastes or constit	tuents:	
-			······································
iii. Specify amount to be handled or generated	tons/month		
iv. Describe any proposals for on-site minimization, re-		us constituents:	
<del></del>			
W'll a land a land a land a land a land	CC. '4 . 1 1	'1'4 . 0	□Yes□No
v. Will any hazardous wastes be disposed at an existin If Yes: provide name and location of facility:			
if Test provide name and rocation of facility.			
If No: describe proposed management of any hazardous	wastes which will not be se	ent to a hazardous waste facili	ty:
E. Site and Setting of Proposed Action			
E.1. Land uses on and surrounding the project site			
a. Existing land uses.			
i. Check all uses that occur on, adjoining and near the			
☐ Urban ☐ Industrial ☑ Commercial ☑ Resi☐ Forest ☐ Agriculture ☐ Aquatic ☐ Other	er (specify):		
ii. If mix of uses, generally describe:	(specify).		
b. Land uses and covertypes on the project site.			
Land use or	Current	Acreage After	Change
Covertype	Acreage	Project Completion	(Acres +/-)
• Roads, buildings, and other paved or impervious	0.574	0.812	+0.238
surfaces			
• Forested			
<ul> <li>Meadows, grasslands or brushlands (non- agricultural, including abandoned agricultural)</li> </ul>			
Agricultural			
(includes active orchards, field, greenhouse etc.)			
Surface water features			
(lakes, ponds, streams, rivers, etc.)			
Wetlands (freshwater or tidal)			
Non-vegetated (bare rock, earth or fill)	0.274	0.056	-0.218
• Other			
Describe:			

d. Are there any facilities serving children, the elderly, people with disabilities (e.g., schools, hospitals, licensed day care centers, or group homes) within 1500 feet of the project site?  If Yes,  i. Identify Facilities:	☐ Yes  No
e. Does the project site contain an existing dam?  If Yes:	☐ Yes ✓ No
i. Dimensions of the dam and impoundment:	
Dam height: feet	
• Dam length: feet	
<ul> <li>Surface area: acres</li> <li>Volume impounded: gallons OR acre-feet</li> </ul>	
ii. Dam's existing hazard classification:	
iii. Provide date and summarize results of last inspection:	
f. Has the project site ever been used as a municipal, commercial or industrial solid waste management facility, or does the project site adjoin property which is now, or was at one time, used as a solid waste management facility.	☐Yes <b>☑</b> No ility?
If Yes:  i. Has the facility been formally closed?	☐Yes ✓ No
If yes, cite sources/documentation:	
ii. Describe the location of the project site relative to the boundaries of the solid waste management facility:	
iii. Describe any development constraints due to the prior solid waste activities:	
g. Have hazardous wastes been generated, treated and/or disposed of at the site, or does the project site adjoin property which is now or was at one time used to commercially treat, store and/or dispose of hazardous waste?	☐ Yes ✓ No
If Yes:  i. Describe waste(s) handled and waste management activities, including approximate time when activities occurred.	red:
h. Potential contamination history. Has there been a reported spill at the proposed project site, or have any	☐ Yes ✓ No
remedial actions been conducted at or adjacent to the proposed site?	
If Yes:  i. Is any portion of the site listed on the NYSDEC Spills Incidents database or Environmental Site Remediation database? Check all that apply:	☐ Yes ✓ No
☐ Yes – Spills Incidents database Provide DEC ID number(s):	
☐ Yes – Environmental Site Remediation database Provide DEC ID number(s):  ☐ Neither database	
ii. If site has been subject of RCRA corrective activities, describe control measures:	
<ul><li>iii. Is the project within 2000 feet of any site in the NYSDEC Environmental Site Remediation database?</li><li>If yes, provide DEC ID number(s):</li></ul>	□Yes□No
iv. If yes to (i), (ii) or (iii) above, describe current status of site(s):	
	·

v. Is the project site subject to an institutional control		□Yes <b>☑</b> No
<ul> <li>If yes, DEC site ID number:</li></ul>		
<ul> <li>Describe the type of institutional control (e.g., deed restriction or easement):</li> <li>Describe any use limitations:</li> </ul>		
Describe any engineering controls:		<del></del>
Will the project affect the institutional or engi		☐ Yes ☐ No
• Explain:		
E.2. Natural Resources On or Near Project Site		
a. What is the average depth to bedrock on the project s	ite?	
b. Are there bedrock outcroppings on the project site?		☐ Yes <b>☑</b> No
If Yes, what proportion of the site is comprised of bedr	ock outcroppings?%	
c. Predominant soil type(s) present on project site:	UpB	98 %
71 (71	UwB	%
		%
d. What is the average depth to the water table on the p	roject site? Average:>6.5_ feet	
e. Drainage status of project site soils: Well Drained		
Moderately V		
<b>☑</b> Poorly Draine		
f. Approximate proportion of proposed action site with		
	10-15%:%	of site
	% or greater:%	of site
g. Are there any unique geologic features on the projec		☐ Yes <b>Z</b> No
If Yes, describe:		
<ul><li>h. Surface water features.</li><li>i. Does any portion of the project site contain wetland</li></ul>	s or other waterbodies (including streams, ri	vers, □Yes No
ponds or lakes)?		
ii. Do any wetlands or other waterbodies adjoin the pro	ject site?	□Yes <b>☑</b> No
If Yes to either <i>i</i> or <i>ii</i> , continue. If No, skip to E.2.i. <i>iii</i> . Are any of the wetlands or waterbodies within or adjoining the project site regulated by any federal,		
state or local agency?	ijonning the project she regulated by any rec	leral,  ✓Yes□No
<i>iv.</i> For each identified regulated wetland and waterbod	y on the project site, provide the following i	information:
• Streams: Name	Classifi	cation
Lakes or Ponds: Name	Classifi	cation
<ul><li>Wetlands: Name</li><li>Wetland No. (if regulated by DEC)</li></ul>	Approx	imate Size
v. Are any of the above water bodies listed in the most		npaired Yes No
waterbodies?	Toolin compilation of 1, 12 which quanty in	
If yes, name of impaired water body/bodies and basis for	or listing as impaired:	
i. Is the project site in a designated Floodway?		□Yes <b>☑</b> No
j. Is the project site in the 100-year Floodplain?		□Yes <b>∠</b> No
k. Is the project site in the 500-year Floodplain?		□Yes <b>☑</b> No
1. Is the project site located over, or immediately adjoin If Yes:	ing, a primary, principal or sole source aqui	fer?
i. Name of aquifer:		
•		

m. Identify the predominant wildlife species that occupy or use the project site:	
n. Does the project site contain a designated significant natural community? If Yes:	☐Yes <b>☑</b> No
i. Describe the habitat/community (composition, function, and basis for designation):	
ii. Source(s) of description or evaluation:	
iii. Extent of community/habitat:	
• Currently: acres	
Following completion of project as proposed: acres	
• Gain or loss (indicate + or -): acres	
<ul> <li>o. Does project site contain any species of plant or animal that is listed by the federal government or NYS as endangered or threatened, or does it contain any areas identified as habitat for an endangered or threatened spec If Yes: <ol> <li>Species and listing (endangered or threatened):</li> </ol> </li> </ul>	☐ Yes <b>☑</b> No :ies?
<ul> <li>p. Does the project site contain any species of plant or animal that is listed by NYS as rare, or as a species of special concern?</li> <li>If Yes: <ul> <li>i. Species and listing:</li> </ul> </li> </ul>	□Yes☑No
q. Is the project site or adjoining area currently used for hunting, trapping, fishing or shell fishing?  If yes, give a brief description of how the proposed action may affect that use:	□Yes •No
E.3. Designated Public Resources On or Near Project Site	
a. Is the project site, or any portion of it, located in a designated agricultural district certified pursuant to Agriculture and Markets Law, Article 25-AA, Section 303 and 304?  If Yes, provide county plus district name/number:	∐Yes <b>Z</b> No
b. Are agricultural lands consisting of highly productive soils present?  i. If Yes: acreage(s) on project site?  ii. Source(s) of soil rating(s):	∐Yes <b>☑</b> No
c. Does the project site contain all or part of, or is it substantially contiguous to, a registered National Natural Landmark?  If Yes:  i. Nature of the natural landmark: ☐ Biological Community ☐ Geological Feature  ii. Provide brief description of landmark, including values behind designation and approximate size/extent:	□Yes <b>☑</b> No
d. Is the project site located in or does it adjoin a state listed Critical Environmental Area?  If Yes:  i. CEA name:  ii. Basis for designation:	
iii. Designating agency and date:	

e. Does the project site contain, or is it substantially contiguous to, a but which is listed on the National or State Register of Historic Places, or Office of Parks, Recreation and Historic Preservation to be eligible for If Yes:	that has been determined by the Commission	
i. Nature of historic/archaeological resource: ☐Archaeological Site ii. Name:	☐ Historic Building or District	
iii. Brief description of attributes on which listing is based:		
f. Is the project site, or any portion of it, located in or adjacent to an are archaeological sites on the NY State Historic Preservation Office (SH		<b>✓</b> Yes □No
g. Have additional archaeological or historic site(s) or resources been id If Yes:  i. Describe possible resource(s):  ii. Basis for identification:		□Yes <b>☑</b> No
<ul><li>h. Is the project site within fives miles of any officially designated and p scenic or aesthetic resource?</li><li>If Yes: <ul><li>i. Identify resource:</li></ul></li></ul>	•	∐Yes <b>Z</b> No
<i>ii.</i> Nature of, or basis for, designation (e.g., established highway overleetc.):	-	scenic byway,
iii. Distance between project and resource: m	iles.	
<ul> <li>i. Is the project site located within a designated river corridor under the Program 6 NYCRR 666?</li> <li>If Yes: <ul> <li>i. Identify the name of the river and its designation:</li> </ul> </li> </ul>		☐ Yes  No
ii. Is the activity consistent with development restrictions contained in	6NYCRR Part 666?	□Yes□No
F. Additional Information Attach any additional information which may be needed to clarify you If you have identified any adverse impacts which could be associated measures which you propose to avoid or minimize them.		npacts plus any
G. Verification I certify that the information provided is true to the best of my knowled Applicant/Sponsor Name 3 Locust Avenue LLC	dge.  Date_February 8, 2024	
Signature Brian Sinsabaugh By: Brian T Sinsabaugh, Esq., Zarin & Steinmetz LLP	Title Attorney for Applicant	

### Full Environmental Assessment Form Part 1 - Project and Setting

#### **Instructions for Completing Part 1**

Part 1 is to be completed by the applicant or project sponsor. Responses become part of the application for approval or funding, are subject to public review, and may be subject to further verification.

Complete Part 1 based on information currently available. If additional research or investigation would be needed to fully respond to any item, please answer as thoroughly as possible based on current information; indicate whether missing information does not exist, or is not reasonably available to the sponsor; and, when possible, generally describe work or studies which would be necessary to update or fully develop that information.

Applicants/sponsors must complete all items in Sections A & B. In Sections C, D & E, most items contain an initial question that must be answered either "Yes" or "No". If the answer to the initial question is "Yes", complete the sub-questions that follow. If the answer to the initial question is "No", proceed to the next question. Section F allows the project sponsor to identify and attach any additional information. Section G requires the name and signature of the applicant or project sponsor to verify that the information contained in Part 1 is accurate and complete.

### A. Project and Applicant/Sponsor Information.

Name of Action or Project:

ork 10567 (Section 34.5 Block 2 Lot	t 6)	
nt and an application to the Plannii	ng Board for site plan and special	
Self-Storage Facility use in the Tow onnection with the proposed redev y on the portion of the Site located es, as well as improvements to the	elopment of the Site for the in the CC District. The Project also	
Telephone: (914) 450-	-4536	
	E-Mail: barporcorp@gmail.com	
State: NY	Zip Code: 10524	
Telephone: (914) 682-	-7800	
	E-Mail: bsinsabaugh@zarin-steinmetz.com	
,		
State:	Zip Code:	
NY	10601	
Telephone: (914) 450	Telephone: (914) 450-4536	
E-Mail: barporcorp@g	E-Mail: barporcorp@gmail.com	
1		
State: NY	Zip Code:	
	Telephone: (914) 682-  E-Mail: bsinsabaugh@  State: NY  Telephone: (914) 450	

### **B.** Government Approvals

B. Government Approvals, Funding, or Sponassistance.)	nsorship. ("Funding" includes grants, loans, ta	ax relief, and any othe	r forms of financial
Government Entity	If Yes: Identify Agency and Approval(s) Required	Application Date (Actual or projected)	
a. City Counsel, Town Board,   ✓ Yes No or Village Board of Trustees	Town Bd - Petition for Zoning Text Amendment	2/8/2024	
b. City, Town or Village ✓Yes□No Planning Board or Commission	Planning Bd - Site Plan Approval	3/27/2024	
c. City, Town or ☐Yes☑No Village Zoning Board of Appeals			
d. Other local agencies ✓Yes□No	Town Water Div - Water Service, RPZ	tbd	
e. County agencies   ☑Yes □No	Westchester County Health Dept - Septic	tbd	
f. Regional agencies ☐Yes☑No			
g. State agencies □Yes☑No			
h. Federal agencies ☐Yes <b>☑</b> No			
<ul><li>i. Coastal Resources.</li><li>i. Is the project site within a Coastal Area, or</li></ul>	or the waterfront area of a Designated Inland W	aterway?	□Yes <b>☑</b> No
<ul> <li>ii. Is the project site located in a community with an approved Local Waterfront Revitalization Program?</li> <li>iii. Is the project site within a Coastal Erosion Hazard Area?</li> </ul>			
C. Planning and Zoning			
C.1. Planning and zoning actions.			
<ul> <li>Will administrative or legislative adoption, or a only approval(s) which must be granted to enable.</li> <li>If Yes, complete sections C, F and G.</li> <li>If No, proceed to question C.2 and continuous.</li> </ul>			∐Yes <b>Z</b> No
C.2. Adopted land use plans.			
a. Do any municipally- adopted (city, town, vil where the proposed action would be located?		) include the site	<b>Z</b> Yes□No
If Yes, does the comprehensive plan include spewould be located?		proposed action	□Yes <b>∠</b> No
b. Is the site of the proposed action within any l Brownfield Opportunity Area (BOA); design or other?) If Yes, identify the plan(s):	ocal or regional special planning district (for e ated State or Federal heritage area; watershed		∐Yes <b>Z</b> INo
c. Is the proposed action located wholly or part or an adopted municipal farmland protection If Yes, identify the plan(s):		ipal open space plan,	∐Yes <b>∏</b> No

C.3. Zoning	
a. Is the site of the proposed action located in a municipality with an adopted zoning law or ordinance.  If Yes, what is the zoning classification(s) including any applicable overlay district?  Community Commercial (CC) District (56,890 square feet)  Single-Family Residential (R-20) District (53,151 square feet)	☑ Yes □ No
b. Is the use permitted or allowed by a special or conditional use permit?	□Yes <b>☑</b> No
c. Is a zoning change requested as part of the proposed action?  If Yes,  i. What is the proposed new zoning for the site?	□ Yes <b>☑</b> No
C.4. Existing community services.	
a. In what school district is the project site located? Lakeland (555401-School Dist 4)	
b. What police or other public protection forces serve the project site?  Cortlandt Manor PD	
c. Which fire protection and emergency medical services serve the project site?  Lake Mohegan Fire District	
d. What parks serve the project site?  Old Toddville School LL Field	
D. Project Details	
D.1. Proposed and Potential Development	
a. What is the general nature of the proposed action (e.g., residential, industrial, commercial, recreational; if mixed, i components)? Mixed-use - Commercial and Recreational	nclude all
b. a. Total acreage of the site of the proposed action?  2.527 acres  b. Total acreage to be physically disturbed?  1.138 acres  c. Total acreage (project site and any contiguous properties) owned or controlled by the applicant or project sponsor?  2.527 acres	
c. Is the proposed action an expansion of an existing project or use?  i. If Yes, what is the approximate percentage of the proposed expansion and identify the units (e.g., acres, miles, h square feet)? % Units:	☐ Yes  No ousing units,
square feet)? % Units:  d. Is the proposed action a subdivision, or does it include a subdivision?  If Yes,  i. Purpose or type of subdivision? (e.g., residential, industrial, commercial; if mixed, specify types)	□Yes <b>Z</b> No
<ul><li>ii. Is a cluster/conservation layout proposed?</li><li>iii. Number of lots proposed?</li></ul>	□Yes□No
e. Will the proposed action be constructed in multiple phases?  i. If No, anticipated period of construction:  Total number of phases anticipated  Anticipated commencement date of phase 1 (including demolition)  Anticipated completion date of final phase  Generally describe connections or relationships among phases, including any contingencies where progress determine timing or duration of future phases:	

f. Does the project inc					□Yes <b>Z</b> No
If Yes, show numbers			Thurs Esseller	Maltinla Famila (fam. a	
	<u>e Family</u>	Two Family	Three Family	Multiple Family (four or more)	
Initial Phase					
At completion of all phases					
or an phases					
g. Does the proposed	action include n	ew non-residentia	l construction (inclu	iding expansions)?	<b>Z</b> Yes□No
If Yes,					
i. Total number of st	tructures	1	40 haight	100 width, and 150 langth	
iii Approximate exte	et) of largest pro	pace to be heated	46_neigni, or cooled:	100 width; and 150 length 75,000 square feet	
				l result in the impoundment of any	☐Yes <b>Z</b> No
				agoon or other storage?	I i es MINO
If Yes,	ation of a water	suppry, reservoir,	pond, iake, waste it	agoon or other storage.	
i. Purpose of the imp	oundment:			Ground water Surface water strea	
ii. If a water impound	lment, the princi	pal source of the	water:	☐ Ground water ☐ Surface water strea	ms Other specify:
iii. If other than water	identify the tyr	ne of impounded/a	contained liquids and	d their source	
iii. II other than water	, identify the typ	oc of impounded/c	contained fiquids and	d then source.	
iv. Approximate size	of the proposed	impoundment.	Volume:	million gallons; surface area: _ height; length	acres
v. Dimensions of the	proposed dam of	or impounding str	ucture:	_ height; length	
vi. Construction meth	nod/materials fo	r the proposed da	m or impounding str	ructure (e.g., earth fill, rock, wood, con	crete):
<del></del>					
D.2. Project Operati	ions				
		ny excavation mi	ning or dredging d	uring construction, operations, or both	Yes <b>7</b> No
				or foundations where all excavated	1 65 110
materials will remain		, ,			
If Yes:					
<i>i</i> .What is the purpos	se of the excavat	ion or dredging?		o be removed from the site?	
ii. How much materia	l (including rock	k, earth, sediments	s, etc.) is proposed to	o be removed from the site?	
<ul><li>Volume (spe</li><li>Over what do</li></ul>	ration of time?	ic yards).			
<i>iii</i> . Describe nature an	d characteristics	of materials to be	e excavated or dreds	ged, and plans to use, manage or dispos	se of them.
* *************************************			. 1		
iv. Will there be onsi If yes, describe.	_	1			☐Yes☐No
11 yes, deserroe					
v. What is the total a	rea to be dredge	d or excavated?		acres	
			time?	acres	
vii. What would be the	e maximum dep	th of excavation of	or dredging?	feet	
viii. Will the excavation					☐Yes ☐No
h Would the proposed	d action cause or	r result in alteration	on of increase or de-	crease in size of, or encroachment	☐ Yes <b>/</b> No
			ch or adjacent area?		T 1 22 M 140
If Yes:			•		
				vater index number, wetland map numl	per or geographic
description):					

ii. Describe how the proposed action would affect that waterbody or wetland, e.g. excavation, fill, placeme alteration of channels, banks and shorelines. Indicate extent of activities, alterations and additions in squ	
iii. Will the proposed action cause or result in disturbance to bottom sediments?  If Yes, describe:	□Yes□No
iv. Will the proposed action cause or result in the destruction or removal of aquatic vegetation?  If Yes:	□Yes□No
<ul> <li>acres of aquatic vegetation proposed to be removed:</li> </ul>	
expected acreage of aquatic vegetation remaining after project completion:	
• purpose of proposed removal (e.g. beach clearing, invasive species control, boat access):	
proposed method of plant removal:	
if chemical/herbicide treatment will be used, specify product(s):	
v. Describe any proposed reclamation/mitigation following disturbance:	
c. Will the proposed action use, or create a new demand for water?  If Yes:	<b>✓</b> Yes <b>□</b> No
i. Total anticipated water usage/demand per day:	
<ul><li>ii. Will the proposed action obtain water from an existing public water supply?</li><li>If Yes:</li></ul>	<b>∠</b> Yes <b>□</b> No
Name of district or service area: Town of Cortlandt	
<ul> <li>Does the existing public water supply have capacity to serve the proposal?</li> </ul>	<b>✓</b> Yes No
• Is the project site in the existing district?	<b>✓</b> Yes No
• Is expansion of the district needed?	☐ Yes ✓ No
<ul> <li>Do existing lines serve the project site?</li> </ul>	<b>✓</b> Yes No
<i>iii.</i> Will line extension within an existing district be necessary to supply the project? If Yes:	□Yes <b>☑</b> No
Describe extensions or capacity expansions proposed to serve this project:	
Source(s) of supply for the district:	
<i>iv.</i> Is a new water supply district or service area proposed to be formed to serve the project site? If, Yes:	☐ Yes <b>Z</b> No
Applicant/sponsor for new district:	
Date application submitted or anticipated:	
Proposed source(s) of supply for new district:	
v. If a public water supply will not be used, describe plans to provide water supply for the project:	
vi. If water supply will be from wells (public or private), what is the maximum pumping capacity:	gallons/minute.
d. Will the proposed action generate liquid wastes?	<b>✓</b> Yes <b>□</b> No
If Yes:  i. Total anticipated liquid waste generation per day:482 gallons/day	
ii. Nature of liquid wastes to be generated (e.g., sanitary wastewater, industrial; if combination, describe all	l components and
approximate volumes or proportions of each):	e components una
Sanitary sewer waste from small employee restroom, to be used during business operations only and not for public use	9.
iii. Will the proposed action use any existing public wastewater treatment facilities?  If Yes:	☐ Yes <b>☑</b> No
Name of wastewater treatment plant to be used:	
Name of district:	
<ul> <li>Does the existing wastewater treatment plant have capacity to serve the project?</li> </ul>	□Yes □No
• Is the project site in the existing district?	☐Yes ☐No
• Is expansion of the district needed?	☐ Yes ☐ No

<ul> <li>Do existing sewer lines serve the project site?</li> </ul>	□Yes□No
• Will a line extension within an existing district be necessary to serve the project?	□Yes□No
If Yes:	
<ul> <li>Describe extensions or capacity expansions proposed to serve this project:</li> </ul>	
Describe extensions of capacity expansions proposed to serve this project.	
iv. Will a new wastewater (sewage) treatment district be formed to serve the project site?	☐Yes <b>Z</b> No
If Yes:	
Direction 1 - 1 - 1 - 1 - 1 - 1 - 1 - 1 - 1 - 1	
Date application submitted or anticipated:     What is the receiving water for the wastewater discharge?	
v. If public facilities will not be used, describe plans to provide wastewater treatment for the project, including speci	fying proposed
receiving water (name and classification if surface discharge or describe subsurface disposal plans):	frying proposed
On-site septic system.	
vi. Describe any plans or designs to capture, recycle or reuse liquid waste:	
On-site septic system consisting of one (1) 10' diameter septic tank with a 6' liquid depth and 3,528 gallon capacity.	
On-site septic system consisting of one (1) 10 diameter septic tank with a 0 riquid depth and 3,320 gallon capacity.	
e. Will the proposed action disturb more than one acre and create stormwater runoff, either from new point	<b>Z</b> Yes □No
sources (i.e. ditches, pipes, swales, curbs, gutters or other concentrated flows of stormwater) or non-point	
source (i.e. sheet flow) during construction or post construction?	
If Yes:	
i. How much impervious surface will the project create in relation to total size of project parcel?	
$\underline{\hspace{1cm}}$ Square feet or $\underline{\hspace{1cm}}$ acres (impervious surface)	
Square feet or 2.526 acres (parcel size)	
ii. Describe types of new point sources. N/A. the proposed development will match existing flow characteristics during constru	uction and post
construction.	
iii. Where will the stormwater runoff be directed (i.e. on-site stormwater management facility/structures, adjacent pro-	roperties,
groundwater, on-site surface water or off-site surface waters)?	
On-site stormwater management structures, including drywells and precast concrete catch basinsmanholes.	
If to surface waters, identify receiving water bodies or wetlands:	
<u>N/A</u>	
Will	Пу <b>П</b> ы.
• Will stormwater runoff flow to adjacent properties?  iv. Does the proposed plan minimize impervious surfaces, use pervious materials or collect and re-use stormwater?	□Yes☑No ☑Yes□No
f. Does the proposed action include, or will it use on-site, one or more sources of air emissions, including fuel	□Yes <b>☑</b> No
combustion, waste incineration, or other processes or operations?	
If Yes, identify:	
i. Mobile sources during project operations (e.g., heavy equipment, fleet or delivery vehicles)	
:: C4-4:	
ii. Stationary sources during construction (e.g., power generation, structural heating, batch plant, crushers)	
iii. Stationary sources during operations (e.g., process emissions, large boilers, electric generation)	
iii. Stationary sources during operations (e.g., process emissions, large boliers, electric generation)	
Will ' ' ' DAC(1 ) ' NWC(4 A' D ' 4 ' E ' I' D '	
g. Will any air emission sources named in D.2.f (above), require a NY State Air Registration, Air Facility Permit,	□Yes <b>☑</b> No
or Federal Clean Air Act Title IV or Title V Permit?	
If Yes:	
i. Is the project site located in an Air quality non-attainment area? (Area routinely or periodically fails to meet	□Yes□No
ambient air quality standards for all or some parts of the year)	
ii. In addition to emissions as calculated in the application, the project will generate:	
•Tons/year (short tons) of Carbon Dioxide (CO <sub>2</sub> )	
•Tons/year (short tons) of Nitrous Oxide (N <sub>2</sub> O)	
•Tons/year (short tons) of Perfluorocarbons (PFCs)	
•Tons/year (short tons) of Sulfur Hexafluoride (SF <sub>6</sub> )	
Tons/year (short tons) of Carbon Dioxide equivalent of Hydroflourocarbons (HFCs)	
Tons/year (short tons) of Hazardous Air Pollutants (HAPs)	

h. Will the proposed action generate or emit methane (includend fills, composting facilities)?  If Yes:		∐Yes <b>Z</b> No
<ul><li>i. Estimate methane generation in tons/year (metric):</li><li>ii. Describe any methane capture, control or elimination medelectricity, flaring):</li></ul>	easures included in project design (e.g., combustion to g	enerate heat or
i. Will the proposed action result in the release of air pollutary quarry or landfill operations?  If Yes: Describe operations and nature of emissions (e.g., d.)	•	∐Yes <b>∏</b> No
<ul> <li>j. Will the proposed action result in a substantial increase in new demand for transportation facilities or services?</li> <li>If Yes: <ul> <li>i. When is the peak traffic expected (Check all that apply)</li> <li>\( \begin{aligned} Randomly between hours of to</li></ul></li></ul>	): ☐ Morning	Yes <b>.</b> No
<ul> <li>iii. Parking spaces: Existing</li></ul>	available within ½ mile of the proposed site?  ortation or accommodations for use of hybrid, electric	<b>∠</b> Yes □No
<ul> <li>k. Will the proposed action (for commercial or industrial pr for energy?</li> <li>If Yes: <ul> <li>i. Estimate annual electricity demand during operation of t</li> </ul> </li> <li>ii. Anticipated sources/suppliers of electricity for the project other):</li> </ul>	the proposed action:ct (e.g., on-site combustion, on-site renewable, via grid/l	
<ul> <li>iii. Will the proposed action require a new, or an upgrade, to</li> <li>1. Hours of operation. Answer all items which apply.</li> <li>i. During Construction:</li> <li>Monday - Friday:</li> <li>Saturday:</li> <li>Sunday:</li> <li>Holidays:</li> </ul>	ii. During Operations:  Monday - Friday: Saturday: Sunday: Holidays: tbd	∏Yes <b>∏</b> No

m. Will the proposed action produce noise that will exceed existing ambient noise levels during construction,	☐ Yes <b>Z</b> No
operation, or both? If yes:	
i. Provide details including sources, time of day and duration:	
ii. Will the proposed action remove existing natural barriers that could act as a noise barrier or screen?	□Yes□No
Describe:	
n. Will the proposed action have outdoor lighting?	✓ Yes □ No
If yes:	105_10
<i>i.</i> Describe source(s), location(s), height of fixture(s), direction/aim, and proximity to nearest occupied structures:  Building mounted luminares (6 total), mounted 18' from grade on the east, north and west facades. All lighting will be downward	facing and dark aky
compliant (see Lighting Plan - Dwg No. C-6)	
ii. Will proposed action remove existing natural barriers that could act as a light barrier or screen?	☐ Yes <b>Z</b> No
Describe:	
o. Does the proposed action have the potential to produce odors for more than one hour per day?	☐ Yes <b>Z</b> No
If Yes, describe possible sources, potential frequency and duration of odor emissions, and proximity to nearest	
occupied structures:	
p. Will the proposed action include any bulk storage of petroleum (combined capacity of over 1,100 gallons)	☐ Yes <b>Z</b> No
or chemical products 185 gallons in above ground storage or any amount in underground storage?	
<pre>i. Product(s) to be stored</pre>	
ii. Volume(s) per unit time (e.g., month, year)	
iii. Generally, describe the proposed storage facilities:	
q. Will the proposed action (commercial, industrial and recreational projects only) use pesticides (i.e., herbicides,	☐ Yes <b>☑</b> No
insecticides) during construction or operation?	
If Yes:  i. Describe proposed treatment(s):	
1. Describe proposed deadment(s).	
ii. Will the proposed action use Integrated Pest Management Practices?	☐ Yes ☐ No
r. Will the proposed action (commercial or industrial projects only) involve or require the management or disposal of solid waste (excluding hazardous materials)?	✓ Yes □No
If Yes:	
<ul> <li>i. Describe any solid waste(s) to be generated during construction or operation of the facility:</li> <li>Construction:</li></ul>	
• Operation: 0.5 tons per month (unit of time)	
ii. Describe any proposals for on-site minimization, recycling or reuse of materials to avoid disposal as solid waste:	
Construction: None	
Operation: None	
iii. Proposed disposal methods/facilities for solid waste generated on-site:	
Construction: Private carter, in accordance with regulations.	
On anotions Drivets and in accordance with an addition	
Operation: Private carter, in accordance with regulations	

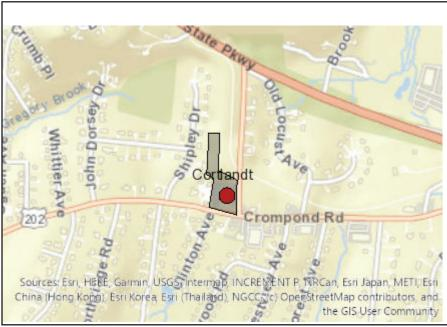
s. Does the proposed action include construction or mod	ification of a solid waste mana	gement facility?	Yes 🛮 No			
<ul><li>If Yes:</li><li>i. Type of management or handling of waste proposed</li></ul>	for the site (e.g. recycling or	transfer station composting	g landfill or			
other disposal activities):	from the site (e.g., recycling of	transfer station, composting	g, iaiidiiii, oi			
ii. Anticipated rate of disposal/processing:						
• Tons/month, if transfer or other non-		, or				
• Tons/hour, if combustion or thermal						
iii. If landfill, anticipated site life:						
t. Will the proposed action at the site involve the comme waste?	ercial generation, treatment, sto	orage, or disposal of hazard	ous ∐Yes <b>∠</b> No			
If Yes:						
<i>i.</i> Name(s) of all hazardous wastes or constituents to be	e generated, handled or manag	ed at facility:				
ii. Generally describe processes or activities involving	hazardous wastes or constituer	ats:				
C 'C						
<ul><li>iii. Specify amount to be handled or generatedt</li><li>iv. Describe any proposals for on-site minimization, rec</li></ul>	ons/month cycling or reuse of hazardous c	constituents:				
v. Will any hazardous wastes be disposed at an existing If Yes: provide name and location of facility:			□Yes□No			
If No: describe proposed management of any hazardous	wastes which will not be sent	to a hazardous waste facilit	y:			
E. Site and Setting of Proposed Action						
E.1. Land uses on and surrounding the project site						
a. Existing land uses.						
i. Check all uses that occur on, adjoining and near the						
☐ Urban ☐ Industrial ☑ Commercial ☑ Residence ☐ Agriculture ☐ Aquatic ☐ Othe		(non-farm)				
ii. If mix of uses, generally describe:	(specify).					
Retail, Gasoline Service Station, Single and Multi-family Reside	ential.					
b. Land uses and covertypes on the project site.						
Land use or	Current	Acreage After	Change			
Covertype	Acreage	Project Completion	(Acres +/-)			
• Roads, buildings, and other paved or impervious surfaces	0.774	0.814	+0.04			
• Forested						
Meadows, grasslands or brushlands (non-						
agricultural, including abandoned agricultural)						
Agricultural						
(includes active orchards, field, greenhouse etc.)						
• Surface water features (lakes, ponds, streams, rivers, etc.)						
Wetlands (freshwater or tidal)						
Non-vegetated (bare rock, earth or fill)						
<u> </u>						
Other  Describe: Landacasing/Dandacas						
Describe: Landscaping/Pervious	1.753	1.713	-0.04			

c. Is the project site presently used by members of the community for public recreation?  i. If Yes: explain: Old Toddville School Little League Baseball Field	<b>✓</b> Yes No
<ul> <li>d. Are there any facilities serving children, the elderly, people with disabilities (e.g., schools, hospitals, licensed day care centers, or group homes) within 1500 feet of the project site?</li> <li>If Yes,</li> <li>i. Identify Facilities:</li> <li>A PLAYce 2 Learn (Pre-School) - 4 Northridge Rd (975' from Site)</li> </ul>	<b>Z</b> Yes□No
e. Does the project site contain an existing dam?  If Yes:  i. Dimensions of the dam and impoundment:	□Yes <b>☑</b> No
• Dam height: feet	
• Dam length: feet	
• Surface area: acres	
Volume impounded: gallons OR acre-feet	
ii. Dam's existing hazard classification:	
iii. Provide date and summarize results of last inspection:	
f. Has the project site ever been used as a municipal, commercial or industrial solid waste management facility, or does the project site adjoin property which is now, or was at one time, used as a solid waste management facil If Yes:	☐Yes <b>Z</b> No ity?
i. Has the facility been formally closed?	☐Yes☐ No
If yes, cite sources/documentation:	
ii. Describe the location of the project site relative to the boundaries of the solid waste management facility:	
u. Describe the location of the project site relative to the boundaries of the solid waste management lacinty.	
iii. Describe any development constraints due to the prior solid waste activities:	
g. Have hazardous wastes been generated, treated and/or disposed of at the site, or does the project site adjoin property which is now or was at one time used to commercially treat, store and/or dispose of hazardous waste? If Yes:	☐ Yes  No
i. Describe waste(s) handled and waste management activities, including approximate time when activities occurred	ed:
h. Potential contamination history. Has there been a reported spill at the proposed project site, or have any remedial actions been conducted at or adjacent to the proposed site?  If Yes:	<b>✓</b> Yes No
<ul><li>i. Is any portion of the site listed on the NYSDEC Spills Incidents database or Environmental Site Remediation database? Check all that apply:</li></ul>	<b>✓</b> Yes No
<ul> <li>✓ Yes – Spills Incidents database</li> <li>✓ Yes – Environmental Site Remediation database</li> <li>Provide DEC ID number(s): 9803815, 9803819 (both Provide DEC ID number(s):</li></ul>	closed 6/25/1998)
☐ Neither database	
ii. If site has been subject of RCRA corrective activities, describe control measures:	
iii. Is the project within 2000 feet of any site in the NYSDEC Environmental Site Remediation database? If yes, provide DEC ID number(s):	□Yes <b>☑</b> No
iv. If yes to (i), (ii) or (iii) above, describe current status of site(s):	
	<del></del>

v. Is the project site subject to an institutional control li		□Yes☑No
If yes, DEC site ID number:	<del></del>	
	deed restriction or easement):	
Describe any use limitations:     Describe any engineering controls:		
Will the project affect the institutional or enging	neering controls in place?	□Yes□No
• Explain:		
E.2. Natural Resources On or Near Project Site		
a. What is the average depth to bedrock on the project si	te? > 6.5 feet	
b. Are there bedrock outcroppings on the project site?		☐ Yes <b>Z</b> No
If Yes, what proportion of the site is comprised of bedro	ock outcroppings?%	
c. Predominant soil type(s) present on project site:	UpB 90 %	
*1 \ \ / 1	UpC 7 %	
	UwB 3 %	
d. What is the average depth to the water table on the pro-	oject site? Average: <u>&gt; 6.5</u> feet	
e. Drainage status of project site soils: Well Drained:	97 % of site	
✓ Moderately W	ell Drained: 3% of site	
☐ Poorly Drained	d% of site	
f. Approximate proportion of proposed action site with s	slopes: 2 0-10%:	
	% of site	
	☐ 15% or greater:% of site	
g. Are there any unique geologic features on the project If Yes, describe:		☐ Yes  No
h. Surface water features.		
i. Does any portion of the project site contain wetlands	or other waterbodies (including streams, rivers,	□Yes <b>✓</b> No
ponds or lakes)?	Freshwater/forested shrub wetland on west side of Shipley	
<i>ii.</i> Do any wetlands or other waterbodies adjoin the proj If Yes to either <i>i</i> or <i>ii</i> , continue. If No, skip to E.2.i.	Freshwater/forested shrub wetland on west side of Shipley prive and east of McGregory Brook (Classification Code PF01E). Approx. 310 feet northwest of the Project tax lot.	<b>Z</b> Yes□No
, 1	, 11	<b>Z</b> Yes □No
<i>iii.</i> Are any of the wetlands or waterbodies within or adjustate or local agency?	joining the project site regulated by any rederar,	V I es INO
iv. For each identified regulated wetland and waterbody	on the project site, provide the following information:	
Streams: Name	Classification	
Lakes or Ponds: Name	Classification	
<ul> <li>Wetlands: Name</li> </ul>	Approximate Size	
• Wetland No. (if regulated by DEC)	recent compilation of NVC victor quality immained	
waterbodies?	recent compilation of NYS water quanty-impaired	☐Yes <b>Z</b> No
	r listing as impaired:	
	S 1	
i. Is the project site in a designated Floodway?		□Yes <b>Z</b> No
j. Is the project site in the 100-year Floodplain?		∐Yes <b>Z</b> No
k. Is the project site in the 500-year Floodplain?		□Yes <b>Z</b> No
l. Is the project site located over, or immediately adjoining If Yes:	ng, a primary, principal or sole source aquifer?	□Yes <b>Z</b> No
i. Name of aquifer:		
1		

m. Identify the predominant wildlife species that occupy or use the project site:	
Chipmunks	
Squirrel	
n. Does the project site contain a designated significant natural community?  If Yes:	□Yes <b>Z</b> No
i. Describe the habitat/community (composition, function, and basis for designation):	
ii. Source(s) of description or evaluation:  iii. Extent of community/habitat:	
• Currently: acres	
Following completion of project as proposed:     acres	
• Gain or loss (indicate + or -):	
<ul> <li>o. Does project site contain any species of plant or animal that is listed by the federal government or NYS as endangered or threatened, or does it contain any areas identified as habitat for an endangered or threatened specific species.</li> <li>i. Species and listing (endangered or threatened):</li> </ul>	☐ Yes <b> </b> No cies?
<ul> <li>p. Does the project site contain any species of plant or animal that is listed by NYS as rare, or as a species of special concern?</li> <li>If Yes: <ul> <li>i. Species and listing:</li> </ul> </li> </ul>	□Yes☑No
q. Is the project site or adjoining area currently used for hunting, trapping, fishing or shell fishing?  If yes, give a brief description of how the proposed action may affect that use:	Yes <b>∏</b> No
E.3. Designated Public Resources On or Near Project Site	
a. Is the project site, or any portion of it, located in a designated agricultural district certified pursuant to Agriculture and Markets Law, Article 25-AA, Section 303 and 304?  If Yes, provide county plus district name/number:	∐Yes <b>∏</b> No
b. Are agricultural lands consisting of highly productive soils present?  i. If Yes: acreage(s) on project site?  ii. Source(s) of soil rating(s):	∐Yes ☑No
c. Does the project site contain all or part of, or is it substantially contiguous to, a registered National Natural Landmark?  If Yes:  i. Nature of the natural landmark:   Biological Community   Geological Feature  ii. Provide brief description of landmark, including values behind designation and approximate size/extent:	
d. Is the project site located in or does it adjoin a state listed Critical Environmental Area?  If Yes:  i. CEA name:  ii. Basis for designation:	□Yes <b>☑</b> No
iii. Designating agency and date:	

c. Does the project site contain, or is it substantially contiguous to, a build which is listed on the National or State Register of Historic Places, or to Office of Parks, Recreation and Historic Preservation to be eligible for If Yes:  i. Nature of historic/archaeological resource: Archaeological Site ii. Name:  iii. Brief description of attributes on which listing is based:	hat has been determined by the Commissio	☐ Yes  No oner of the NYS ces?
ui. Brief description of authorities on which fishing is based.		
f. Is the project site, or any portion of it, located in or adjacent to an area archaeological sites on the NY State Historic Preservation Office (SHP	designated as sensitive for  O) archaeological site inventory?	<b>Z</b> Yes □No
g. Have additional archaeological or historic site(s) or resources been identifyes:  i. Describe possible resource(s):  ii. Basis for identification:		□Yes <b>Z</b> No
h. Is the project site within fives miles of any officially designated and pu scenic or aesthetic resource?  If Yes:	ablicly accessible federal, state, or local	∐Yes <b>Z</b> No
<ul> <li>i. Identify resource:</li> <li>ii. Nature of, or basis for, designation (e.g., established highway overloo etc.):</li> <li>iii. Distance between project and resource:</li> </ul>		scenic byway,
<ul> <li>i. Is the project site located within a designated river corridor under the Program 6 NYCRR 666?</li> <li>If Yes:</li> </ul>		☐ Yes <b>☑</b> No
<ul><li>i. Identify the name of the river and its designation:</li><li>ii. Is the activity consistent with development restrictions contained in 6</li></ul>	NYCRR Part 666?	□Yes □No
F. Additional Information Attach any additional information which may be needed to clarify your If you have identified any adverse impacts which could be associated w measures which you propose to avoid or minimize them.		pacts plus any
G. Verification I certify that the information provided is true to the best of my knowled		
Applicant/Sponsor Name 3 Locust Avenue, LLC  Signature  By: Brian T. Sinsabaugh, Esq./Zarin & Steinmetz LLP	Date March 26, 2024  Title Attorney for Applicant and Owner	



**Disclaimer:** The EAF Mapper is a screening tool intended to assist project sponsors and reviewing agencies in preparing an environmental assessment form (EAF). Not all questions asked in the EAF are answered by the EAF Mapper. Additional information on any EAF question can be obtained by consulting the EAF Workbooks. Although the EAF Mapper provides the most up-to-date digital data available to DEC, you may also need to contact local or other data sources in order to obtain data not provided by the Mapper. Digital data is not a substitute for agency determinations.



B.i.i [Coastal or Waterfront Area]	No
B.i.ii [Local Waterfront Revitalization Area]	No
C.2.b. [Special Planning District]	Digital mapping data are not available or are incomplete. Refer to EAF Workbook.
E.1.h [DEC Spills or Remediation Site - Potential Contamination History]	Digital mapping data are not available or are incomplete. Refer to EAF Workbook.
E.1.h.i [DEC Spills or Remediation Site - Listed]	Digital mapping data are not available or are incomplete. Refer to EAF Workbook.
E.1.h.i [DEC Spills or Remediation Site - Environmental Site Remediation Database]	Digital mapping data are not available or are incomplete. Refer to EAF Workbook.
E.1.h.iii [Within 2,000' of DEC Remediation Site]	No
E.2.g [Unique Geologic Features]	No
E.2.h.i [Surface Water Features]	No
E.2.h.ii [Surface Water Features]	Yes
E.2.h.iii [Surface Water Features]	Yes - Digital mapping information on local and federal wetlands and waterbodies is known to be incomplete. Refer to EAF Workbook.
E.2.h.v [Impaired Water Bodies]	No
E.2.i. [Floodway]	No
E.2.j. [100 Year Floodplain]	No
E.2.k. [500 Year Floodplain]	No
E.2.I. [Aquifers]	No
E.2.n. [Natural Communities]	No
E.2.o. [Endangered or Threatened Species]	No
E.2.p. [Rare Plants or Animals]	No

E.3.a. [Agricultural District]	No
E.3.c. [National Natural Landmark]	No
E.3.d [Critical Environmental Area]	No
E.3.e. [National or State Register of Historic Places or State Eligible Sites]	Digital mapping data are not available or are incomplete. Refer to EAF Workbook.
E.3.f. [Archeological Sites]	Yes
E.3.i. [Designated River Corridor]	No



# Spill Incidents Database Search Details

# **Spill Record**

### **Administrative Information**

**DEC Region:** 3

Spill Number: 9803815 Spill Date/Time

**Spill Date:** 06/25/1998 **Spill Time:** 08:50:00 AM

Location

Spill Name: TODDVILLE TRAINING FACILITY

Address: LOCUST AVE

City: CORTLANDT County: Westchester

Spill Description

Material Spilled Amount Spilled Resource Affected unknown petroleum 1 Gal. Surface Water, Sewer

Cause: Unknown

Source: Institutional, Educational, Gov., Other

Waterbody:

## **Record Close**

Date Spill Closed: 06/25/1998

"Date Spill Closed" means the date the spill case was closed by the case manager in the Department of Environmental Conservation (the Department). The spill case was closed because either; a) the records and data submitted indicate that the necessary cleanup and removal actions have been completed and no further remedial activities are necessary, or b) the case was closed for administrative reasons (e.g., multiple reports of a single spill consolidated into a single spill number). The Department however reserves the right to require additional remedial work in relation to the spill, if in the future it determines that further action is necessary.

If you have questions about this reported incident, please contact the Regional Office where the incident occurred.

Return To Results

Refine This Search



# Spill Incidents Database Search Details

# **Spill Record**

### **Administrative Information**

**DEC Region:** 3

Spill Number: 9803819
Spill Date/Time

Location

Spill Name: TODDVILLE TRAINING FACILI

Address: LOCUST AVE

City: CORTLANDT County: Westchester

**Spill Description** 

Material Spilled Amount Spilled Resource Affected unknown petroleum 1 Gal. Surface Water, Sewer

Cause: Unknown

Source: Commercial/Industrial

Waterbody:

## **Record Close**

Date Spill Closed: 06/25/1998

"Date Spill Closed" means the date the spill case was closed by the case manager in the Department of Environmental Conservation (the Department). The spill case was closed because either; a) the records and data submitted indicate that the necessary cleanup and removal actions have been completed and no further remedial activities are necessary, or b) the case was closed for administrative reasons (e.g., multiple reports of a single spill consolidated into a single spill number). The Department however reserves the right to require additional remedial work in relation to the spill, if in the future it determines that further action is necessary.

If you have questions about this reported incident, please contact the Regional Office where the incident occurred.

Return To Results

Refine This Search

### NEW YORK STATE DEPARTMENT OF ENVIRONMENTAL CONSERVATION

### Division of Fish and Wildlife, New York Heritage Program

625 Broadway, Fifth Floor, Albany, NY 12233-4757 Phone: (518) 402-8935 | Fax: (518) 402-8925

www.dec.ny.gov

#### 03/26/2024

The attached report from the Environmental Resource Mapper includes information from the New York Natural Heritage Program database with respect to the location indicated on the map below. This letter, together with the attached report from the Environmental Resource Mapper, is equivalent to, and carries the same validity, as a letter from the New York Natural Heritage Program, including for projects where a Natural Heritage letter is required.

If your location of interest does <u>not</u> fall within an area covered by the Rare Plants and Rare Animals layer or in the Significant Natural Communities layer, then New York Natural Heritage has no records to report in the vicinity of your project site. Submitting a project screening request to NY Natural Heritage is <u>not</u> necessary.

If the attached report lists that your location of interest is in the vicinity of <u>state-listed animals</u>, including state-listed bats, please consult the <u>EAF Mapper</u> to obtain a list of the species involved. (You do not have to be filling out an Environmental Assessment Form in order to use the EAF Mapper). Then consult the appropriate <u>NYSDEC Regional</u> <u>Office</u> for information on any project requirements or permit conditions.

If the attached report lists unlisted animals, rare plants, or significant natural communities, and if you would like more information on these, please submit a project screening request to <a href="New York Natural Heritage">New York Natural Heritage</a>. For more information, please see the DEC webpage <a href="Request Natural Heritage Information for Project Screening">Request Natural Heritage Information for Project Screening</a>.

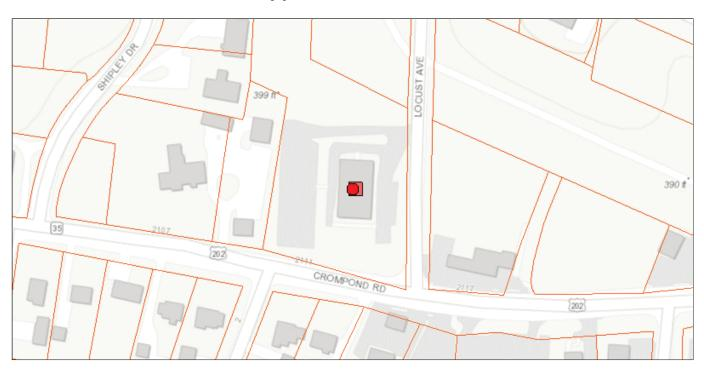
The absence of data does not necessarily mean that rare or state-listed species, significant natural communities, or other significant habitats do not exist on or adjacent to the proposed site. Rather, NYNHP files currently do not contain information that indicates their presence. For most sites, comprehensive field surveys have not been conducted. NYNHP cannot provide a definitive statement on the presence or absence of all rare or state-listed species or significant natural communities. Depending on the nature of the project and the conditions at the project site, further information from on-site surveys or other resources may be required to fully assess impacts on biological resources from a proposed project.

This response applies only to known occurrences of rare or state-listed animals and plants, significant natural communities, and other significant habitats maintained in the NYNHP database.

#### **New York Natural Heritage Program**

https://www.nynhp.org/.

## **Environmental Resource Mapper**



The coordinates of the point you clicked on are:

**UTM 18 Easting:** 593686.4814988329 **Northing:** 4571873.7891076775

Longitude/Latitude Longitude: -73.88107431052782 Latitude: 41.29288580370749

#### The approximate address of the point you clicked on is:

3 Locust Ave, Cortlandt Manor, New York, 10567

County: Westchester Town: Cortlandt USGS Quad: PEEKSKILL

If your project or action is within or near an area with a rare animal, a permit may be required if the species is listed as endangered or threatened and the department determines the action may be harmful to the species or its habitat.

If your project or action is within or near an area with rare plants and/or significant natural communities, the environmental impacts may need to be addressed.

The presence of a unique geological feature or landform near a project, unto itself, does not trigger a requirement for a NYS DEC permit. Readers are advised, however, that there is the chance that a unique feature may also show in another data layer (ie. a wetland) and thus be subject to permit jurisdiction.

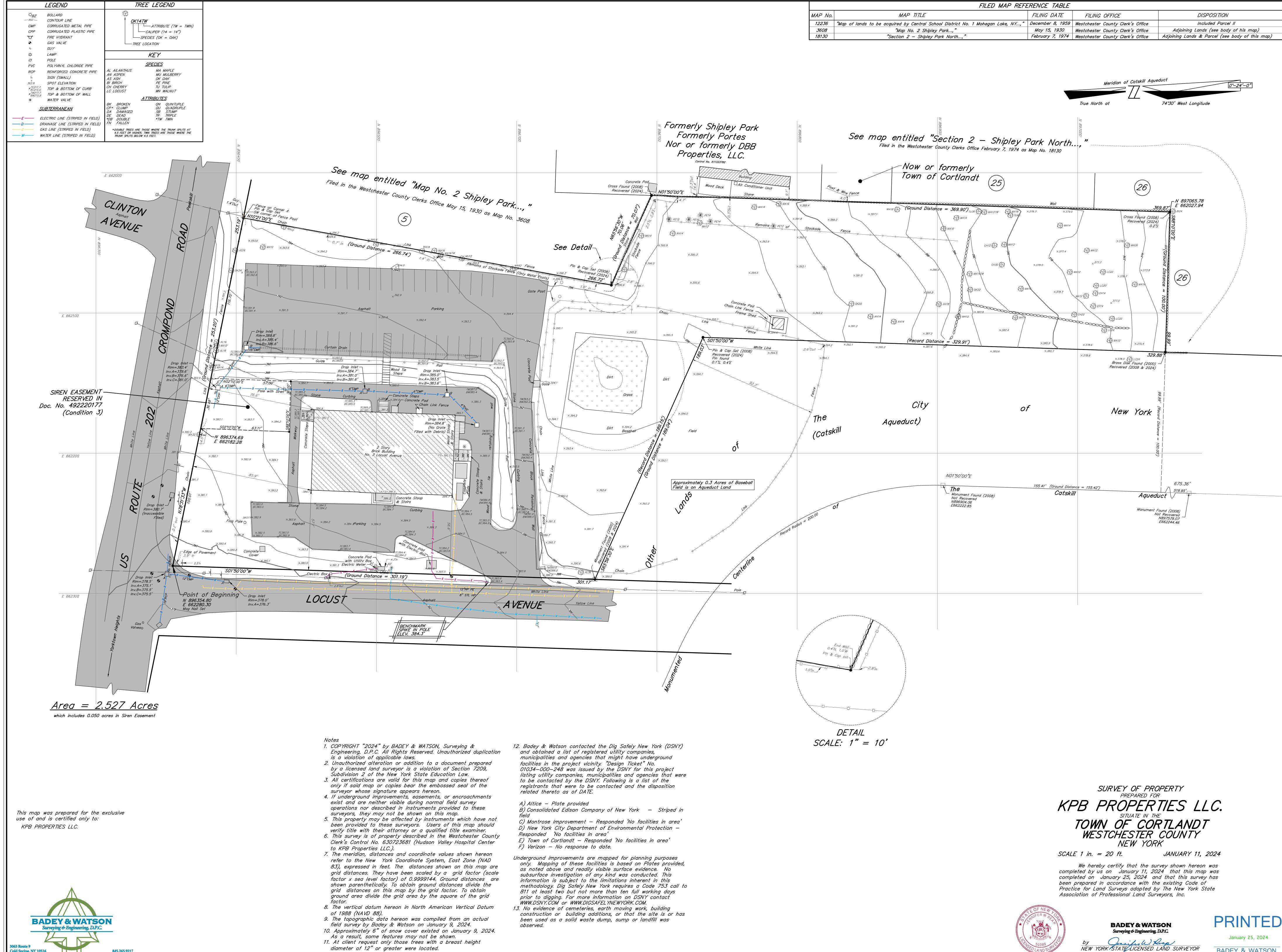
Please refer to the "Need a Permit?" tab for permit information or other authorizations regarding these natural resources.

**Disclaimer:** If you are considering a project or action in, or near, a wetland or a stream, a NYS DEC permit may be required. The Environmental Resources Mapper does not show all natural resources which are regulated by NYS DEC, and for which permits from NYS DEC are required. For example, Regulated Tidal Wetlands, and Wild, Scenic, and Recreational Rivers, are currently not included on the maps.

Print Preview

diameter of 12" or greater were located.

877. 3.141593 (Toli Free)



BADEY & WATSON

Surveying & Engineering, D.P.C.

LICENSE No. 50389



Table No. 1
Hourly Trip Generation Rates (HTGR) and
Anticipated Site Generated Traffic Volumes

Cortlandt Self Storage		Entry				Exit			
3 Locust Avenue		Passenger		Total Entry		Passenger		Total Exit	Total
Town of Cortlandt, New York	HTGR <sup>1</sup>	Cars	Trucks	Volume	HTGR <sup>1</sup>	Cars	Trucks	Volume	Volume
Self Storage (56,000 sq. ft. Net Leaseable Area)									
Peak AM Hour	0.07	5	0	5	0.07	4	1	5	10
Peak PM Hour	0.08	6	0	6	0.07	4	1	5	11
Weekday Daily Trips	0.61	44	2	46	0.61	45	1	46	92
Saturday Peak Hour	0.07	4	1	5	0.08	5	1	6	11
Saturday Daily Trips	0.44	31	2	33	0.44	31	2	33	66

#### NOTES:

<sup>1)</sup> THE HOURLY TRIP GENERATION RATES (HTGR) ARE BASED ON DATA PUBLISHED BY THE INSTITUTE OF TRANSPORTATION ENGINEERS (ITE) AS CONTAINED IN THE TRIP GENERATION HANDBOOK, 11TH EDITION, 2021. ITE LAND USE CODE - 151 - MINI-WAREHOUSE NET LEASEABLE AREA RATES.